

Planning Director Staff Report – Hearing on April 15, 2021

County of Ventura · Resource Management Agency · Planning Division 800 S. Victoria Avenue, Ventura, CA 93009-1740 • (805) 654-2478 • vcrma.org/divisions/planning

VERIZON WIRELESS ST. THOMAS CONDITIONAL USE PERMIT (CUP) CASE NO. PL20-0123

A. PROJECT INFORMATION

- Request: The applicant requests approval of a Conditional Use Permit (CUP) for a 10-year time extension for the continued operation of an existing Wireless Communication Facility (WCF) known as Verizon Wireless Site St. Thomas (PL20-0123).
- 2. Applicant: Verizon Wireless, 15505 Sand Canyon Avenue, Building "D",1st Floor, Irvine, CA 92618
- **3. Property Owner:** Thomas Aquinas College, 10000 Ojai Road, Santa Paula, CA 93060
- **4. Applicant's Representative:** Core Development Services, c/o Eduardo Galdamez, 1511-D Orangethorpe Avenue, Fullerton, CA 92831
- **5. Decision-Making Authority:** Pursuant to the Ventura County Non-Coastal Zoning Ordinance (NCZO) (Section 8105-4 and Section 8111-1.2 et seq.), the Planning Director is the decision-maker for the requested CUP.
- 6. Project Site Size, Location, and Parcel Number: The 31.46-acre project site is located at 10000 Ojai Road in the unincorporated area of Ventura County. The Tax Assessor parcel number for the parcel that constitutes the project site is 040-0-210-030.
- 7. Project Site Land Use and Zoning Designations:
 - a. <u>Countywide General Plan Land Use Map Designation</u>: ECU-Rural
 - b. <u>Zoning Designation</u>: RA-160 ac/HCWC (Rural Agricultural, 160-acre minimum lot size/Habitat Connectivity Wildlife Corridor)

8. Adjacent Zoning and Land Uses/Development:

Location in Relation to the Project Site	Zoning	Land Uses/Development
North	OS-160 ac/HCWC (Open Space, 160-acre minimum lot size/Habitat	

Location in Relation to the Project Site	Zoning	Land Uses/Development
	Connectivity Wildlife Corridor)	
East	OS-160 ac/HCWC	Open Space
South	OS-160 ac/HCWC	Open Space
West	OS-160 ac/HCWC	Open Space

9. History: The subject property is owned by Thomas Aquinas College and is located off Ojai Road on a private road which is maintained by the property owner. The site is currently developed with a private school. The existing Verizon WCF that is the subject of this CUP has been in operation since 2011.

On August 16, 2011, CUP LU11-0046 was approved for the construction, operation and maintenance of an unmanned telecommunications facility operated by Verizon Wireless. The facility consisted of constructing nine 15-foot tall antenna support posts and one equipment lease area containing four cabinets and one diesel emergency backup generator with a 50-gallon tank. This permit has a 10-year expiration date which ends on August 16, 2021.

- **10.Project Description:** The applicant requests that a CUP be granted to authorize the continued use, operation, maintenance, and modification of the antennas to an existing WCF. The proposed project consists of the following (Exhibit 2, Site Plans):
 - Retain seven (7) 15-foot tall antenna support posts;
 - Replace six (6) existing 4-foot tall antennas with six (6) new 8-foot tall antennas;
 - Retain three (3) 4-foot tall panel antennas;
 - Retain emergency backup generator;
 - Retain 604-square-foot fenced lease area.

The WCF will be unmanned, except for occasional periodic maintenance visits, and will operate 24 hours a day, 365 days per year. Access to the facility is available from Ojai Road, a public, paved road. Water service is not required to operate or maintain the proposed project, and no exterior lighting or grading is proposed. No fencing is proposed as part of this project.

B. CALIFORNIA ENVIRONMENTAL QUALITY ACT (CEQA) COMPLIANCE

Pursuant to CEQA (Public Resources Code Section 21000 et seq.) and the CEQA Guidelines (Title 14, California Code or Regulations, Division 6, Chapter 3, Section 15000 et seq.), the proposed project is subject to environmental review.

The State Legislature through the Secretary for Resources has found that certain classes of projects are exempt from CEQA environmental impact review because they

do not have a significant effect on the environment. These projects are declared to be categorically exempt from the requirement for the preparation of environmental impact documents. The proposed project includes the continued use, operation, and maintenance of an existing WCF. The proposed project qualifies for Class 1 Categorical Exemption pursuant to Section 15301 (Existing Facilities) of the CEQA Guidelines.

Therefore, this project is categorically exempt pursuant to Section 15301 of the CEQA Guidelines.

C. CONSISTENCY WITH THE GENERAL PLAN

The 2040 Ventura County General Plan *Goals, Policies and Programs* (2020, page 1-1) states:

All area plans, specific plans subdivision, public works projects, and zoning decisions must be consistent with the direction provided in the County's General Plan.

Furthermore, the Ventura County NCZO (Section 8111-1.2.1.1.a) states that in order to be approved, a project must be found consistent with all applicable policies of the Ventura County General Plan.

Evaluated below is the consistency of the proposed project with the applicable policies of the General Plan *Goals, Policies and Programs*.

1. LU-16.1 Community Character and Quality of Life: The County shall encourage discretionary development to be designed to maintain the distinctive character of unincorporated communities, to ensure adequate provision of public facilities and services, and to be compatible with neighboring uses.

The existing facility is designed to have the least amount of visual impact while ensuring the adequate provision of services. The WCF provides wireless telecommunication services to the surrounding area and the replacement of the antennas to larger antennas will help improve service and accommodate for the increase in demand from the nearby campus.

Based on the above discussion, the proposed project is consistent with General Plan Policy LU-16.1.

2. LU-16.2 Urban Design Standards for Commercial and Industrial Development: The County shall require that discretionary commercial and industrial developments maintain high standards of urban design and environmental quality by incorporating compact form, maximizing pedestrian access and safety, and minimizing land use conflicts and traffic congestion.

The existing WCF is located on the property at a location that does not interfere with any other land uses in the vicinity. The compact design of the facility does not interfere with pedestrian access and the facility enhances safety at the campus through better communication capability.

Based on the above discussion, the proposed project is consistent with General Plan Policy LU-16.2.

3. LU-16.10 Visual Access for Rural Development: The County shall encourage discretionary development in rural areas to maintain views of hillsides, beaches, forests, creeks, and other distinctive natural areas through building orientation, height, and bulk.

The existing WCF is located within an existing educational campus with other existing wireless facilities located nearby. The project is a modification of existing facilities. The compact design of the facility and location minimizes land use conflicts and maintains the existing views of the hillsides.

Based on the above discussion, the proposed project is consistent with General Plan Policy LU-16.10.

4. PFS-7.1 Accessible Public Utilities: The County shall work with utility companies and service providers to ensure that gas, electric, broadband, cellular mobile communications, cable television, and telephone utility transmission lines are located appropriately to provide for adequate services throughout the unincorporated area.

The existing WCF ensures that cellular mobile communications infrastructure is provided for adequate services throughout the unincorporated area. The facility is located appropriately to blend seamlessly into the surrounding environment.

Based on the above discussion, the proposed project is consistent with General Plan Policy PFS-7.1.

5. PFS-7.5 Broadband Service Access: The County shall encourage broadband service providers to expand service areas and provide high quality access to broadband (high-speed internet) and cellular mobile communications services to residents and businesses, including unserved and underserved areas.

The existing WCF provides service to Thomas Aquinas College as well as the unincorporated Santa Paula area and provides high quality access to cellular mobile communications. The continued use of the facility and ability to add additional antennas ensures that the residents and businesses will maintain a high quality of service. Based on the above discussion, the proposed project is consistent with General Plan Policy PFS-7.5.

6. COS-3.1 Scenic Roadways: The County shall protect the visual character of scenic resources visible from state of County designated scenic roadways.

The existing WCF is not prominently visible from any County designated scenic roadways. No new visual impacts will result from the implementation of the proposed project.

Based on the above discussion, the proposed project is consistent with General Plan Policy COS-3.1.

7. COS-3.5 Ridgeline and Hilltop Preservation: The County shall ensure that ridgelines and major hilltops remain undeveloped and that discretionary development is sited and designed to remain below significant ridgelines, except as required for communication or similar activity.

The existing WCF is located on a hilltop but is required to provide service to the surrounding area from the communication facility. The location of the existing site is below significant ridgelines and no new conflicts will occur with the implementation of the proposed project.

Based on the above discussion, the proposed project is consistent with General Plan Policy COS-3.5.

8. COS-3.6 Open Space Character: The County shall require discretionary development outside of Existing Communities be planned and designed to maintain the scenic open space character of the surrounding area, including view corridors from highways. Discretionary development should integrate design, construction, and maintenance techniques that minimize the visibility of structures from public viewing locations within scenic vistas.

The existing WCF does not conflict with the scenic open space character of the surrounding area. The antennas are mounted on the existing slim line poles and all ground mounted equipment is located within an existing equipment enclosure. No new conflicts will occur with the implementation of the proposed project.

Based on the above discussion, the proposed project is consistent with General Plan Policy COS-3.6.

- **9.** COS-9.1 Open Space Preservation: The County shall preserve natural open space resources through:
 - The concentration of development in Urban Areas and Existing Communities;

- Use of cluster or compact development techniques in discretionary development adjacent to natural open space resources;
- Maintaining large lot sizes in agricultural areas, rural, and open space areas;
- Discouraging conversion of lands currently used for agricultural production or grazing;
- Limiting development in areas constrained by natural hazards; and
- Encouraging agricultural and ranching interests to maintain natural habitat in open space areas where the terrain or soil is not conducive to agricultural production or grazing.

The existing WCF does not conflict with the adjacent open space designated lands or uses of those lands. The antennas are mounted on existing slimline poles and all ground mounted equipment is located within an existing equipment shelter. No new conflicts with open space will occur with the implementation of the proposed project.

Based on the above discussion, the proposed project is consistent with General Plan Policy COS-9.1.

10.HAZ-1.1 Fire Prevention Design and Practices: The County shall continue to require development to incorporate design measures that enhance fire protection in areas of high fire risk. This shall include but is not limited to incorporation of fire-resistant structural design, use of fire-resistant landscaping, and fuel modification around the perimeter of structures.

HAZ-1.2 Defensible Space Clear Zones: The County shall require adherence to defensible space standards, or vegetation "clear zones," for all existing and new structures in areas that are designated as Hazardous Fire Areas by the Ventura County Fire Protection District and High Fire Hazard Severity Zones by the California Department of Forestry and Fire Protection.

The existing WCF meets all Ventura County Fire Protection District standards. The Fire Protection District has conditioned the project to comply with all requirements. No new hazards will occur with the implementation of the proposed project.

Based on the above discussion, the proposed project is consistent with General Plan Policy HAZ-1.1 and HAZ-1.2.

D. ZONING ORDINANCE COMPLIANCE

The proposed project is subject to the requirements of the Ventura County NCZO.

Pursuant to the requirements of the Ventura County NCZO (Section 8105-4), the proposed use is allowed in the RA zone district with the granting of a CUP. Upon the granting of the CUP, the proposed project will comply with this requirement.

The proposed WCF is subject to the special use standards of the Ventura County NCZO (Section 8107-45.4). Table 1 lists the applicable special use standards and a description of whether the proposed project complies with the special use standards.

Table 1 – Special Use Standards Consistency Analysis			
Special Use Standard	Complies?		
Section 8107-45.4(f)(4)(e), Maximum Antenna Height: Flush-mounted wireless communication facilities shall not extend above the building height. If mounted on a structure other than a building, such as a light pole or utility pole, the antennas shall not extend more than 5 feet above the structure.	Yes, the design of the proposed project involves the continued use of a WCF with a maximum height of 15' above grade level.		
Section 8107-45.4(n), Accessory Equipment: All accessory equipment associated with the operation of a wireless communication facility shall be located and screened to prevent the facility from being prominently visible from a public viewpoint to the maximum extent feasible.	Yes, none of the accessory equipment is visible from offsite.		
Section 8107-45.4(o), Colors and Materials: All wireless communication facilities shall use materials and colors that blend in with the natural or man-made surroundings. Highly reflective materials are prohibited.	Yes, the facility uses colors that blend into the surroundings. No reflective materials will be used.		
Section 8107-45.4(p), Noise: All wireless communication facilities shall be operated and maintained to comply at all times with the noise standards outlined in Section 2.16 of the Ventura County General Plan Goals, Policies, and Programs.	Yes, the WCF will always be operated and maintained to comply with the Ventura County noise standards.		
 Section 8107-45.4(r), Security: Each Facility shall be designed to prevent unauthorized access, climbing, vandalism, graffiti and other conditions that would result in hazardous situations or visual blight. The approving authority may require the provision of warning signs, fencing, anti-climbing devices, or other techniques to prevent unauthorized access and vandalism. All fences shall be constructed of materials and colors that blend in with the existing setting. The use of a chain link fence is prohibited within areas designated as Urban and Existing Community in the General Plan, and areas that are prominently visible from a public viewpoint, unless the chain link fence is fully screened. 	Yes, the facility is located within a private school campus and all ground mounted equipment cabinets are located in a fenced lease area. No new fencing is proposed.		

Special Use Standard	Complies?	
	complice i	
 Section 8107-45.4(s), Lighting: No facility may be illuminated unless specifically required by the FAA or other government agency. Any necessary security lighting shall be down-shielded and controlled to minimize glare or light levels directed at adjacent properties and to minimize impacts to wildlife. 	Yes, the existing WCF is not illuminated.	
Section 8107-45.4(t), Signage: A permanent, weather-proof identification sign, subject to Planning Director approval, shall be displayed in a prominent location such as on the gate or fence surrounding the wireless communication facility or directly on the facility. The sign must identify the facility operator(s) and type of use, provide the operator's address, FCC- adopted standards, and specify a 24-hour telephone number at which the operator can be reached during an emergency.	Yes, the equipment shelter includes signage indicating all necessary information related to the operation of the facility.	
 Section 8107-45.4(u), Access Roads: Where feasible, wireless communication facility sites shall be accessed by existing public or private access roads and easements. Wireless communication facility sites shall minimize the construction of new access roads, particularly when such roads are located in areas with steep slopes, agricultural resources, or biological resources as determined by the County's Initial Study Assessment Guidelines. When required, new access roads shall be designed to meet standards established by the Ventura County Public Works Agency and Ventura County Fire Department District. 	Yes, the proposed WCF is accessed by an existing public road to the WCF location. No new roads are proposed with this project.	

Table 1 – Special Use Standards Consistency Analysis

E. CUP FINDINGS AND SUPPORTING EVIDENCE

The Planning Director must make certain findings in order to grant a CUP pursuant to Section 8111-1.2.1.1 of the Ventura County NCZO. The ability to make the required findings is evaluated below.

1. The proposed development is consistent with the intent and provisions of the County's General Plan and of Division 8, Chapters 1 and 2, of the Ventura County Ordinance Code [Section 8111-1.2.1.1.a].

Based on the information and analysis presented in Sections C and D of this staff report, the finding that the proposed development is consistent with the intent and provisions of the County's General Plan and of Division 8, Chapters 1 and 2, of the Ventura County Ordinance Code can be made.

2. The proposed development is compatible with the character of surrounding, legally established development [Section 8111-1.2.1.1.b].

The existing WCF that is the subject of this CUP application has been in operation since 2011. The continued use and minor modification of this WCF will not alter the appearance of the site or the character of the land uses in the area. No new impact on public views will result from the continued operation of the existing WCF.

Based on the discussion above, this finding can be made.

3. The proposed development would not be obnoxious or harmful, or impair the utility of neighboring property or uses [Section 8111-1.2.1.1.c].

As discussed in Section E.2 above, the proposed project involves the continued use of an existing WCF on the subject property. No adverse effect on neighboring properties or ongoing uses has been identified that would result from the proposed project. Implementation of the conditions of approval (Exhibit 3) will ensure the compatibility of the project with the ongoing uses in the vicinity.

Based on the discussion above, this finding can be made.

4. The proposed development would not be detrimental to the public interest, health, safety, convenience, or welfare [Section 8111-1.2.1.1.d].

No adverse effect of the proposed project on the environment or the use of adjacent properties has been identified. Similarly, no effect of the project has been identified that would be detrimental to the public interest, health, safety, or welfare.

Based on the discussion above, this finding can be made.

5. The proposed development, if allowed by a Conditional Use Permit, is compatible with existing and potential land uses in the general area where the development is to be located [Section 8111-1.2.1.1.e].

The existing WCF is located on a property which is currently developed with the existing Verizon WCF and other existing wireless facilities. The location of the antennas and equipment are not prominently visible from offsite. In addition, no new development is proposed on any of the surrounding parcels.

Based on the discussion above, this finding can be made.

6. The proposed development will occur on a legal lot [Section 8111-1.2.1.1f].

APN's 040-0-210-020, -030, -050, -080, -090, -100, -215 constitute a legal lot, shown as parcels 3, 5, 8, 9, 10, and 21 of map last revised on September 16, 2004 recorded in Book 40, Page 21 of Parcel Maps in the Office of the County Recorder of Ventura County. The lot was created in compliance with the Subdivision Map Act and Ventura County Subdivision Ordinance.

Based on the discussion above, this finding can be made

7. The proposed development is approved in accordance with the California Environmental Quality Act and all other applicable laws.

As discussed in Section B above, the proposed project involves the continued use and minor modification of an existing WCF on the subject property. The proposed project qualifies for a Class 1 Categorical Exemption pursuant to Section 15301 (Existing Facilities) of the CEQA Guidelines.

Based on the discussion above, this finding can be made.

F. PLANNING DIRECTOR HEARING NOTICE, PUBLIC COMMENTS, AND JURISDICTIONAL COMMENTS

The Planning Division provided public notice regarding the Planning Director hearing in accordance with the Government Code (Section 65091), NCZO (Section 8111-3.1). On April 3, 2021, the Planning Division mailed notice to owners of property within 300 feet of the property on which the project site is located. On April 8, 2021, the Planning Division placed a legal ad in the *Ventura County Star*.

G. RECOMMENDED ACTIONS

Based upon the analysis and information provided above, Planning Division Staff recommends that the Planning Director take the following actions:

- 1. **CERTIFY** that the Planning Director has reviewed and considered this staff report and all exhibits thereto and has considered all comments received during the public comment process;
- 2. **FIND** that this project is categorically exempt from CEQA pursuant to Section 15301 of the CEQA Guidelines.
- 3. **MAKE** the required findings to grant a Minor Modification of a CUP pursuant to Section 8111-1.2.1.1 of the Ventura County NCZO, based on the substantial evidence presented in Section E of this staff report and the entire record;

- 4. **GRANT** CUP Case No. PL20-0123, subject to the conditions of approval (Exhibit 3).
- 5. **SPECIFY** that the Clerk of the Planning Division is the custodian, and 800 S. Victoria Avenue, Ventura, CA 93009 is the location, of the documents and materials that constitute the record of proceedings upon which this decision is based.

The decision of the Planning Director is final unless appealed to the Planning Commission within 10 calendar days after the permit has been approved, conditionally approved, or denied (or on the following workday if the 10th day falls on a weekend or holiday). Any aggrieved person may file an appeal of the decision with the Planning Division. The Planning Division shall then set a hearing date before the Planning Commission to review the matter at the earliest convenient date.

If you have any questions concerning the information presented above, please contact Thomas Chaffee at (805) 654-2406 or Thomas.Chaffee@ventura.org.

Prepared by:

Reviewed by:

MA-35

Thomas Chaffee

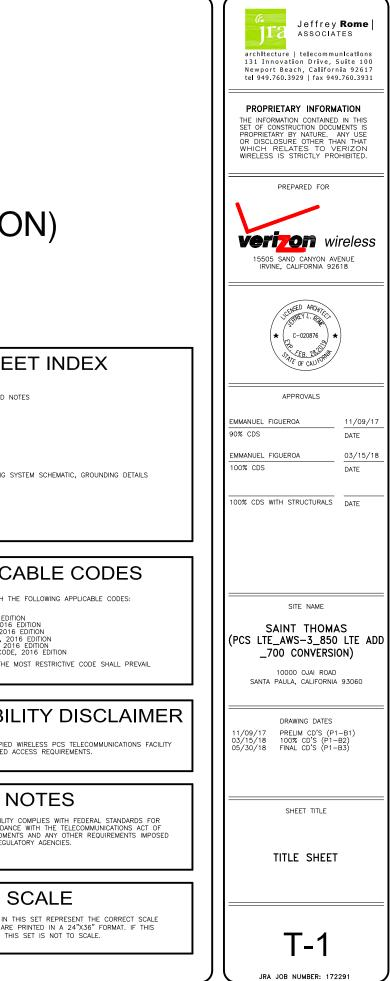
Thomas Chaffee, Case Planner Commercial and Industrial Permits Section Ventura County Planning Division

EXHIBITS:

- Exhibit 2 Site Plans
- Exhibit 3 Draft Conditions of Approval
- Exhibit 4 Site Maps

Mindy Fogg, Manager Commercial/Industrial Permits Section Ventura County Planning Division

	VCETIZ PCS LTE_AWS-3_ 10000 OJ SANTA PAUL	_850 LTE ADD_700 CC AI ROAD	NVERSI
<section-header><form><form><form><form></form></form></form></form></section-header>	<section-header><section-header><section-header><section-header><section-header><section-header><section-header><section-header><section-header><section-header><section-header><section-header></section-header></section-header></section-header></section-header></section-header></section-header></section-header></section-header></section-header></section-header></section-header></section-header>	DEVELOPMENT SUmmary APPLICANT: YERIZON WIRELESS ISSOS SAND CANYON AVENUE IRVINE, CALIFORNIA 92618 OWNER: THOMAS ACULIAS COLLEGE YENISTING USE: COMMERCIAL UNMANNED WIRELESS FACILITY PROPOSED USE: COMMERCIAL UNMANNED WIRELESS FACILITY OTHER ON-SITE TELECOM FACILITIES: YES ASSESSORS PARCEL NUMBER: 040-0-210-030 EXISTING ZONING: SS-160 PROPOSED PROJECT AREA: NO NEW INCREASE IN SQ. FT. EXISTING TYPE OF CONSTRUCTION: TYPE V-B EXISTING OCCUPANCY: S-2/U PROPOSED DCCUPANCY: S-2/U JURISDICTION: COUNTY OF VENTURA	CALIFORNIA FURCHARICAL CODE, 20 CALIFORNIA BULLONG CODE, 20 CALIFORNIA RECHAULCIONE, 2
E Fox Trail E Fox Trail Thomas Aquinas College Thomas Aquinas College Sente setula Creek Sente setula Creek	DESCRIPTION OF FRACTIONAL SECTION 16, TOWNSHIP 4 NORTH, RANGE 21 WEST, SAN BERNARDING BASE AND KORTH, RANGE 21 WEST, SAN BERNARDING BASE AND CULFORMA, AS DESCRIBED AS PARCEL "A" IN THE COUMENT RECORDED SEPTEMBER 12, 2001, AS DOCUMENT NO THE COUNTY RECORDED SEPTEMBER 12, 2001, AS DOCUMENT NO THE COUNTY RECORDED IN BOOK 5, PARCE 54 OTHE COUNTY RECORDED IN BOOK 5, PARCE 54 NAVER NO. 1227. RECORDED JANUARY 9, 2004, AS DOLMENT RECORDED IN BOOK 5, PARCE 54 NAVER NO. 1227. RECORDED JANUARY 9, 2004, AS DOLMENT NO. 20040109–5809, OF OFICIAL RECORDS EXCEPT ALL PUBLIC ROAD WITHIN THE EXTERIOR DOUNDARIES OF SAID LAND.	PROJECT DESCRIPTION VERIZON WIRELESS PROPOSES TO MODIFY AN UNOCCUPIED TELECOMMUNICATIONS FACILITY. • REMOVE (E) (6) ANTENNAS. • INSTALL (N) (6) 8'-0 ANTENNAS. • INSTALL (N) (2) RU'S NEAR ANTENNAS. • INSTALL (N) (2) RAVCAPS VITHIN (E) EQUIPMENT ENCLOSURE. • INSTALL (N) (2) RAVCAPS WITHIN (E) EQUIPMENT ENCLOSURE. • INSTALL (N) (2) RAVCAPS WITHIN (E) EQUIPMENT ENCLOSURE. • INSTALL (N) (2) RAVCAPS WITHIN (E) EQUIPMENT ENCLOSURE. • INSTALL (N) (2) RAVCAPS WITHIN (E) EQUIPMENT ENCLOSURE. • INSTALL (N) (2) RAVCAPS WITHIN (E) EQUIPMENT ENCLOSURE. • INSTALL (N) (2) RAVCAPS WITHIN (E) EQUIPMENT ENCLOSURE. • INSTALL (N) (2) RAVCAPS WITHIN (E) EQUIPMENT ENCLOSURE. • INSTALL (N) (2) RAVCAPS WITHIN (E) EQUIPMENT ENCLOSURE. • INSTALL (N) (2) RAVCAPS WITHIN (E) EQUIPMENT ENCLOSURE. • INSTALL (N) (2) RAVCAPS WITHIN (E) EQUIPMENT ENCLOSURE. • INSTALL (N) (2) RAVCAPS WITHIN (E) EQUIPMENT ENCLOSURE. • REMOVE (E) (6) 700 RULS FROM LITE 6102 CABINET. TOTALS AT THE END OF THE MODIFICATION: (3) VZW ANTENNAS. (12) VZW RRU'S.	IN THE EVENT OF CONFLICT, TH ACCESSIB THIS PROJECT IS AN UNOCCUPIE AND, IS EXEMPT FROM DISABLED THE PROPOSED WIRELESS FACILI RADIO FREQUENCIES IN ACCORD/ 1996 AND SUBSEQUENT AMENOD BY THE STATE OR FEDERAL REG THE DRAWING SCALES SHOWN IN ONLY WHEN THESE DRAWINGS AI DRAWING SET IS NOT 24"X36", "



GENERAL SI	PECIFICATIONS	PAINTING NOTES & SPECIFICATIONS	STRUCTURAL SPEC	IFICATION
 THE LATEST EDITION OF THE AMERICAN INSTITUTE OF ARCHITECTS DOCUMENT A201 "GENERAL CONDITIONS OF THE CONTRACT FOR CONSTRUCTION" ARE INCLUDED IN THESE SPECIFICATIONS AS IF COMPLETELY REPRODUCED HEREIN. 	20. THE CONTRACTOR SHALL PROVIDE TEMPORARY WATER, POWER AND TOILET FACILITIES AS REQUIRED BY THE PROPERTY OWNER, VERIZON WIRELESS., AND THE CITY OR GOVERNING AGENCY.	A. GENERAL 1. ALL PAINT PRODUCT LINES SHALL BE SHERWIN WILLIAMS UNLESS SPECIFICALLY NOTED OTHERWISE.	A. GENERAL PRECEDENCE: UNLESS OTHERWISE SHOWN OR SPECIFIED, THE FOLLOWING GENERAL NOTES SHALL APPLY. INFORMATION ON	 MIXING: PREPARA C-94. NO MORE CONCRETE BATCH APPROVED BY A
2. THIS FACILITY IS AN UNOCCUPIED PCS TELECOMMUNICATIONS SITE AND IS EXEMPT FROM DISABLED ACCESS REQUIREMENTS.	21. THE GENERAL CONTRACTOR IS RESPONSIBLE FOR REDLINING THE CONSTRUCTION DOCUMENTS TO ILLUSTRATE THE AS-BUILT CONDITION OF THE SITE. THIS SHALL BE DONE AFTER THE SITE	 CONTRACTOR SHALL PREPARE ALL SURFACES AND APPLY ALL FINISHES PER LATEST EDITION OF MANUFACTURER'S SPECIFICATIONS. 	THESE DRAWINGS SHALL HAVE THE FOLLOWING PRECEDENCE. A. ALL DIMENSIONS TO TAKE PRECEDENCE OVER SCALE SHOWN ON	 SEGREGATION OF THROUGH REINFO
3. PRIOR TO THE SUBMISSION OF BIDS, THE CONTRACTORS PARTICIPATING SHALL VISIT THE JOB SITE AND FAMILIARIZE THEMSELVES WITH ALL FIELD CONDITIONS AFFECTIONG THE PROPOSED PROJECT INCLUDING DEMOLITION, ELECTRICAL, MECHANICAL AND STRUCTURAL INSTALLATIONS, AS WELL AS	HAS BEEN AWARDED FINAL INSPECTION BY THE RESPONSIBLE BUILDING AGENCY. ONE SET OF REDLINED DRAWINGS SHALL BE PROVIDED TO THE VERIZON WIRELESS. CONSTRUCTION MANAGER.	 COMPLY WITH MANUFACTURER'S WRITTEN INSTRUCTIONS REGARDING SUFFICIENT DRYING TIME BETWEEN COATS WITH PROVISIONS AS RECOMMENDED BY MANUFACTURER FOR EXISTING WEATHER CONDITIONS. 	PLANS, SECTIONS AND DETAILS. B. NOTES AND DETAILS ON DRAWINGS SHALL TAKE PRECEDENCE OVER GENERAL NOTES AND TYPICAL DETAILS.	AND DROP CAPIT USE HOPPERS, C UNCONFINED FAL 9. SPLICES OF REIN
WITH THE CONSTRUCTION AND CONTRACT DOCUMENTS AND SHALL CONFIRM THAT THE PROJECT CAN BE ACCOMPLISHED AS SHOWN PRIOR TO PROCEEDING WITH CONSTRUCTION. SHOULD ANY ERRORS, OMISSION, OR DISCREPANCIES BE FOUND, THE CENERAL CONTRACTOR SHALL IMMEDIATELY	22. THE LATEST EDITION OF ALL PERMITTED AND APPROVED PLANS PERTAINING TO THIS PROJECT SHALL BE KEPT IN A PLAN BOX AND SHALL NOT BE USED BY WORKERS. ALL CONSTRUCTION SETS	 FINISH COLOR AND TEXTURE OF ALL PAINTED SURFACES SHALL MATCH EXISTING ADJACENT SURFACES UNLESS OTHERWISE NOTED. 	C. MATERIAL NOTES AND SPECIFICATIONS ON THE DRAWINGS SHALL TAKE PRECEDENCE OVER THE SPECIFICATIONS.	DIAMETERS AND REINFORCING BAI
NOTIFY VERIZON WIRELESS CONSTRUCTION MANAGER AND THE ARCHITECT IN WRITING. IN THE EVENT OF DISCREPANCIES THE CONTRACTOR SHALL INCLUDE THE MORE COSTLY OR EXTENSIVE WORK IN THE BID.	SHALL REFLECT THE SAME INFORMATION. THE CONTRACTOR SHALL ALSO MAINTAIN IN GOOD CONDITION, ONE COMPLETE SET OF PLANS WITH ALL REVISIONS, ADDENDA AND CHANGE ORDERS ON THE	5. ALL PAINT MATERIAL DATA SHEETS SHALL BE PROVIDED TO THE VERIZON WIRELESS CONSTRUCTION MANAGER.	2. OTHER TRADES: SEE THE ARCHITECTURAL DRAWINGS FOR ALL DIMENSIONS NOT SHOWN.	 REAR CLEARANCE AND COLUMNS S OTHERWISE NOTE
UNLESS SPECIFICALLY DIRECTED OTHERWISE. IF A DISCREPANCY EXISTS AND THE PROJECT MANAGER AND ARCHITECT ARE NOT NOTFIED, THE GENERAL CONTRACTOR SHALL BE HELD RESPONSIBLE FOR ALL COSTS INCURRED TO REPART OR CORRECT ALL PROBLEMS THAT RESULT.	PREMISES AT ALL TIMES. THESE ARE TO BE UNDER THE CARE OF THE JOB SUPERINTENDENT. 23. THE CONTRACTOR SHALL REMOVE ALL RUBBISH AND WASTE	 PREPARE PREVIOUSLY PAINTED SURFACE BY LIGHT SANDING WITH 400 CRIT SANDPAPER AND NON-HYDROCAREON WASH. PREPARE GLUAWAIZED SURFACES BY ACID ETCH OR SOLVENT CLEANING IN ACCORDANCE WITH SSPC-SP1. 	 GENERAL DETAILS AND NOTES ON THESE SHEETS SHALL APPLY UNLESS SPECIFICALLY SHOWN OR NOTED OTHERWISE. CONSTRUCTION DETAILS NOT FULLY SHOWN OR NOTED SHALL BE 	FACE OF BAR SH
 DRAWINGS SHALL NOT BE SCALED. THESE DRAWINGS ARE INTENDED TO BE DIAGRAMMATIC ONLY. FIGURED DIMENSIONS HAVE PRECEDENCE OVER 	ADD THE CONTRACTOR STATEL REMOVE ALL ROBOLINATION AND WATE MATERIALS ON A DAILY BASIS, EXCEPT FOR THAT SPECIFIED AS REMAINING THE PROPERTY OF THE BUILDING OR PROPERTY OWNER AND SHALL EXERCISE STRICT CONTROL OVER JOB CLEANING	 FURNISH DROP CLOTHES, SHIELDS, MASKING AND PROTECTIVE METHODS TO PREVENT SPRAY OR DROPPINGS FROM DAMAGING ADJACENT SURFACES AND FACILITIES. 	SIMULAR TO DETAILS SHOWN FOLT SHOWN OR NOTED SHALL BE SIMULAR TO DETAILS SHOWN FOLT SIMILAR CONDITIONS.	 B. CONCRETE IN C. WALL, EXTERIO D. WALL, INTERIO
DRAWING SCALE AND DETAIL DRAWINGS HAVE PRECEDENCE OVER SMALL SCALE DRAWINGS. CONTRACTOR SHALL CHECK ACCURACY OF ALL DIMENSIONS IN THE FIELD. UNLESS SPECIFICALLY NOTED, DO NOT FABRICATE ANY MATERIALS, OR BEGIN ANY CONSTRUCTION UNTIL THE ACCURACY OF DRAWING DIMENSIONS HAS BEEN VERIFIED AGAINST ACTUAL FIELD DIMENSIONS.	THROUGHOUT CONSTRUCTION, INCLUDING FINAL CLEAN-UP UPON COMPLETION OF WORK. ALL AREAS ARE TO BE LEFT IN A BROOM CLEAN CONDITION AT THE END OF EACH DAY AND VACUUM CLEAN CONDITION, FREE FROM PAINT SPOTS, DUST OR SMUDGES OF ANY NATURE AT COMPLETION OF WORK.	APPLY PAINT BY ARLESS SPRAY, SANDING LIGHTLY BETWEEN EACH SUCCEEDING ENAMEL COAT ON FLAT SUFFACES. APPLY WATERIAL TO ACHIEVE A COATING NO THINNER THAN THE DRY FILM THICKNESS INDICATED. APPLY BLOCK FILTER TO CONCRETE BLOCK CONSTRUCTION AT A RATE TO ENSURE CONCRETE SUCCE CONCRETE BLOCK CONSTRUCTION AT A RATE TO ENSURE	TO INSTALL ALL TEMPORARY BRACING AND SHORING TO INSURE THE SAFETY OF THE WORK UNTIL IT IS IN IT'S COMPLETED FORM. THIS INCLUDES UNDERPINNING EXISTING FOOTINGS WHERE APPLICABLE.	E. STRUCTURAL S F. JOISTS G. BEAMS, GIRDE
5. THE CONTRACTOR SHALL INCLUDE IN HIS OR HER BID ALL MATERIALS, EQUIPMENT, APPURTENANCES AND LABOR NECESSARY TO COMPLETE THE WORK AS INDICATED OR IMPLIED BY THESE DRAWINGS.	24. THE GENERAL CONTRACTOR MUST PERFORM WORK DURING PROPERTY OWNER'S PREFERRED HOURS TO AVOID DISRUPTION OF NORMAL ACTIVITY.	COMPLETE COVERAGE WITH PORES COMPLETELY FILLED. 11. CONTRACTOR SHALL CORRECT RUNS, SAGS, MISSES AND OTHER DEFECTS INCLUDING INADEQUATE COVERAGE AS DIRECTED BY THE VERIZON WIRELESS. CONSTRUCTION MANAGER. REPAINT AS INCESSARY TO ACHEVE SURFACES WHICH ARE	 SAFETY: THESE STRUCTURAL DRAWINGS REPRESENT THE FINISHED STRUCTURE. UNLESS OTHERWISE INDICATED, THEY DO NOT INDICATE THE METHOD OF CONSTRUCTION. 	PLANS, SLABS, V PLANS, CONTRAC INSTALLATIONS O PLUMBING, ELECT
6. CONTRACTOR SHALL NOTIFY THE VERIZON WIRELESS CONSTRUCTION MANAGER, THE PROPERTY OWNER AND THE ARCHITECT IF ANY DETAILS ARE CONSIDERED IMPRACTICAL, UNSUITABLE, UNSAFE,	25. ALL EXPOSED METAL SHALL BE HOT-DIPPED GALVANIZED.	SMOOTH, EVENLY COATED WITH UNIFORM SHEEN AND FREE FROM BLEMISHES. B. PAINTING SCOPE	 WATERPROOFING: WATERPROOFING AND DRAINAGE, DETAILS AND SPECIFICATIONS, ALTHOUGH SOMETIMES SHOWN ON STRUCTURAL DRAWING ARE OF GENERAL INFORMATION PURPOSES ONLY. 	SLEEVED. CORING OBTAINED FROM
NOT WATERPROOF, OR NOT WITHIN CUSTOMARY TRADE PRACTICE. IF WORK IS PERFORMED, IT WILL BE ASSUMED THAT THERE IS NO OBJECTION TO ANY DETAIL. DETAILS ARE INTENDED TO SHOW THE END RESULT OF THE DESIGN. MINOR MODIFICATIONS MAY BE REQUIRED TO SUIT JOB CONDITIONS,	26.5EAL ALL PENETRATIONS THROUGH FIRE-RATED AREAS WITH U.L. LISTED OR FIRE MARSHALL APPROVED MATERIALS IF AND WHERE APPLICABLE TO THIS FACILITY AND PROJECT SITE.	1. PAINT THE FOLLOWING MATERIALS AND SYSTEMS CHECKED BELOW WITH THE COATING SYSTEM INDICATED.	WATERPROOFING AND DRAINAGE ARE SOLELY THE DESIGN RESPONSIBILITY OF THE ARCHITECT.	12. EMBEDDED ITEMS NOT HAVE AN OU OF THE SLAB. C
AND SHALL BE INCLUDED AS PART OF THE WORK. 7. EXISTING ELEVATIONS AND LOCATIONS TO BE JOINED SHALL BE VERIFIED BY THE CONTRACTOR BEFORE CONSTRUCTION. IF THEY DIFFER FROM THOSE SHOWN ON THE PLANS. THE CONTRACTOR SHALL NOTIFY THE VERIZON	27. PROVIDE A PORTABLE FIRE EXTINGUISHER WITH A RATING OF NOT LESS THAN 2-A OR 2-A10BC WITHIN 75 FEET TRAVEL DISTANCE TO ALL PORTIONS OF THE PROJECT AREA CONSTRUCTION.	PAINTING SCOPE SUBJECT TO BE PAINTED CONTING STOPE BIS UNIT ALL COMMONT A COMMINST ONCE THAN THE BIS UNIT AUTOMOUND COMMINST, MOOINE BISCUTT MOO	 B. STEEL 1. ALL STRUCTURAL STEEL SECTIONS AND WELDED PLATE MEMBERS SHALL CONFORM TO ASTM A-36 AND BE FABRICATED IN ACCORDANCE WITH THE SPECIFICATIONS OF THE AISC. 	IS LESS THAN 3- MINIMUM CLEAR 13. ANCHORING: ALL
WIRELESS CONSTRUCTION MANAGER AND THE ARCHITECT SO THAT MODIFICATIONS CAN BE MADE BEFORE PROCEEDING WITH THE WORK. 8. THE CONTRACTOR SHALL VERIFY ALL TELEPHONE & RADIO EQUIPMENT	28.ELECTRICAL POWER SYSTEM SHALL BE GROUNDED PER NEC ARTICLES 250 AND 810.	ANTENNA CONSER, TILT BRADETS, MUDRING SERVICETS MO ASSCATUD MERGINAR, CARL AND OLEL CONSE DOVEDD TO VER, BERNSED CORLIT MO HANGES, ETC. FUSION, UNTS, METL, THINK ON OPEN METL, SUPACES STUCC, CONVERTE, CONCERTE RUCK AND COMMONS INF, Fried STUDIAR, MUTRICES	 ALL BOLTS SHALL CONFORM TO ASTM A-307 UNLESS OTHERWISE NOTED ON PLANS. HIGH STRENGTH BOLTS SHALL CONFORM TO 	INSERTS, ETC.,SH PLACING CONCRE IS ALLOWED.
LAYOUTS, SPECIFICATIONS, PERFORMANCE, INSTALLATION AND FINAL LOCATIONS WITH VERIZON WIRELESS. CONSTRUCTION MANAGER PRIOR TO BEGINNING WORK. THE CONTRACTOR SHALL BE RESPONSIBLE FOR CORDINATING HIS WORK WITH THE EQUIPMENT CABINET	29. ALL NEW OPENINGS IN THE EXTERIOR ENVELOPE OF CONDITIONED SPACES SUCH AS AT WALL AND ROOF PENETRATIONS SHALL BE CAULKED OR SEALED TO LIMIT INFILTRATION OF AIR AND MOISTURE.	PLYMOD LIMER AND WOD THM ACLUMAG ME MODEL CONFERT FACE CONFERT FACE VEX. FACE AND MEDIL CONFERT FACE CONFERT FACE AND MEDIL CONFERT FACE AND MEDIL CONFERT FACE AND MEDIL CONFERT FACE AND MEDIL	ASTM A-325. 3. STEEL PIPE COLUMNS SHALL BE GRADE "B" CONFORMING TO ASTM A53.	14. CURING: SLABS S IMMEDIATELY AFTI CONCRETE WHER TO THE CONCRET
MANUFACTURER. 9. ALL SYMBOLS & ABBREVIATIONS USED ON THE DRAWINGS ARE CONSDERED CONSTRUCTION STANDARDS. IF THE CONTRACTOR HAS	30. UPON COMPLETION OF CONSTRUCTION, VERIZON WIRELESS. CONSTRUCTION MANAGER SHALL CONDUCT A WALK-THRU WITH PROPERTY OWNER OR REPRESENTATIVE OF PROPERTY OWNER.	 DTM ACRYLIC COATING (SERIES B66) BY SHERWIN WILLIAMS CO. 1MIL DFT PER COAT APPLIED IN TWO COATS OVER DTM BONDING PRIMER (B66A50). 	4. STEEL TUBING SHALL BE GRADE "B" CONFORMING TO ASTM A500.	OR FLOOR COVE MINIMUM PERIOD.
QUESTIONS REGARDING THEIR EXACT MEANING, THE VERIZON WIRELESS. CONSTRUCTION MANAGER AND THE ARCHITECT SHALL BE NOTIFIED FOR CLARIFICATION BEFORE THE CONTRACTOR PROCEEDS WITH THE WORK.	31.THE CONTRACTOR SHALL BE RESPONSIBLE FOR MAINTAINING ALL SYSTEM EQUIPMENT IN A CLEAN WORKING ORDER UNTIL ACCEPTANCE OF THE PROJECT BY VERIZON WIRELESS.	 100% ACRYLIC, LATEX COATING EQUIVALENT TO A-100 (SERIES A-82) BY SHERWIN WILLIAMS CO. 1 MIL DFT PER COAT APPLIED IN TWO COATS OVER SPECIFIED PRIMER. 	 ALL WELDING SHALL BE DONE BY THE SHIELDED ARC METHOD. ALL WELDERS SHALL BE PROPERLY QUALIFIED AND BE PRE-APPROVED. SURPLUS METAL SHALL BE DRESSED OFF TO SMOOTH, EVEN SURFACES WHERE WELDS ARE NOT EXPOSED TO VIEW. ALL WELDING SHALL COMPLY WITH THE LATEST A.W.S. SPECIFICATIONS. 	15. CONSOLIDATION: BEING PLACED W
 THE CONTRACTOR SHALL OBTAIN AND PAY FOR PERMITS, LICENSES AND INSPECTIONS NECESSARY FOR PERFORMANCE OF THE WORK AND INCLUDE THOSE IN THE COST OF THE WORK TO VERIZON WIRELESS. THE CONTRACTOR SHALL PROVIDE CONTINUOUS SUPERVISION WHILE ANY 	32.INSTALL ALL EQUIPMENT AND MATERIALS PER THE LATEST EDITION OF THE MANUFACTURER'S INSTALLATION SPECIFICATIONS UNLESS SPECIFICALLY OTHERWISE INDICATED, OR WHERE LOCAL CODES OR REGULATION TAKE PRECEDENCE.	D. PAINT & PRIMER ANTENNAS PRIMER - KEM AQUA E61-W525 TOPCCOAT - COROTHANE II B65W200/B60V22	 THE FOLLOWING WELDING EQUIPMENT MUST BE USED: A. 250 AMP WELDERS. B. ROD OVENS. 	
SUBCONTRACTORS OR WORKMEN ARE IN THE SITE AND SHALL SUPERVISE AND DIRECT ALL WORK, USING HIS BEST SKILL AND ATTENTION, HE SHALL BE SOLELY RESPONSIBLE FOR ALL CONSTRUCTION MEANS, METHODS, TECHNIQUES, PROCEDURES AND SOL SOLOPINATING ALL		BTS CABINET PRIMER – KEM AQUA E61–W525	C. GRINDERS. 7. NO BUZZ BOXES SHALL BE USED.	
PORTIONS OF THE WORK UNDER THE CONTRACT. 12. WORKMANSHIP THROUGHOUT SHALL BE OF THE BEST QUALITY OF THE		TOPCOAT - COROTHANE II B65W200/B60V22 COAXIAL JUMPER CABLES	 ALL STRUCTURAL STEEL SHALL HAVE MILL CERTIFICATION. MILL CERTIFICATION SHALL BE KEPT ON THE JOB SITE FOR EXAMINATION BY THE DESIGN ENGINEER AND THE CITY INSPECTOR. 	
TRADE INVOLVED, AND SHALL MEET OR EXCEED THE FOLLOWING MINIMUM REFERENCE STANDARDS FOR QUALITY AND PROFESSIONAL CONSTRUCTION PRACTICE: NRCA NATIONAL ROOFING CONTRACTORS ASSOCIATION		PRIMER – AS REQUIRED FOR ADHESION. APPLY ONE COAT OF KEM AQUA WATER REDUCIBLE PRIMER EG1W25 REDUCED 25% TOPCOAT – 2 COATS COROTHANE II POLYURETHANE B65W200/B60V2 RAW STEEL	 ALL HIGH STRENGTH BOLTS SHALL HAVE MILL CERTIFICATION. MILL CERTIFICATION SHALL BE KEPT ON THE JOB SITE FOR EXAMINATION BY THE INSPECTOR. 	
O'HARE INTERNATIONAL CENTER 10255 W. HIGGENS ROAD, SUITE 600 ROSEMONT, IL 60018–5607		PRIMER - KEM BOND HS B50WZ4, DMT ACRYLIC PRIMER TOPCOAT - 2 COATS COROTHANE II POLYURETHANE B65W200/B60V2	10. STEEL THAT HAD BEEN WELDED, CUT OR SCRATCHED IN THE FIELD SHALL BE TOUCHED UP WITH COLD GALVANIZING PAINT.	
SMACNA SHEET METAL AND AIR CONDITIONING CONTRACTORS NATIONAL ASSOCIATION 4201 LAFAYETTE CENTER DRIVE CHATILLY, VA 20151-1209		GALVANIZED METAL ACID ETCH WITH COMMERCIAL ETCH OR VINEGAR PRIMER COAT AND FINISH COAT (GALVITE HIGH SOLIDS OR DTM PRIMER/FINISH)	 WELDING INDICATED IN THESE DRAWINGS IS DESIGNED FOR ONE HALF OF ALLOWABLE CODE STRESSES UNLESS SPECIFICALLY NOTED "FULL STRESS" AT END OF WELD SYMBOL. 	
ITLP INTERNATIONAL INSTITUTE FOR LATH AND PLASTER P.O. BOX 1663 LAFAYETTE, CA 94549		STAINLESS STEEL PRIMER – OTM WASH PRIMER, B71Y1 TOPCOAT – 2 COATS COROTHANE II POLYURETHANE B65W200/B60V2	C. CONCRETE 1. STRENGTH: CONCRETE FOR THE PROJECT SHALL HAVE THE	
 INSTALL ALL EQUIPMENT AND MATERIALS PER THE LATEST EDITION OF THE MANUFACTURER'S INSTALLATION SPECIFICATIONS UNLESS SPECIFICALLY OTHERWISE INDICATED, OR WHERE LOCAL CODES OR REGULATIONS TAKE 		PRE-PRIMED STEEL TOUCH UP ANY RUST OR UN-PRIMED STEEL WITH KEM BOND HS, SSOWZ4	FOLLOWING ULTIMATE COMPRESSIVE STRENGTH AT AGE OF 28 DAYS: LOCATION STRENGTH WT. SLUMP ADMIXTURE	
PRECEDENCE. 14. THE CONTRACTOR SHALL VERIFY, COORDINATE, AND PROVIDE ALL		ALUMINUM & COPPER PRIMER – DTM WASH PRIMER, B71Y1 TOPCOAT – 2 COATS COROTHANE II POLYURETHANE B65W200/B60V2	A. SLAB&FOOTING 2500psi 150pcf 4" NONE	
NECESSARY BLOCKING, BACKING, FRAMING, HANGARS OR OTHER SUPPORTS FOR ALL ITEMS REQUIRING THE SAME. 15. THE CONTRACTOR AND ALL SUBCONTRACTORS SHALL GIVE ALL NOTICES AND SHALL COMPLY WITH ALL APPLICABLE LOCAL CODES, REGULATIONS, LAWS		CONCRETE MASONRY PRIMER – PRO MAR EXTERIOR BLOCK FILLER TOPCOAT – 2 COATS A-100 LATEX HOUSE & TRIM, SHEEN TO MATCH	 INSPECTION: CONCRETE WITH SPECIFIED STRENGTH GREATER THAN 2500psi SHALL BE CONTINUOUSLY INSPECTED DURING PLACEMENT BY A DEPUTY INSPECTOR EMPLOYED BY A TESTING LABORATORY APPROVED BY THE BUILDING DEPT. 	
AND ORDINANCES AS WELL AS STATE DEPARTMENT OF INDUSTRIAL REGULATIONS AND DIVISION OF INDUSTRIAL SAFETY (OSHA) REQUIREMENTS.		CONCRETE STUCCO(EXISTING) 2 COATS A-100 LATEX HOUSE & TRIM, SHEEN TO MATCH	 REBAR GRADES: REINFORCING STEEL SHALL BE CLEAN PREFORMED BARS CONFORMING TO ASTM A615 AS FOLLOWS: 	
16. THE CONTRACTOR SHALL PROTECT THE PROPERTY OWNERS, AND VERIZON WIRELESS. PROPERTY FROM DANAGE WHICH MAY OCCUR DURING CONSTRUCTION. ANY DAMAGE TO NEW AND EXISTING FINISHES, CONSTRUCTION, STRUCTURE, LANDSCAPING, CURBS, STAIRS, OR EQUIPMENT, ETC. SHALL BE IMMEDIATELY REPARED OR REPLACED TO THE SATISFACTION		STUCCO PRIMER – PRO MAR MASONRY CONDITONER B-46-W21000 TOPCOAT – SUPERPAINT A-80 SERIES A-89 SATIN A-84 GLOSS	#4 & SMALLER BARSGRADE 40 #5 & LARGER BARSGRADE 60 ALL BARS AT CAISSON FOOTINGGRADE 60	
OF VERIZON WIRELESS., AND THE PROPERTY OWNER'S REPRESENTATIVE, AT THE EXPENSE OF THE CONTRACTOR. 17. THE CONTRACTOR SHALL BE RESPONSIBLE FOR, AND SHALL REPLACE OR REMEDY, ANY FAULTY, IMPROPER, OR INFERIOR MATERIALS OR		WOOD PRIMER - A-100 EXTERIOR ALKYD WOO9D PRIMER Y-24W20 TOPCOAT - 2 COATS A-100 LATEX HOUSE & TRIM, SHEEN TO MATCH ADJACENT SURFACES	 CEMENT: FOUNDATIONS & SLABS: TYPE V, LOW ALKALI, CONFORMING TO ASTM C-150. PIER/CAISSON FOOTINGS: TYPE V, LOW ALKALI, CONFORMING TO ASTM C-150. 	
WORKMANSHIP OR ANY DAMAGE WHICH SHALL APPEAR WITHIN ONE YEAR AFTER THE COMPLETION AND ACCEPTANCE OF THE WORK BY VERIZON WIRELESS. UNDER THIS CONTRACT.		GLU-LAM BEAMS PRIMER - A-100 EXTERIOR ALKYD WOOD PRIMER Y-24W20 TWO COATS SHOP APPLIED PER GLU-LAM MANUFACTURER'S SPECIFICATIONS TOPCOAT - SUPERPAINT A-80 SERIES A-89 SATIN A-84 GLOSS TWO COATS SHOP OR FIELD APPLIED AT CONTRACTOR'S OPTION	 AGGREGATE: USED IN THE CONCRETE SHALL CONFORM TO ASTM C-33. USE ONLY AGGREGATES KNOWN NOT TO CAUSE EXCESSIVE SHRINKAGE. THE MAXIMUM SIZE AGGREGATE IN CONCRETE WORK SHALL BE THE FOLLOWING: 	
18. IT SHALL BE THE RESPONSIBILITY OF THE GENERAL CONTRACTOR TO LOCATE ALL EXISTING UTILITIES, OR CONTACT AN OUTSIDE AGENCY TO LOCATE ALL EXISTING UTILITIES, WHETHER SHOWN HEREIN OR NOT, AND TO PROTECT THEM FROM DAMAGE. THE CONTRACTOR SHALL BEAR ALL		FIELD CUTS/DAMAGE(PRIOR TO PRIME & PAINT) FIRST & SECOND COAT - CUPRINOL CLEAR WOOD PRESERVATIVE #158-0356	A. FOUNDATIONS & SLABS 9" OR LESS: 3/4" GRAVEL B. PIER/CAISSON FOOTING: 1" GRAVEL.	
EXPENSES FOR THE REPAIR OR REPLACEMENT OF UTUITIES OR OTHER PROPERTY DAMAGED IN CONJUNCTION WITH THE EXECUTION OF WORK. 19. THE CONTRACTOR SHALL BE RESPONSIBLE FOR THE COMPLETE SECURITY OF THE PROJECT STE WHILE THE JOB IS IN PROGRESS AND UNTIL THE		ALL PENETRATIONS INTO FINISHED CLU-LAMS SHALL BE CAULKED WITH "SIKAFLEX" SEALANT STEEL TOUCH UP	 WATER: SHALL BE CLEAN AND FREE FROM DELETERIOUS AMOUNT OF ACIDS, ALKALIS, ORGANIC MATERIALS AND SHALL BE SUITABLE FOR HUMAN CONSUMPTION. 	
OF THE PROJECT SITE WHILE THE JOB IS IN PROGRESS AND UNTIL THE JOB IS COMPLETED AND ACCEPTED BY VERIZON WIRELESS.		STEEL THAT HAS BEEN WELDED, CUT OR SCRATCHED IN THE FIELD SHALL BE TOUCHED UP WITH COLD GALVANIZED PAINT		

NS

PARATION OF CONCRETE SHALL CONFORM TO ASTM IORE THAN 90 MINUTES SHALL ELAPSE BETWEEN ATCHING AND CONCRETE PLACEMENT UNLESS Y A TESTING AGENCY.

OF AGGREGATES: CONCRETE SHALL NOT BE FLOPPED INFORCING STEEL (AS IN WALLS, COLUMNS, CAISSON, XAPITALS) SO AS TO CAUSE SEGREGATION OF AGGREGATES. S, CHUTES, TRUNKS OF PUMP HOSE SO THAT THE FREE FALL OF CONCRETE SHALL NOT EXCEED 5 FT.

REINFORCING STEEL SHALL BE LAPPED A MINIMUM OF 30 ND SECURELY WIRED TOGETHER. SPLICES OF ADJACENT BARS SHALL BE STAGGERED WHEREVER POSSIBLE.

ANCE: MINIMUM COVERAGE FOR JOISTS, BEAMS, GIRDERS IS SHALL BE TO FACE OF STIRRUPS OR TIES. UNLESS NOTED, CONCRETE COVERAGE FOR REINFORCING BARS TO R SHALL BE AS FOLLOWS:

IN CONTACT WITH EARTH, UNFORMED 3' IN CONTACT WITH EARTH, UNFORMED IN CONTACT WITH EARTH, FORMED IERIOR FACE ERIOR FACE RAL SLABS RDERS & COLUMNS

1-1/2" 3/4" 3/4"

1-1/2"

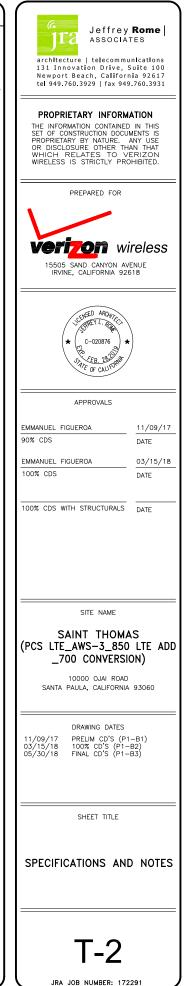
S: NO SLEEVES OR CHASES SHALL BE PLACED IN IS, WALLS AND COLUMNS, EXCEPT THOSE SHOWN ON THE IRACTOR SHALL OBTAIN PRIOR APPROVAL FOR S OF ANY ADDITIONAL SLEEVES OR CHASES. ALL RING IS NOT ALLOWED UNLESS PRIOR APPROVAL IS OM THE STRUCTURAL ENGINEER.

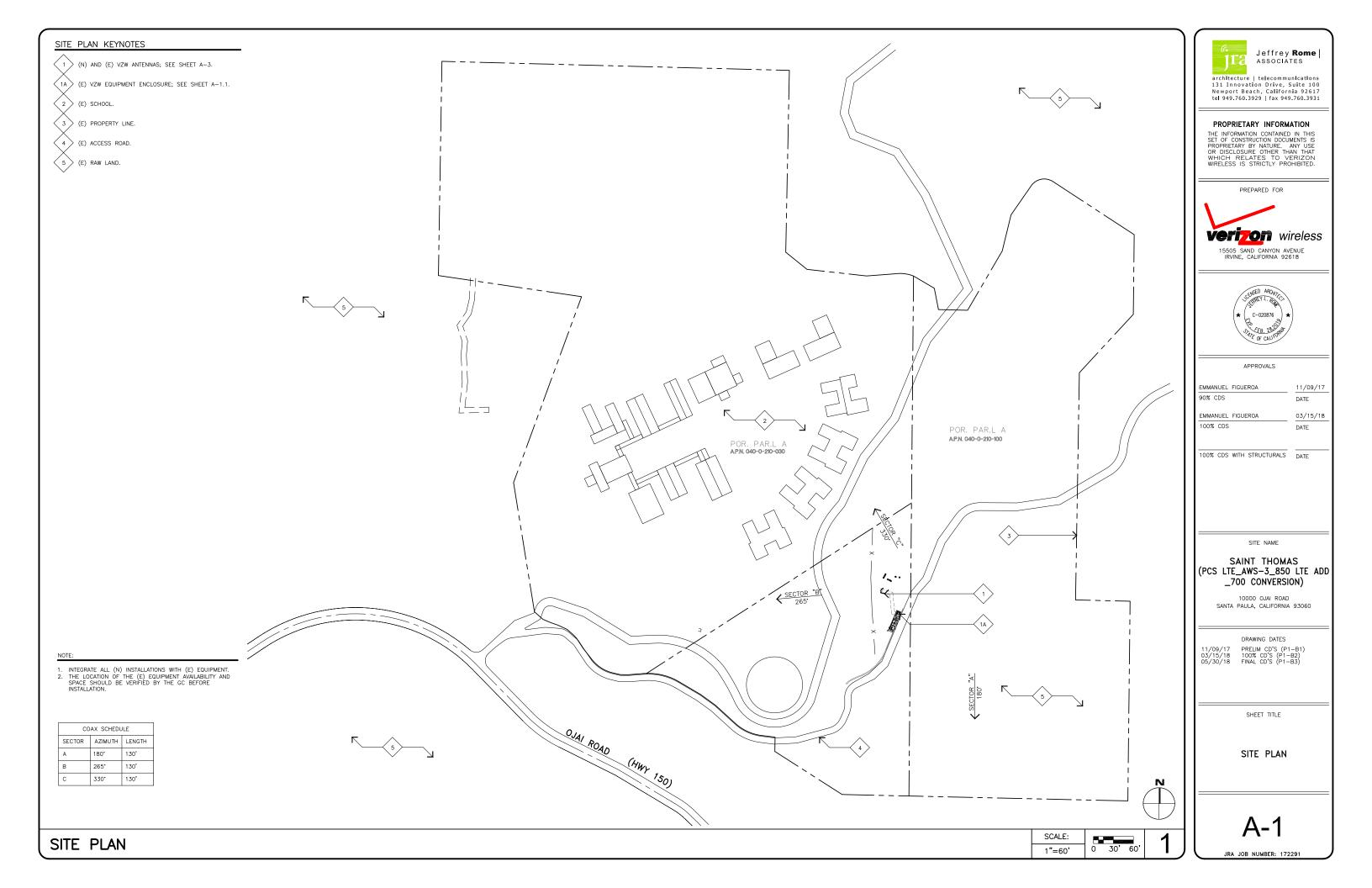
EMS: CONDUIT PLACED IN A CONCRETE SLAB SHALL OUTSIDE DIAMETER GREATER THAN 1/4 THE THICKNESS . CONDUIT SHALL NOT BE EMBEDDED IN A SLAB THAT N 3-1/2" THICK, UNLESS SLAB IS LOCALLY THICKENED. AR DISTANCE BETWEEN CONDUITS SHALL BE SIX INCHES.

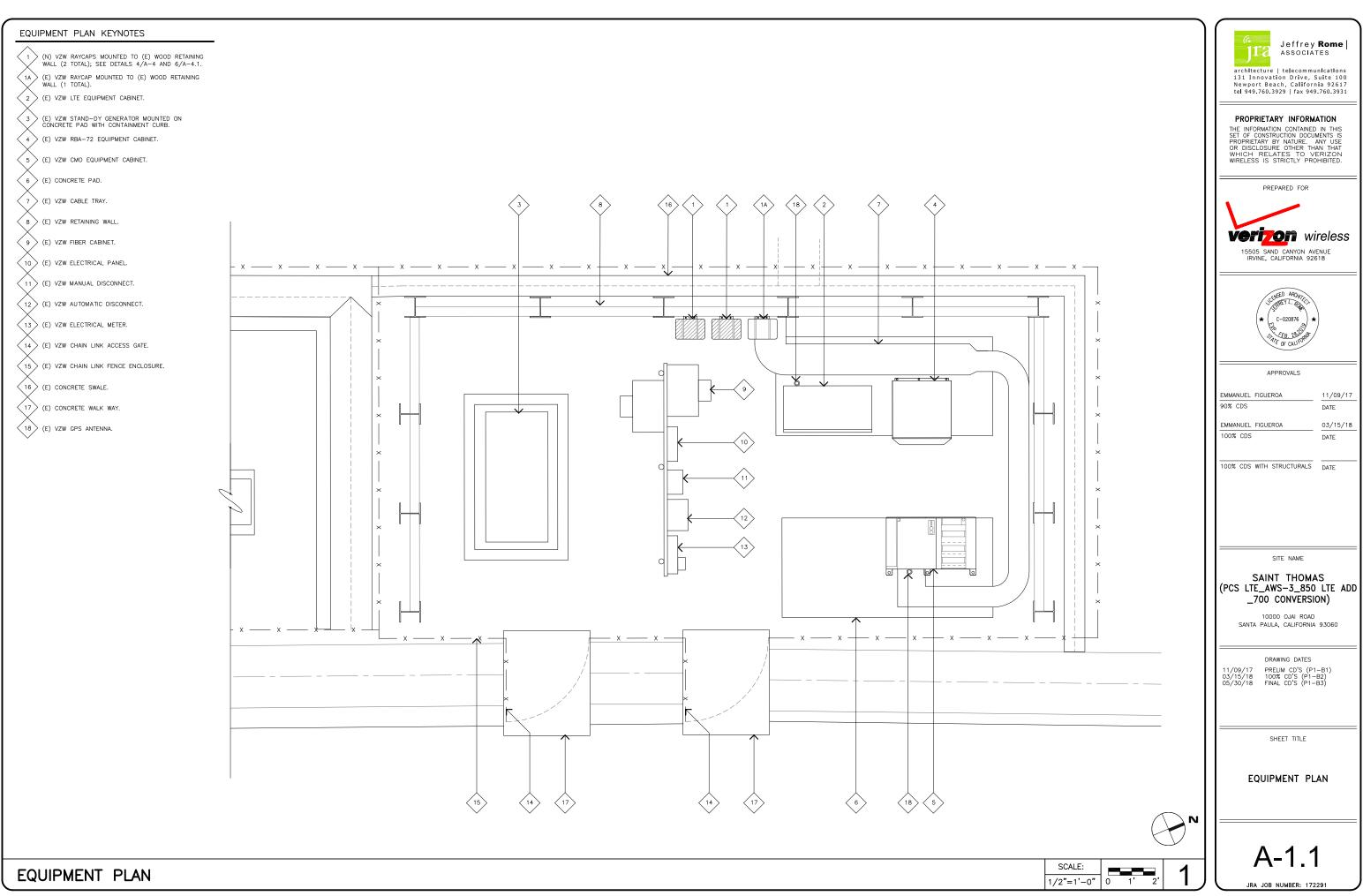
ALL ANCHOR BOLTS, REINFORCING STEEL, DOWELS, .,SHALL BE WELL SECURED IN POSITION PRIOR TO ICRETE. NO REPOSITIONING DURING CONCRETE POUR

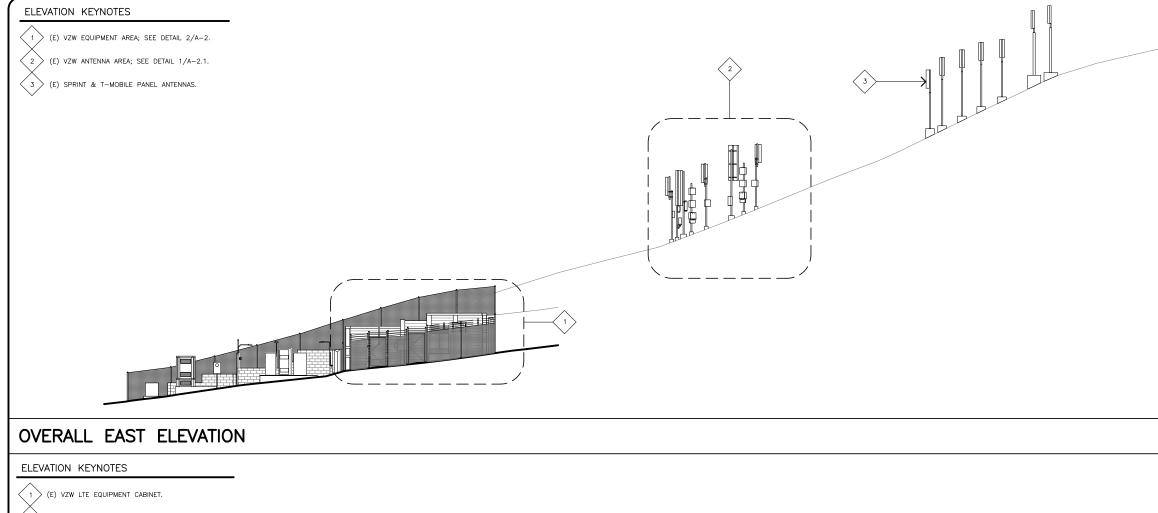
BS SHALL BE SPRAYED WITH A CURING COMPOUND AFTER FINISHING. CURING COMPOUNDS USED ON HERE TILE OR FLOOR COVERING IS TO BE BONDED CRETE SURFACE SHALL BE APPROVED BY THE TILE OVERING MANUFACTURER. KEEP SLAB WET FOR 7 DAY

DN: ALL CONCRETE SHALL BE VIBRATED AS IT IS D WITH ELECTRICALLY OPERATED VIBRATING EQUIPMENT.

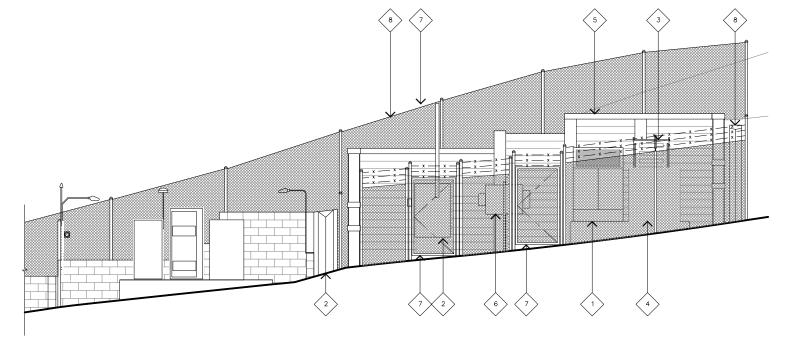







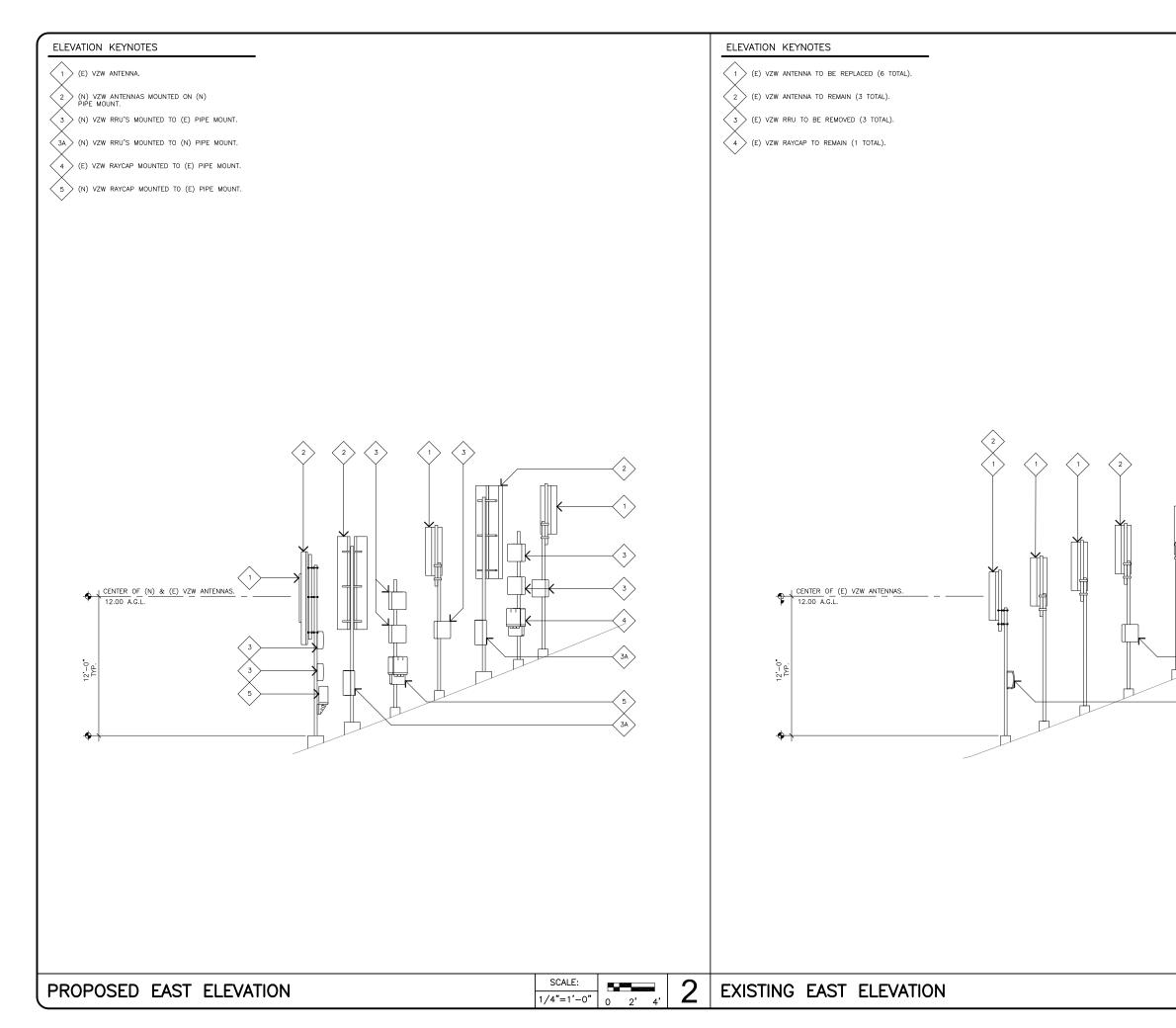


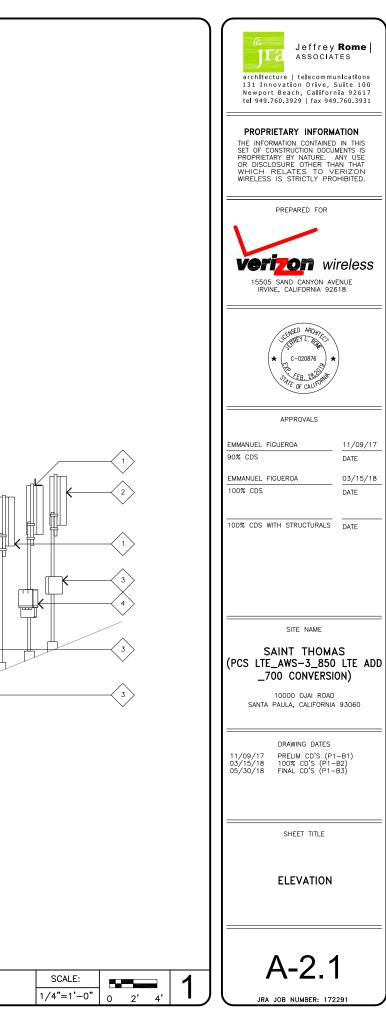
- 2 (E) VZW STAND-DY GENERATOR MOUNTED ON CONCRETE PAD WITH CONTAINMENT CURB.
- 3 (E) VZW RBA-72 EQUIPMENT CABINET.
- 4 (E) VZW CMO EQUIPMENT CABINET.
- (5) (E) VZW RETAINING WALL.
- 6 (E) VZW FIBER CABINET.
- 7) (E) VZW CHAIN LINK ACCESS GATE.
- 8 (E) CONCRETE SWALE.

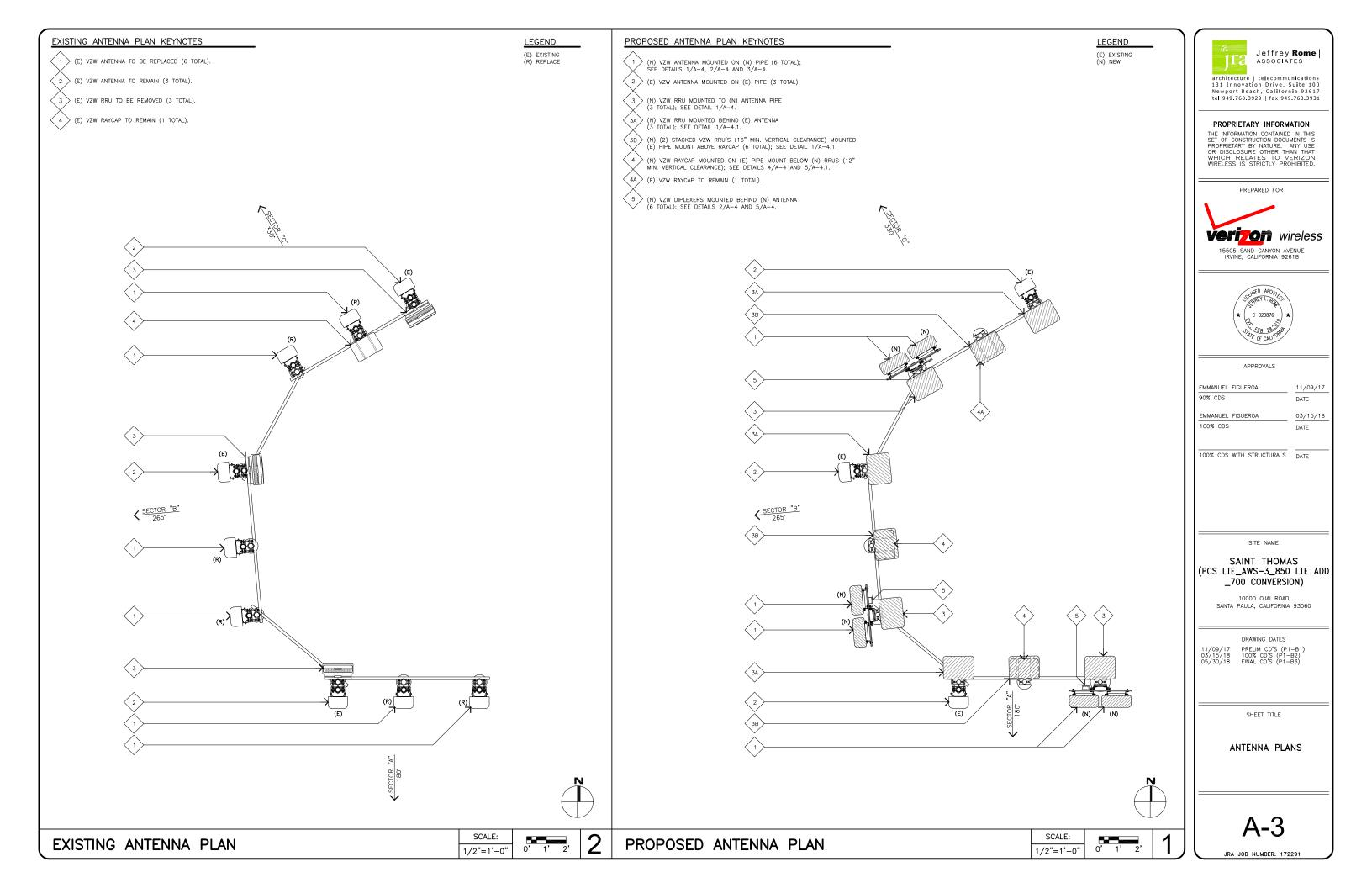


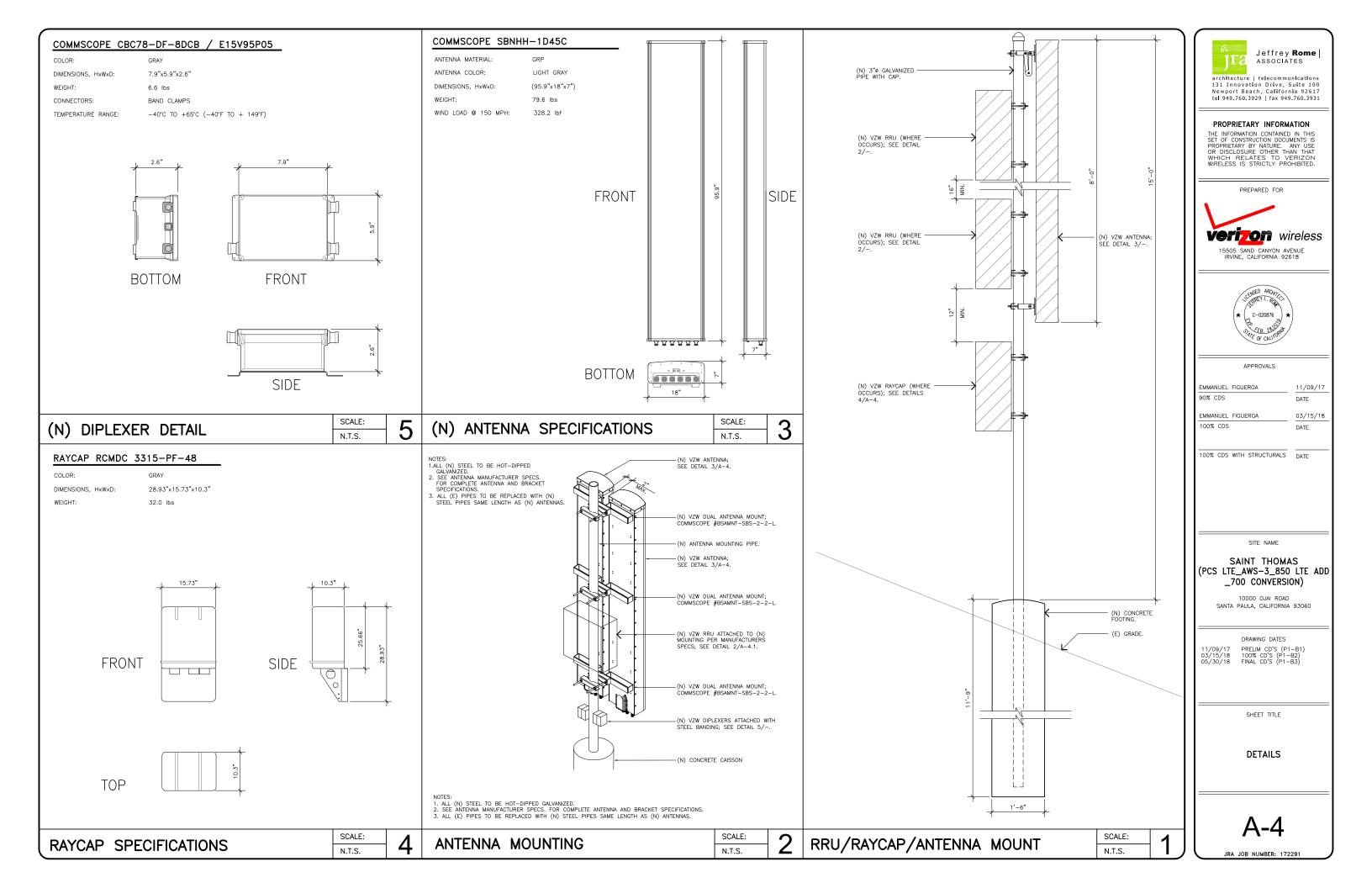
EAST EQUIPMENT ELEVATION

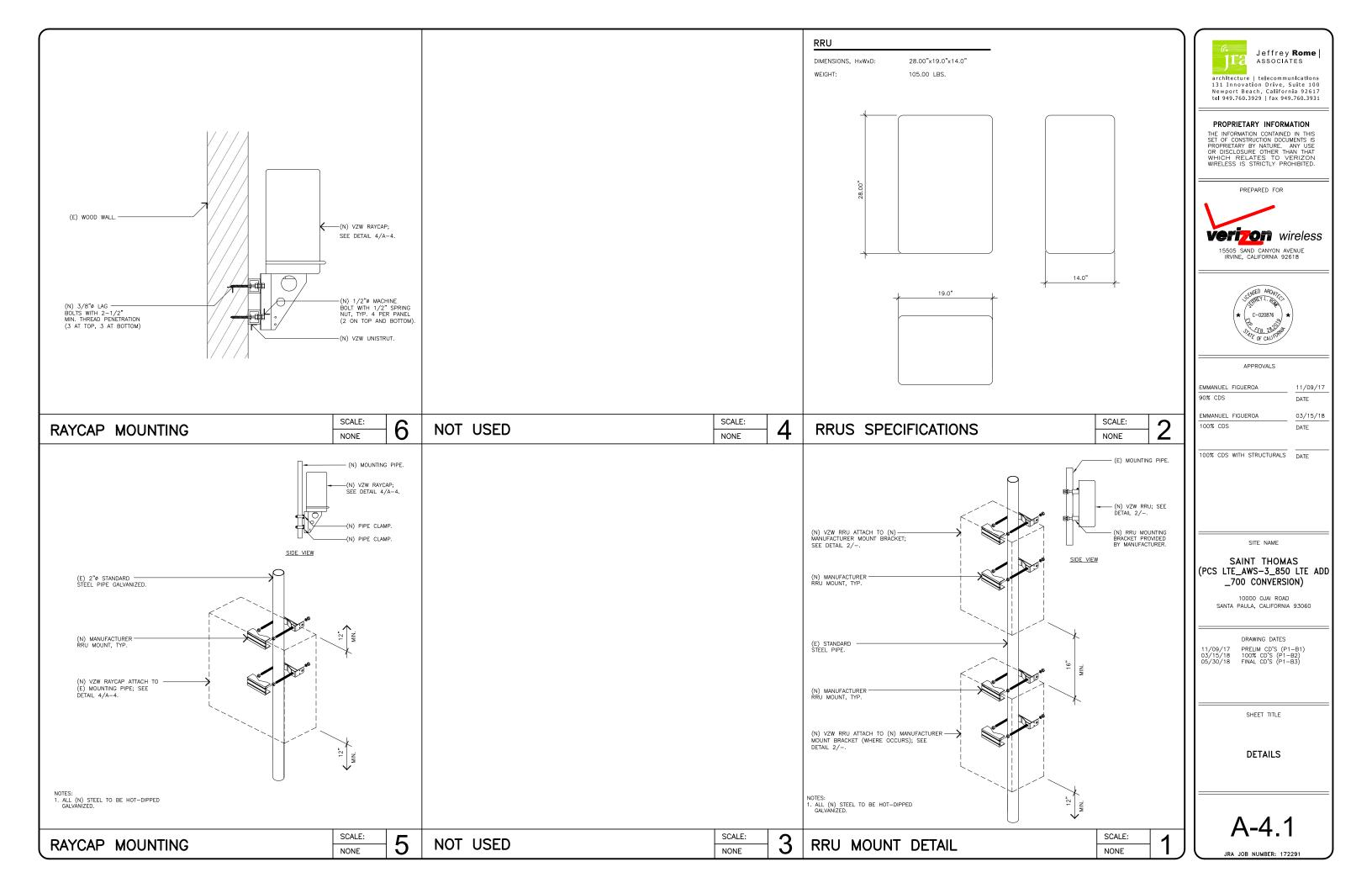


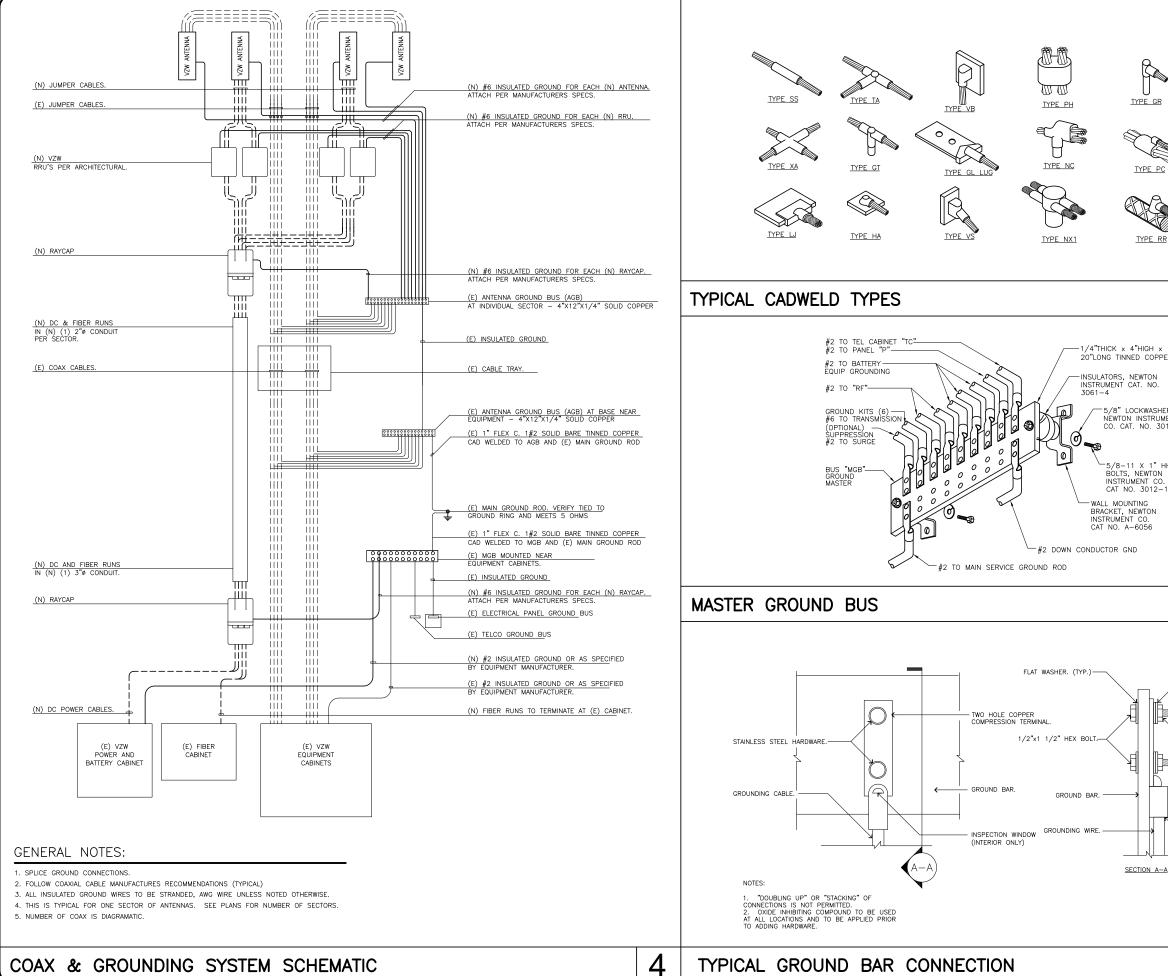












2		Jeffrey Rome ASSOCIATES architecture telecommunications 131 Innovation Drive, Suite 100 Newport Beach, California 92617 tel 949.760.3929 fax 949.760.3931
EC INPE PG		PROPRIETARY INFORMATION THE INFORMATION CONTAINED IN THIS SET OF CONSTRUCTION DOCUMENTS IS PROPRIETARY BY NATURE. ANY USE OR DISCLOSURE OTHER THAN THAT WHICH RELATES TO VERIZON WIRELESS IS STRICTLY PROHIBITED.
RR		PREPARED FOR Verticon wireless 15505 SAND CANYON AVENUE IRVINE, CALIFORNIA 92618
x PPER BUS	3	× CTUED ARCHIES (CUERTIC ARCHIES (C-020876) ★ M/C OF CAUTOR
N D. SHERS, RUMENT 3015-8 " HHCS		APPROVALS EMMANUEL FIGUEROA 11/09/17 90% CDS DATE EMMANUEL FIGUEROA 03/15/18
HILS ON 2–1		100% CDS DATE
SCALE: NONE	2	SAINT THOMAS (PCS LTE_AWS-3_850 LTE ADD
LOCKWASHER (TYP.).		
		05/30/18 FINAL CD'S (P1-B3)
EXPOSED BARE COPPER TO BE KEPT TO ABSOLUTE MINIMUM, NO INSULATION ALLOWED WITHIN THE COMPRESSION TERMINAL. (TYP.)		COAX & GROUNDING SYSTEM SCHEMATIC, GROUNDING DETAILS
	1	A-5

Page 1 of 13

EXHIBIT 3

CONDITIONS OF APPROVAL FOR VERIZON WIRELESS COMMUNICATION FACILITY CONDITIONAL USE PERMIT (CUP) CASE NO. PL20-0123

RESOURCE MANAGEMENT AGENCY (RMA) CONDITIONS

Planning Division

1. Project Description

This Conditional Use Permit (CUP) is based on and limited to compliance with the project description stated in this condition below, all exhibits of the Planning Director hearing on April 15, 2021, and conditions of approval set forth below. Together, these conditions and documents describe the "Project." Any changes in the Project must be reviewed and approved by the County in order to determine if the Project deviations conform to the Project as approved. Project deviations may require Planning Director approval for changes in the permit or further California Environmental Quality Act (CEQA) environmental review, or both. Any Project deviation that is implemented without requisite County review and approval(s) may constitute a violation of the conditions of this permit and applicable law.

The Project description is as follows:

The applicant requests that a CUP be granted to authorize the continued use, operation, and maintenance of a Wireless Communication Facility consisting of the following:

- Seven (7) 15-foot tall antenna support posts;
- Remove six (6) existing 4-foot tall antennas with six (6) new 8-foot tall antennas;
- Three (3) 4-foot tall panel antennas;
- Emergency backup generator;
- 604-square-foot fenced lease area.

The WCF will be unmanned, except for occasional periodic maintenance visits, and will operate 24 hours a day, 365 days per year. Access to the facility is available from Ojai Road, a public, paved road and up a private roadway. Water service is not required to operate or maintain the proposed project, and no exterior lighting or grading is proposed.

The development, use, and maintenance of the property, the size, shape, arrangement, and location of the structure, shall conform to the project description

County of Ventura Planning Director Hearing Case No PL20-0123 Exhibit 2 - Draft Conditions of Approval above and all approved County land use hearing exhibits in support of the Project and remaining conditions of approval below.

2. Site Maintenance

Purpose: To ensure that the project site is maintained in a neat and orderly manner so as not to create any hazardous conditions or unsightly conditions which are visible from outside of the project site.

Requirement: The Permittee shall maintain the Project site in a neat and orderly manner, and in compliance with the Project description set forth in Condition No. 1. Only equipment and/or materials which the Planning Director determines to substantially comply with the Project description shall be stored within the Project site during the life of the Project.

Documentation: The Permittee shall maintain the Project site in compliance with Condition No. 1 and the approved plans for the Project.

Timing: The Permittee shall maintain the Project site in a neat and orderly manner and in compliance with Condition No. 1 throughout the life of the Project.

Monitoring and Reporting: The County Building Inspector, Public Works Agency Grading Inspector, Fire Marshall, and/or Planning Division staff has the authority to conduct periodic site inspections to ensure the Permittee's ongoing compliance with this condition consistent with the requirements of § 8114-3 of the Ventura County Non-Coastal Zoning Ordinance.

3. CUP Modification

Prior to undertaking any operational or construction-related activity which is not expressly described in these conditions, the Permittee shall first contact the Planning Director to determine if the proposed activity requires a modification of this CUP. The Planning Director may, at the Planning Director's sole discretion, require the Permittee to file a written and/or mapped description of the proposed activity in order to determine if a CUP modification is required. If a CUP modification is required, the modification shall be subject to:

- The modification approval standards of the Ventura County Ordinance Code in effect at the time the modification application is acted on by the Planning Director; and,
- b. Environmental review, as required pursuant to the California Environmental Quality Act (CEQA; California Public Resources Code, §§ 21000-21178) and the State CEQA Guidelines (California Code of Regulations, Title 14, Chapter 3, §§ 15000-15387), as amended from time to time.

4. Construction Activities

Prior to any construction, the Permittee shall obtain a Zoning Clearance for Construction from the Planning Division, and a Building Permit from the Building and Safety Division.

5. Acceptance of Conditions and Schedule of Enforcement Responses

The Permittee's acceptance of this CUP and/or operations under this CUP shall constitute the Permittee's formal agreement to comply with all conditions of this CUP. Failure to abide by and comply with any condition for the granting of this CUP shall constitute grounds for enforcement action provided in the *Ventura County Non-Coastal Zoning Ordinance* (Article 14), which shall include, but is not limited to, the following:

- a. Public reporting of violations to the Planning Commission and/or Board of Supervisors;
- b. Suspension of the permitted land uses (Condition No. 1);
- c. Modification of the CUP conditions listed herein;
- d. Recordation of a "Notice of Noncompliance" on the deed to the subject property;
- e. The imposition of civil administrative penalties; and/or,
- f. Revocation of this CUP.

The Permittee is responsible for being aware of and complying with, the CUP conditions and all applicable federal, state, and local laws and regulations.

6. <u>Time Limits</u>

- a. Use Inauguration:
 - (1) The approval decision for this CUP becomes effective upon the expiration of the 10-day appeal period following the approval decision, or when any appeals of the decision are finally resolved. Once the approval decision becomes effective, the Permittee must obtain a Zoning Clearance for Use Inauguration in order to initiate the land uses set forth in Condition No. 1.
 - (2) This CUP shall expire and become null and void if the Permittee fails to obtain a Zoning Clearance for Use Inauguration within one year from the date the approval decision of this CUP becomes effective. The Planning Director may grant a one-year extension of time to the Permittee in order to obtain the Zoning Clearance for Use Inauguration if the Permittee can demonstrate to the satisfaction of the Planning Director that the Permittee has made a diligent effort to implement the Project, and the Permittee has requested the time extension in writing at least 30 days prior to the one-year expiration date.

- (3) Prior to the issuance of the Zoning Clearance for Use Inauguration, all fees and charges billed to that date by any County agency, as well as all fines, penalties, and sureties, must be paid in full. After issuance of the Zoning Clearance for Use Inauguration, any final billed processing fees must be paid within 30 days of the billing date or the County may revoke this CUP.
- b. <u>Permit Life or Operations Period</u>: This CUP will expire on TBD. The lack of additional notification of the expiration date provided by the County to the Permittee shall not constitute grounds to continue the uses that are authorized by this CUP after the CUP expiration date. The uses authorized by this CUP may continue after the CUP expiration date if:
 - The Permittee has filed a permit modification application pursuant to § 8111-6 of the Ventura County Non-Coastal Zoning Ordinance prior to TBD; and
 - (2) The County decision-maker grants the requested modification.

The uses authorized by this CUP may continue during processing of a timelyfiled modification application in accordance with § 8111-2.10 of the *Ventura County Non-Coastal Zoning Ordinance*.

7. <u>Documentation of Compliance with Other Agencies' Requirements Related to this</u> <u>CUP</u>

Purpose: To ensure compliance with and notification of federal, state, and/or local government regulatory agencies that have requirements that pertain to the Project (Condition No. 1, above) that is the subject of this CUP.

Requirement: Upon the request of the Planning Director, the Permittee shall provide the Planning Division with documentation (e.g., copies of permits or agreements from other agencies, which are required pursuant to a condition of this CUP) to verify that the Permittee has obtained or satisfied all applicable federal, state, and local entitlements and conditions that pertain to the project.

Documentation: The Permittee shall provide this documentation to the Planning Division in the form that is acceptable to the agency issuing the entitlement or clearance, to be included in the Planning Division Project file.

Timing: The documentation shall be submitted to the Planning Division prior to the issuance of the Zoning Clearance for Use Inauguration or as dictated by the respective agency.

Monitoring and Reporting: The Planning Division shall maintain the documentation provided by the Permittee in the respective project file. In the event that the federal, state, or local government regulatory agency prepares new documentation due to changes in the Project or the other agency's requirements, the Permittee shall submit the new documentation within 30 days of receipt of the documentation from the other agency.

 Notice of CUP Requirements and Retention of CUP Conditions On-Site Purpose: To ensure full and proper notice of these CUP conditions affecting the use of the subject property.

Requirement: Unless otherwise required by the Planning Director, the Permittee shall notify, in writing, the Property Owner(s) of record, contractors, and all other parties and vendors regularly dealing with the daily operation of the proposed activities, of the pertinent conditions of this CUP.

Documentation: The Permittee shall present to the Planning Division staff copies of the conditions, upon Planning Division staff's request.

Timing: Prior to issuance of a Zoning Clearance for Use Inauguration and throughout the life of the Project.

Monitoring and Reporting: The Planning Division has the authority to conduct periodic site inspections to ensure ongoing compliance with this condition consistent with the requirements of § 8114-3 of the *Ventura County Non-Coastal Zoning Ordinance*.

9. Recordation of Notice of Land Use Entitlement

Purpose: The Permittee shall record a "Notice of Land Use Entitlement" form and the conditions of this CUP with the deed for the subject property that notifies the current and future Property Owner(s) of the conditions of this CUP.

Requirement: The Property Owner shall sign, have notarized, and record with the Office of the County Recorder, a "Notice of Land Use Entitlement" form furnished by the Planning Division and the conditions of this CUP, with the deed of the property that is subject this CUP.

Documentation: Recorded "Notice of Land Use Entitlement" form and conditions of this CUP.

Timing: The Permittee shall record the "Notice of Land Use Entitlement" form and conditions of this CUP, prior to issuance of a Zoning Clearance for Use Inauguration.

Monitoring and Reporting: The Permittee shall return a copy of the recorded "Notice of Land Use Entitlement" form and conditions of this CUP to Planning Division staff to be included in the project file.

10. Financial Responsibility for Compliance Monitoring and Enforcement

- a. Cost Responsibilities: The Permittee shall bear the full costs of all County staff time, materials, and County-retained consultants associated with condition compliance review and monitoring, CEQA mitigation monitoring, other permit monitoring programs, and enforcement activities, actions, and processes conducted pursuant to the *Ventura County Non-Coastal Zoning Ordinance* (§ 8114-3) related to this CUP. Such condition compliance review, monitoring, and enforcement activities may include (but are not limited to): periodic site inspections; preparation, review, and approval of studies and reports; review of permit conditions and related records; enforcement hearings and processes; drafting and implementing compliance agreements; and attending to the modification, suspension, or revocation of permits. Costs will be billed at the rates set forth in the Planning Division or other applicable County Fee Schedule, and at the contract rates of County-retained consultants, in effect at the time the costs are incurred.
- b. Pursuant to the requirements of CUP LU10-0075, the Resource Management Agency created Condition Compliance Case No. CC12-0006 to cover the costs associated with condition compliance review, monitoring, and enforcement activities, and any duly-imposed civil administrative penalties, regarding LU10-0075. The Planning Division will continue to use Condition Compliance Case No. CC12-0006 to cover the costs associated with condition compliance review, monitoring, and enforcement activities described in subsection 10.a (above), and any duly-imposed civil administrative penalties regarding this CUP.

Within 10 calendar days of the effective date of the final decision approving this CUP, the Permittee shall submit a new, updated, and completed reimbursement agreement for Condition Compliance Case No. CC12-0006, in a form provided by the Planning Division, obligating the Permittee to pay all condition compliance review, monitoring, and enforcement costs, and any civil administrative penalties, subject to the Permittee's right to challenge all such charges and penalties prior to payment.

c. Billing Process: The Permittee shall pay all Planning Division invoices within 30 days of receipt thereof. Failure to pay an invoice shall subject the Permittee to late fees and charges set forth in the Planning Division Fee Schedule, and shall be grounds for suspension, modification, or revocation of this CUP. The

Permittee shall have the right to challenge any charge or penalty prior to payment.

11. Defense and Indemnification

- a. The Permittee shall defend, at the Permittee's sole expense with legal counsel acceptable to the County, against any and all claims, actions, or proceedings against the County, any other public agency with a governing body consisting of the members of the County Board of Supervisors, or any of their respective board members, officials, employees and agents (collectively, "Indemnified Parties") arising out of or in any way related to the County's issuance, administration, or enforcement of this CUP. The County shall promptly notify the Permittee of any such claim, action or proceeding and shall cooperate fully in the defense.
- b. The Permittee shall also indemnify and hold harmless the Indemnified Parties from and against any and all losses, damages, awards, fines, expenses, penalties, judgments, settlements, or liabilities of whatever nature, including but not limited to court costs and attorney fees (collectively, "Liabilities"), arising out of or in any way related to any claim, action or proceeding subject to subpart (a) above, regardless of how a court apportions any such Liabilities as between the Permittee, the County, and/or third parties.
- c. Except with respect to claims, actions, proceedings, and Liabilities resulting from an Indemnified Party's sole active negligence or intentional misconduct, the Permittee shall also indemnify, defend (at Permittee's sole expense with legal counsel acceptable to County), and hold harmless the Indemnified Parties from and against any and all claims, actions, proceedings, and Liabilities arising out of, or in any way related to, the construction, maintenance, land use, or operations conducted pursuant to this CUP, regardless of how a court apportions any such Liabilities as between the Permittee, the County, and/or third parties. The County shall promptly notify the Permittee of any such claim, action, or proceeding and shall cooperate fully in the defense.
- d. Neither the issuance of this CUP, nor compliance with the conditions hereof, shall relieve the Permittee from any responsibility otherwise imposed by law for damage to persons or property; nor shall the issuance of this CUP serve to impose any liability upon the Indemnified Parties for injury or damage to persons or property.

12. Invalidation of Condition(s)

If any of the conditions or limitations of this CUP are held to be invalid in whole or in part by a court of competent jurisdiction, that holding shall not invalidate any of the remaining CUP conditions or limitations. In the event that any condition imposing a

fee, exaction, dedication, or other mitigation measure is challenged by the Permittee in an action filed in a court of competent jurisdiction, or threatened to be filed therein, the Permittee shall be required to fully comply with this CUP, including without limitation, by remitting the fee, exaction, dedication, and/or by otherwise performing all mitigation measures being challenged. This CUP shall continue in full force unless, until, and only to the extent invalidated by a final, binding judgment issued in such action.

If a court of competent jurisdiction invalidates any condition in whole or in part, and the invalidation would change the findings, and/or the mitigation measures associated with the approval of this CUP, at the discretion of the Planning Director, the Planning Director may review the project and impose substitute feasible conditions/mitigation measures to adequately address the subject matter of the invalidated condition. The Planning Director shall make the determination of adequacy. If the Planning Director cannot identify substitute, feasible conditions/mitigation measures to replace the invalidated condition and cannot identify overriding considerations for any significant impacts that are not mitigated to a level of insignificance as a result of the invalidation of the condition, then this CUP may be revoked.

13. Consultant Review of Information and Consultant Work

The County and all other County permitting agencies for the Project have the option of referring any and all special studies that these conditions may require to an independent and qualified consultant for review and evaluation of issues beyond the expertise or resources of County staff.

Prior to the County engaging any independent consultants or contractors pursuant to the conditions of this CUP, the County shall confer in writing with the Permittee regarding the necessary work to be contracted, as well as the estimated costs of such work. Whenever feasible, the County will use the lowest responsible bidder or proposer. Any decisions made by County staff in reliance on consultant or contractor work may be appealed pursuant to the appeal procedures contained in the Ventura County Zoning Ordinance Code then in effect.

The Permittee may hire private consultants to conduct work required by the County, but only if the consultant and the consultant's proposed scope-of-work are first reviewed and approved by the County. The County retains the right to hire its own consultants to evaluate any work that the Permittee or a contractor of the Permittee undertakes. In accordance with Condition No. 10 above, if the County hires a consultant to review any work undertaken by the Permittee or hires a consultant to review the work undertaken by a contractor of the Permittee, the hiring of the consultant will be at the Permittee's expense.

14. <u>Relationship of CUP Conditions, Laws and Other Permits</u>

The Permittee shall implement the Project in compliance with all applicable requirements and enactments of federal, state, and local authorities. In the event of conflict between various requirements, the more restrictive requirements shall apply. In the event the Planning Director determines that any CUP condition contained herein is in conflict with any other CUP condition contained herein, when principles of law do not provide to the contrary, the CUP condition most protective of public health and safety and environmental resources shall prevail to the extent feasible.

No condition of this CUP for uses allowed by the Ventura County Ordinance Code shall be interpreted as permitting or requiring any violation of law, lawful rules, or regulations, or orders of an authorized governmental agency. Neither the approval of this CUP, nor compliance with the conditions of this CUP, shall relieve the Permittee from any responsibility otherwise imposed by law for damage to persons or property.

The Permittee shall obtain and maintain a business tax certificate for the operation of the wireless communications facility.

15. Contact Person

Purpose: To designate a person responsible for responding to complaints.

Requirement: The Permittee shall designate a contact person(s) to respond to complaints from citizens and the County which are related to the permitted uses of this CUP. The designated contact person shall be available, via telecommunication, 24 hours a day.

Documentation: The Permittee shall provide the Planning Director with the contact information (e.g., name and/or position title, address, business and cell phone numbers, and email addresses) of the Permittee's field agent who receives all orders, notices, and communications regarding matters of condition and code compliance at the Project site.

Timing: Prior to the issuance of a Zoning Clearance for Use Inauguration, the Permittee shall provide the Planning Division the contact information of the Permittee's agent(s) for the Project file. If the address or phone number of the Permittee's field agent(s) should change, or the responsibility is assigned to another person, the Permittee shall provide Planning Division staff with the new information in writing within three calendar days of the change in the Permittee's field agent.

Monitoring and Reporting: The Planning Division maintains the contact information provided by the Permittee in the Project file. The Planning Division has the authority to periodically confirm the contact information consistent with the requirements of § 8114-3 of the *Ventura County Non-Coastal Zoning Ordinance.*

16. <u>Resolution of Complaints</u>

The following process shall be used to resolve complaints related to the Project:

- a. The Permittee shall post the telephone number for the designated Contact Person as identified pursuant to Condition No. 15 in a visible location on the site. The Contact Person shall be available via telephone on a 24-hour basis. Persons with concerns about a use as it is occurring may directly contact the Contact Person;
- b. If County staff receives a written complaint about the Project, Planning Division staff may contact the Permittee's Contact Person or the Permittee to request information regarding the alleged violation; and,
- c. If, following a complaint investigation by County staff, a violation of Ventura County Code or a condition of this CUP is confirmed, County may initiate enforcement actions pursuant to § 8114-3 of the *Ventura County Non-Coastal Zoning Ordinance*.

17. Reporting of Major Incidents

Purpose: To ensure that the Planning Director is notified of major incidents associated with, or resulting from, the Project.

Requirement: The Permittee shall immediately notify the Planning Director by telephone, email, and/or voicemail of any incidents (e.g., fires, explosions, spills, landslides, or slope failures) that could pose a hazard to life or property inside or outside the CUP area.

Documentation: Upon request of any County agency, the Permittee shall provide a written report of any incident that shall include but is not limited to: a description of the facts of the incident; the corrective measures used, if any; and, the steps taken to prevent a recurrence of the incident.

Timing: The Permittee shall provide the written report to the requesting County agency and Planning Division within seven days of the request.

Monitoring and Reporting: The Planning Division maintains any documentation provided by the Permittee related to major incidents in the Project file.

18. Change of Permittee

Purpose: To ensure that the Planning Division is properly and promptly notified of any change of Permittee.

Requirement: The Permittee shall file, as an initial notice with the Planning Director, the name(s), address(es), telephone number(s), and email addresses of the new owner(s), lessee(s), operator(s) of the permitted uses, and the company officer(s).

Permittee shall provide the Planning Director with a final notice once the transfer of ownership and/or operational control has occurred.

Documentation: The initial notice must be submitted with the new Permittee's and Property Owner's contact information. The final notice of transfer must include the effective date and time of the transfer, and a letter signed by the new Property Owner(s), lessee(s), and/or operator(s) acknowledging and agreeing to comply with all conditions of this CUP.

Timing: The Permittee shall provide written notice to the Planning Director 10 calendar days prior to the change of ownership or change of Permittee. The Permittee shall provide the final notice to the Planning Director within 15 calendar days of the effective date of the transfer.

Monitoring and Reporting: The Planning Division shall maintain notices submitted by the Permittee in the project file and has the authority to periodically confirm the information consistent with the requirements of § 8114-3 of the *Ventura County Non-Coastal Zoning Ordinance*.

19. <u>Removal of Facility Upon Abandonment of Use or Expiration of Permit</u>

Purpose: In compliance with § 8111-2.8 and § 8111-8.1 of the *Ventura County Non-Coastal Zoning Ordinance* and in order to ensure that the use of the subject property remains compatible with existing and potential uses of other property within the general area, the communication facility shall be removed if this CUP expires or if the facility is abandoned.

Requirement: Upon the expiration of this CUP, or abandonment of the use of the communication facility, the Permittee shall:

- a. notify the County that the Permittee has discontinued the use of the facility;
- b. remove the facility and all appurtenant structures; and,
- c. restore the premises to the conditions existing prior to the issuance of the CUP, to the extent feasible, as determined by the Planning Director.

In the event that the Permittee fails to perform the required actions, the Property Owner shall be responsible for compliance with the requirements set forth in this condition. The facility shall be considered to be abandoned if it has not been in use for 12 continuous months.

Documentation: The Permittee shall provide photos of the site after restoration is completed to the Planning Division.

Timing: The Permittee shall complete the notification, removal, and restoration activities within 60 days of the expiration of this CUP, or abandonment of the use, unless the Planning Director grants (in writing) additional time.

Monitoring and Reporting: The Planning Division has the authority to conduct periodic site inspections to ensure compliance with this condition consistent with the requirements of § 8114-3 of the *Ventura County Non-Coastal Zoning Ordinance*.

20. Future Collocation of Wireless Communication Facilities and Equipment

Purpose: To reduce the number of communication facilities and minimize the potential environmental impacts associated with such facilities.

Requirement: The Permittee shall make the facility and site available to other telecommunication carriers, and, in good faith, accommodate all reasonable requests for collocation in the future, subject to the following parameters:

- a. the party seeking the collocation shall be responsible for all facility modifications, environmental review, mitigation measures, associated costs, and permit processing;
- b. the Permittee shall not be not be required to compromise the operational effectiveness of its facility or place its prior approval at risk;
- c. the Permittee shall make its facilities and site available for collocation on a non-discriminatory and equitable cost basis; and,
- d. the County retains the right to verify that the use of the Permittee's facilities and site conforms to County policies.

Documentation: Permittee shall demonstrate to the satisfaction of the Planning Director that the wireless communications tower associated with the subject facility is engineered in a manner that can accommodate supplementary antennas to collocate at least one additional telecommunication carrier.

Timing: Prior to the issuance of a Zoning Clearance for Use Inauguration, the Permittee shall submit evidence to the Planning Division that the facility is engineered to accommodate the collocation of at least one additional carrier.

Monitoring and Reporting: Prior to the issuance of a Certificate of Occupancy, Building and Safety inspectors and Planning Division staff have the authority to inspect the facility to confirm that it is constructed as approved.

FIRE DEPARTMENT CONDITIONS

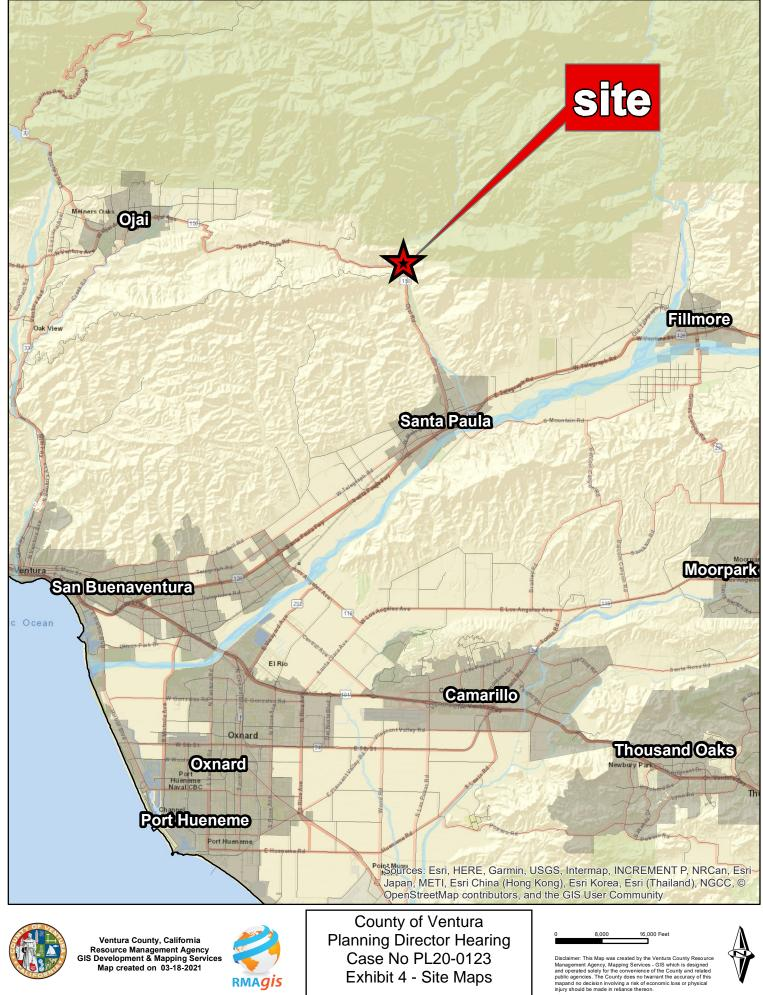
21. Fire Department Clearance: The Permittee shall obtain VCFPD Form #126

"Requirements for Construction" prior to obtaining a building permit for any new structures of additions to existing structures.

- 22. Post Address Numbers: Address numbers, a minimum of 10" high, shall be installed on the fence outside the facility facing the street. The numbers shall be of contrasting color to the background and shall be readily visible at night. Brass or gold-plated numbers shall not be used. Address numbers may be increased at the discretion of the VCFPD.
- 23. <u>Fire Code Permits</u>: Applicant and/or tenant shall obtain all applicable Fire Code permits prior to use of any system or item requiring a Fire Code permit. The applicant shall obtain a Fire Code permit, prior to use, if the stationary lead-acid battery system has a liquid capacity of more than 100 gallons or if any individual lead-acid batteries exceed 20 gallons each. A Fire Code Permit will be required for any propane or flammable/combustible liquids used/stored for emergency generator(s).
- 24. <u>Hazard Abatement</u>: All grass or brush exposing any structure(s) to fire hazards shall be cleared for a distance of 100 feet prior to construction of any structure and shall be maintained in accordance with VCFPD Ordinance.
- 25. <u>Access Road Gates</u>: Any gates to control vehicle access are to be located to allow a vehicle waiting for entrance to be completely off the intersecting roadway. A minimum clear open width of 20 feet shall be provided. If gates are to be locked, a Knox system shall be installed.
- 26. <u>Fire Extinguishers</u>: Fire extinguishers shall be installed in accordance with the Fire Code. The placement of extinguishers shall be subject to review by the Fire District.

ENVIRONMENTAL HEALTH CONDITIONS

27. <u>Compliance with Stormwater Development Construction Program</u>: The storage, handling, and disposal of any potentially hazardous material shall be in compliance with applicable state regulations.



ST THOMAS AQUINAS

040-0-210-03

RANCH



Ventura County,California Resource Management Agency GIS Development & Mapping Services Map Created on 03-18-2021 This aerial imagery is under the copyrights of Pictometry: DEC. 2019



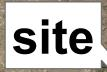
OJAI

County of Ventura Planning Director Hearing Aerial Photography PL20-0123





Agricultural AE-40 ac/HCWC



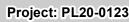
Open Space

ECU-Rural RA-160 ac/HCWC

OS-10 ac/HCWC

OS-160 ac/HCWC







APN: 040-0-210-03



Area Plans

Ceneral Plan Zoning





County of Ventura Planning Director Hearing General Plan & Zoning Map PL20-0123

AE-40 ac/HCWC AE-40 ac/HCWC

Agricultural OS-40 ac/HCWC

aimer: this map was created by the Ventura County Resource gement Agency Information Systems GIS, which is designed perrated solely for the convenience of the County and related c agencies. The County does not warrant the accuracy of this and no decision involving a risk of economic loss or physical should be made in reliance therein

