




Ventura County, California Resource Management Agency GIS Development & Mapping Services Map created on 03-22-2021

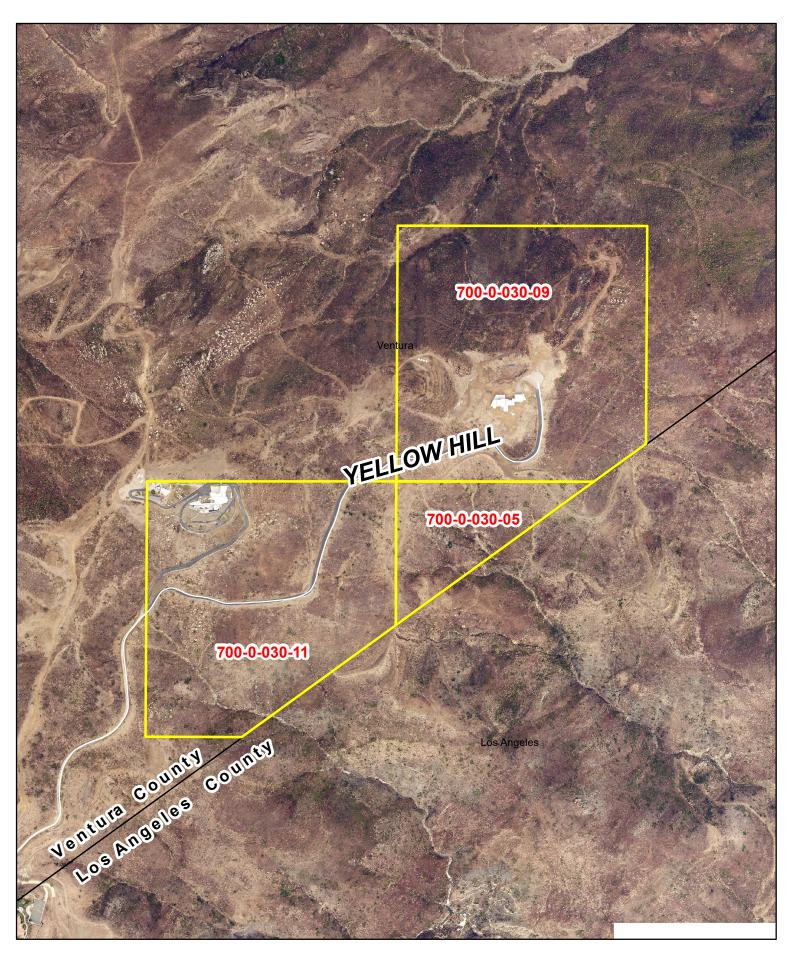


County of Ventura
Planning Director Hearing
PL17-0130
Exhibit 2 Maps



Disclaimer: This Map was created by the Ventura County Resource Management Agency, Mapping Services - GIS which is designed and operated solely for the convenience of the County and related public agencies. The County does no twarrant the accuracy of this mapand no decision involving a risk of economic bas or ptg. 4al injury should be made in reliance thereon.



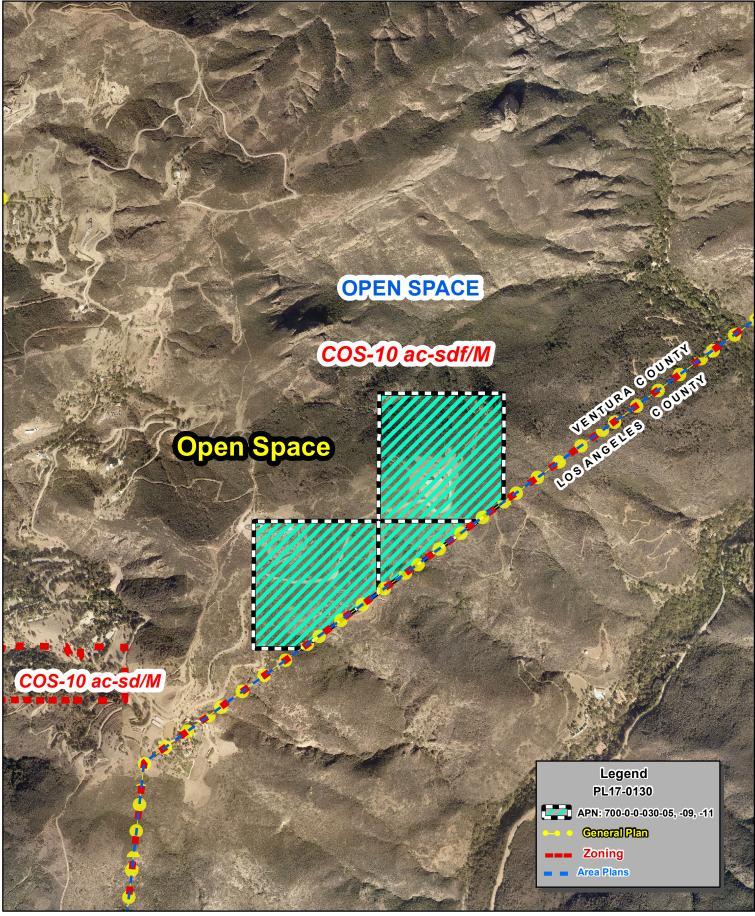














Ventura County, California Resource Management Agency S Development & Mapping Service Map Created on 03-22-2021 This aerial Imagery is under the copyrights of Pictometry Source: Pictometry, 2018

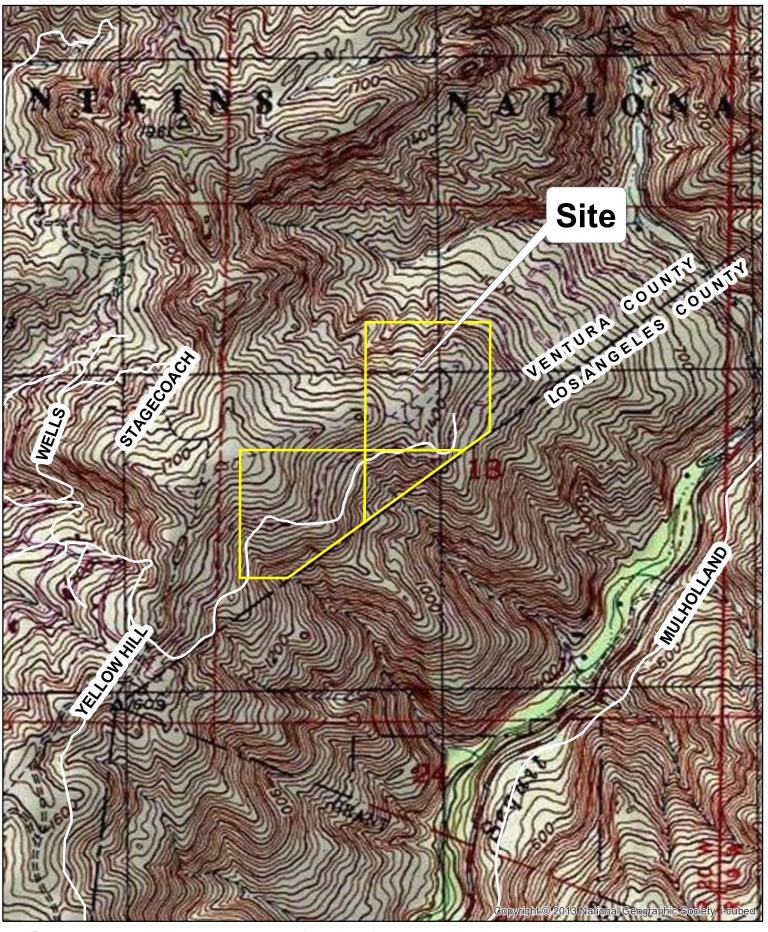


County of Ventura Planning Director Hearing PL17-0130 General Plan & Zoning Map



Disclaimer: This Map was created by the Ventura County Resource Management Agency, Mapping Services - GIS which is designed and operated solely for the convenience of the County and related upublic agencies. The County does no twarrant the accuracy of this mapand no decision involving a risk of economic loss or physical injury should be made in reliance thereon.







County of Ventura
Resource Management Agency
GIS Development & Mapping Services
Map created on 03-11-2021
Source: Triumfo Pass U.S.G.S.
7.5 Minutes Quadrangle
Contour Interval = 20 ft



County of Ventura Planning Director Hearing PL17-0130 Торо Мар

250 500 Feet



Disclaimer: This Map was created by the Ventura County Resource Management Agency, Mapping Services - GIS which is designed and operated solely for the convenience of the County and related public agencies. The County does no twarrant the accura 44 this mapand no decision involving a risk of economic loss or physical injury should be made in reliance thereon.

