



County of Ventura Planning Director Hearing Case No. PL18-0058 Exhibit 2 - Maps

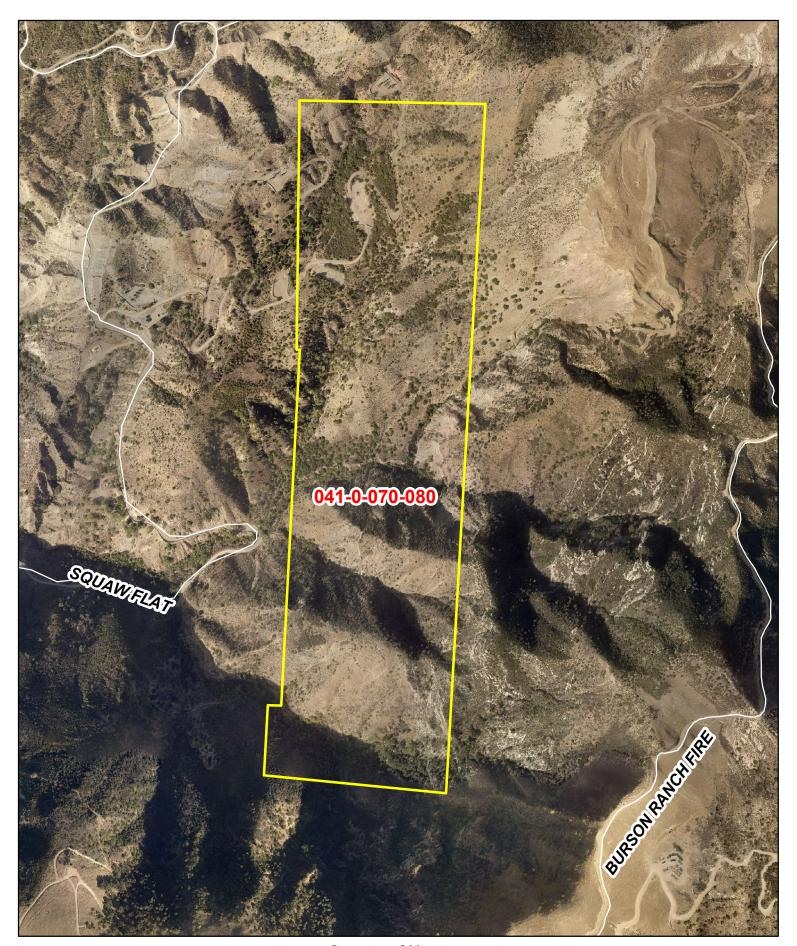
200 Feet was created "ency, Mapping Sei d solely for the conver-ties. The County of fecision into be m as created by the Ventura County Resou Mapping Services - GIS which is designe-the convenience of the County and relate ounty does no twarrant the accuracy of the relation of the county later of accounts later of the second

ving a risk of eco




icy of thi

ss or physica





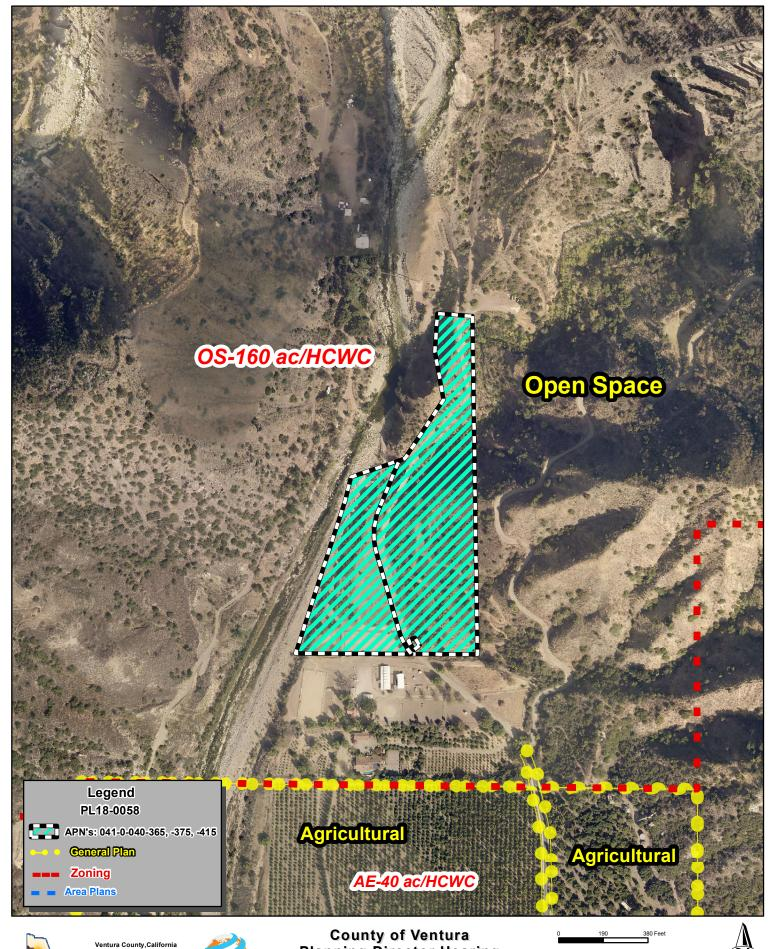




County of Ventura Planning Director Hearing PL18-0058 APN: 041-0-070-080 Aerial Photography

400 800 Feet isclaimer: This Map was created by the Vertura County Resource angement Agency; Mapping Services - GIS which is designed do perturbed solely for the convenience of the County and related blic agencies. The County does no warrant the accuracy of this apand no decision involving a risk of economic loss or physical ury should be med in relations thereon.



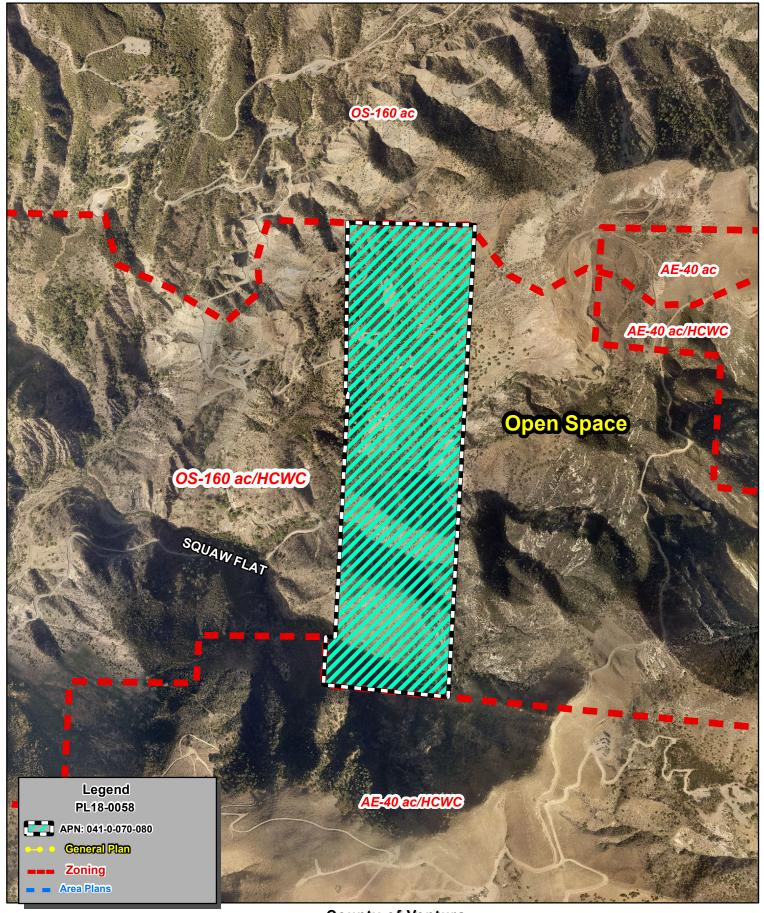


Ve Reso GIS Dev Ma This cc



County of Ventura Planning Director Hearing PL18-0058 General Plan & Zoning Map

0 190 380 Feet Disclaimer: This Map was created by the Ventura County Resourc Management Agency. Mapping Services - GIS which is designed and operated solely for the convenience of the County and related public agencies. The County does no warrant the accuracy of this mapand no decision involving a risk of economic loss or physical injury should be made in reliance thereon. V









County of Ventura Planning Director Hearing PL18-0058 APN: 041-0-070-080 General Plan & Zoning Map



Disclaimer: This Map was created by the Ventura County Resourc Management Agency, Mapping Services - GIS which is designed and operated solely for the convenience of the County and related public agencies. The County does no twarrant the accuracy of this mapand no decision involving a risk of economic loss or physical injury should be made in reliance thereon.



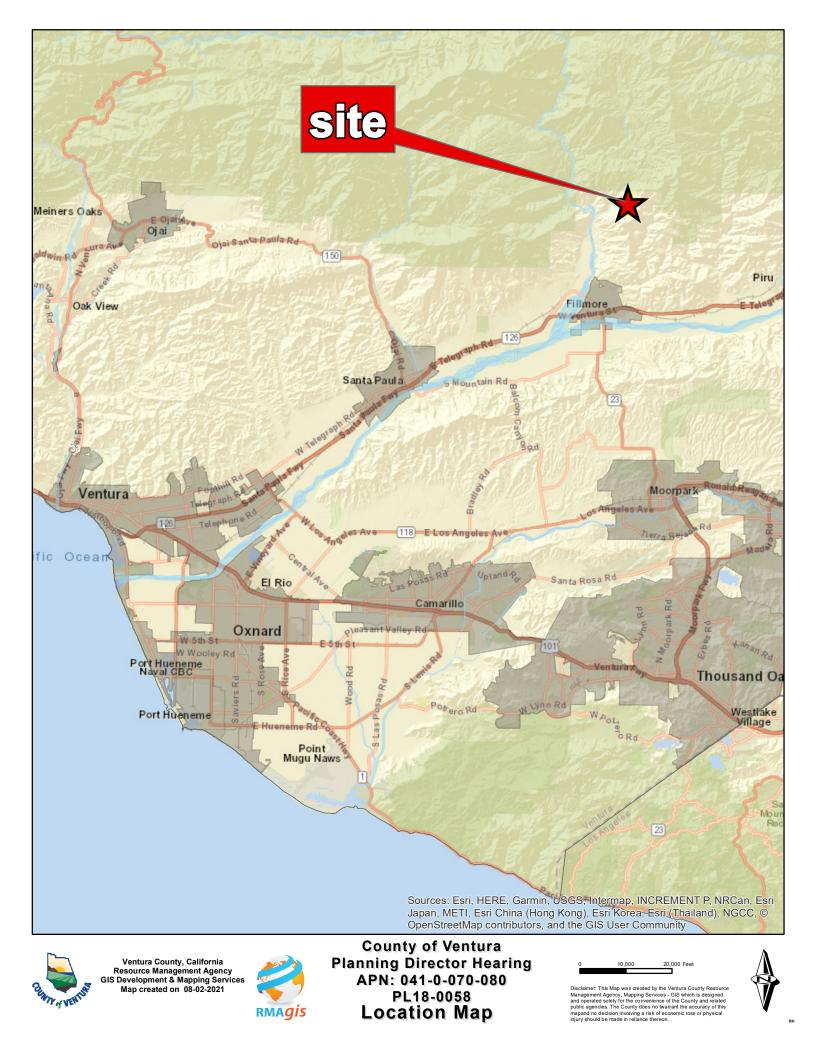


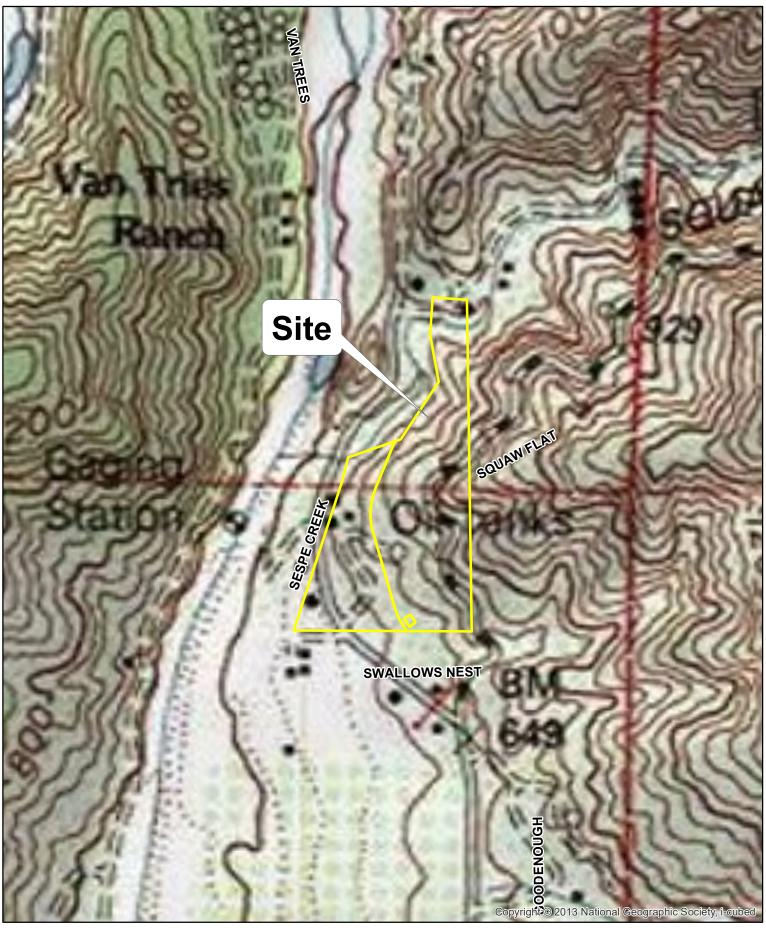
BEAN & VENT

RMA*gis*

PL18-0058 Disclamer: Thin Amagement A And operated s Disclamer: Thin Amagement A and operated s mapand no der injury should b

Disclaimer: This Map was created by the Ventura County Resourc Management Agency, Mapping Services - GIS which is designed and operated solely for the convenience of the County and related public agencies. The County does no twarrant the accuracy of this mapand no decision involving a risk of economic loss or physical injury should be made h reliance thereon.





BIN OF VENTUR

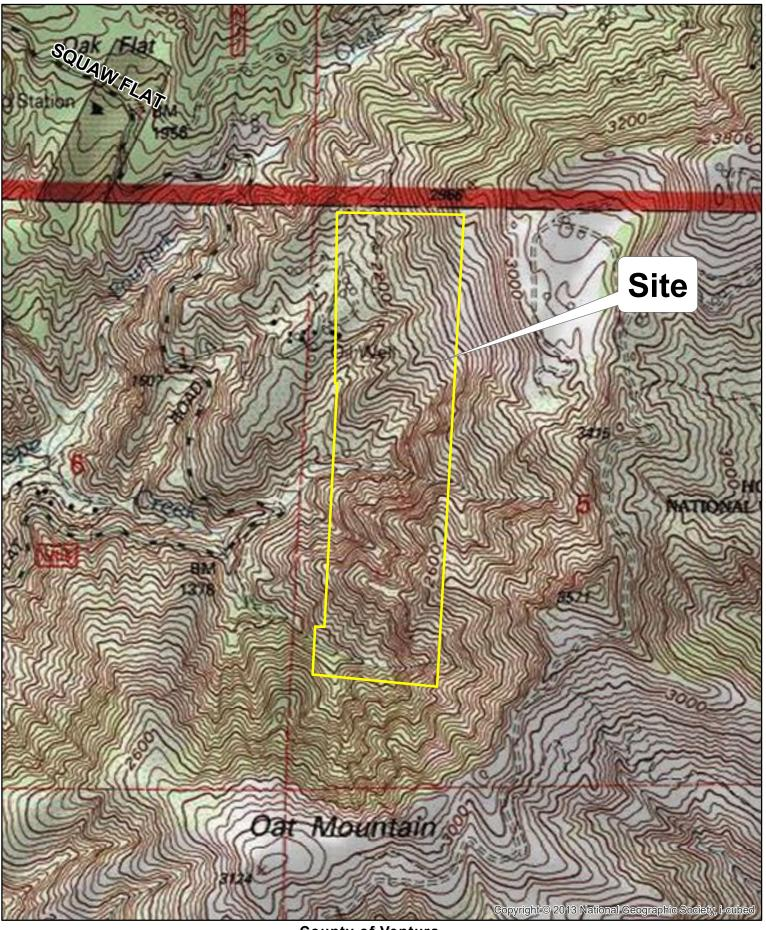


County of Ventura Planning Director Hearing PL18-0058 Topo Map

250 500 Feet

0

Disclaimer: This Map was created by the Ventura County Resource Management Agency, Mapping Services - GIS which is designed and operated solely for the convenience of the County and related public agencies. The County does no twarrant the accuracy of this mapand no decision involving a risk of economic loss or physical injury should be made in reliance thereon.







RMAGIS

County of Ventura Planning Director Hearing apn: 040-0-070-080 PL18-0058 Торо Мар

0 250 500 Feet



