



Ventura County, California Resource Management Agency IS Development & Mapping Services Map Created on 06-16-2022 This aerial imagery is under the copyrights of Pictometry Source: Pictometry, 2019

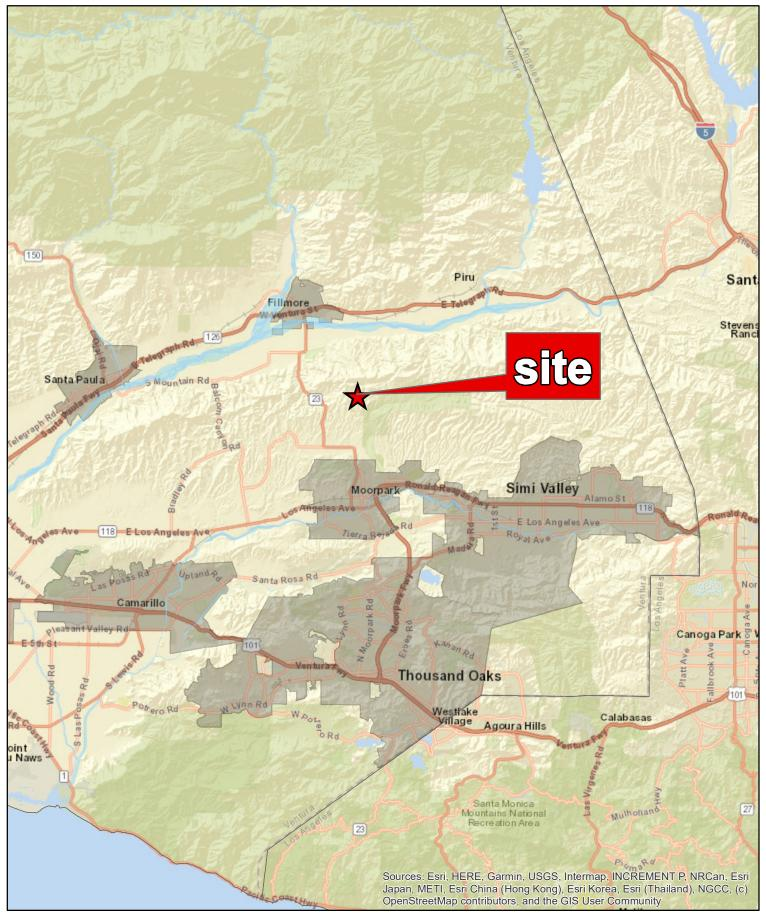


County of Ventura
Planning Director Hearing
Case No. PL21-0112
Exhibit 2 - Maps



Disclaimer: This Map was created by the Ventura County Resour Management Agency, Mapping Services - GIS which is designed and operated solely for the convenience of the County and related public agencies. The County does no twarrant the accuracy of this mapand no decision involving a risk of economic loss or physical injury should be made in reliance thereon.








Ventura County, California Resource Management Agency GIS Development & Mapping Services Map created on 06-16-2022

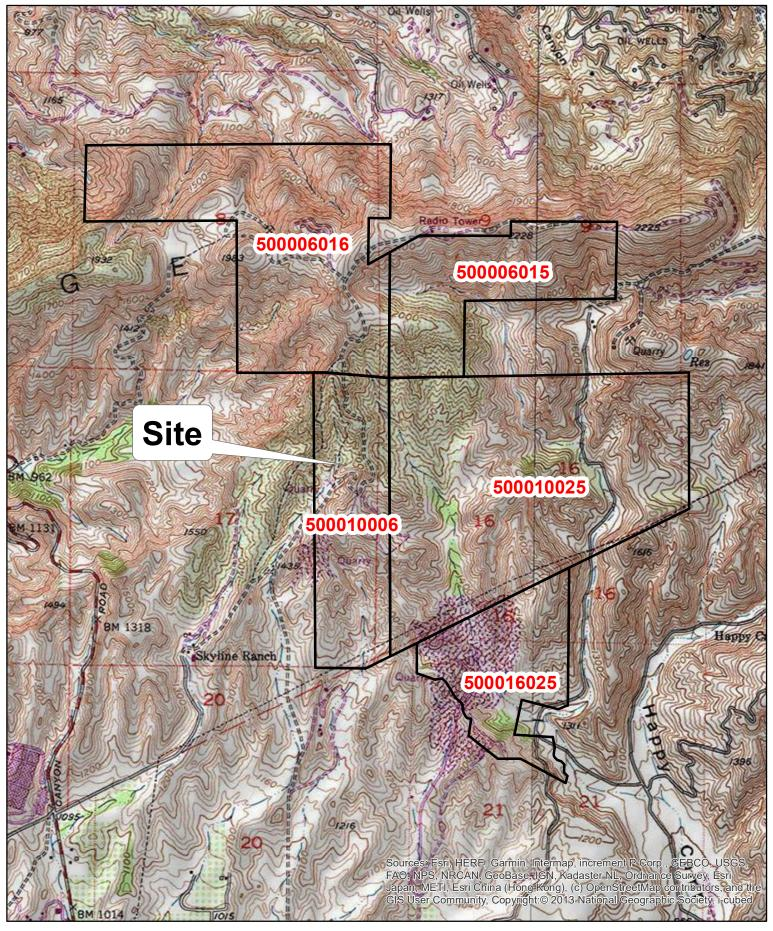


County of Ventura
Planning Director Hearing
PL21-0112
Location Map



Disclaimer: This Map was created by the Ventura County Resourc Management Agency, Mapping Services - GIS which is designed and operated solely for the convenience of the County and related public agencies. The County does no twarrant the accuracy of this mapand no decision involving a risk of economic loss or physical injury should be made in reliance thereon.







County of Ventura Resource Management Agency GIS Development & Mapping Services Map created on 06-16-2022 Source: Pitas Point U.S.G.S. 7.5 Minutes Quadrangle Contour Interval = 20 ft

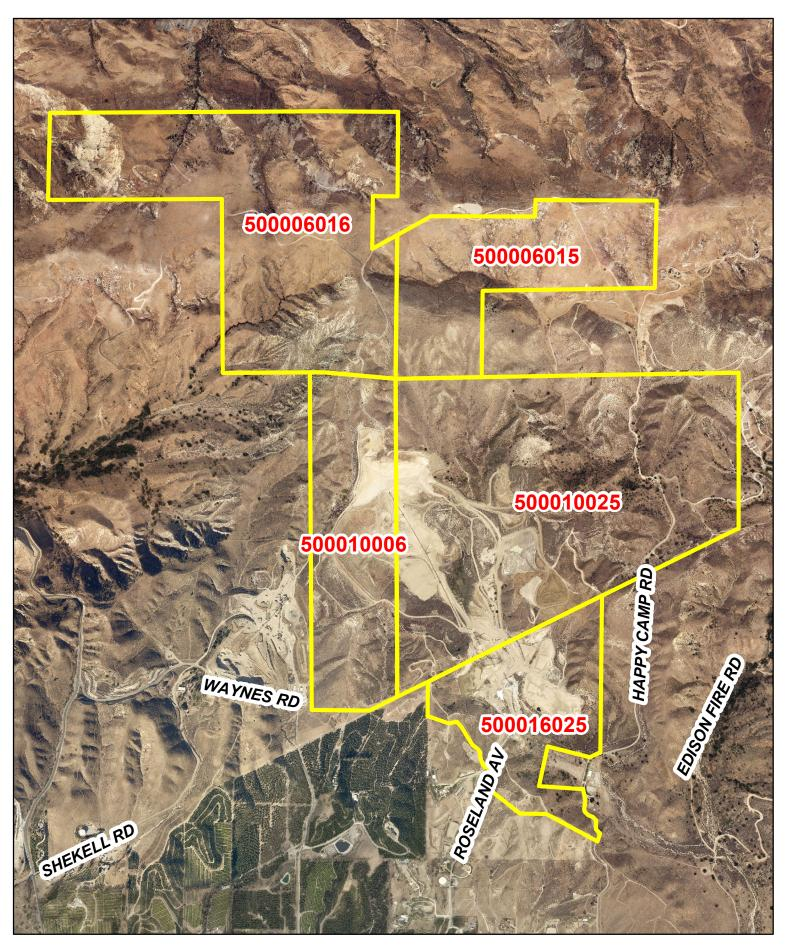


County of Ventura
Planning Director Hearing
PL21-0112
Topo Map

1,000 2,000 Feet

Disclaimer: This Map was created by the Ventura County Resource Management Agency, Mapping Services - GIS which is designed and operated solely for the convenience of the County and related public agencies. The County does no twarrant the accuracy of this mapand no decision involving a risk of economic loss or physical injury should be made in reliance thereon.











Aerial Photography

