### Planning Director Staff Report Hearing on July 28, 2022



### County of Ventura · Resource Management Agency

800 S. Victoria Avenue, Ventura, CA 93009 • (805) 654-2478 • www.vcrma.org/divisions/planning

#### "LA CONCHITA" WIRELESS COMMUNICATION FACILITY (WCF), CONDITIONAL USE PERMIT (CUP), CASE NO. PL21-0029

#### A. PROJECT INFORMATION

- 1. Request: The applicant requests approval of a Minor Modification to Conditional Use Permit (CUP) 5152 for the continued operation of an existing Wireless Communication Facility (WCF) for a 10-year period. (Case No. PL21-0029).
- **2. Applicant:** Verizon Wireless c/o John Merritt, 630 Quintana Road, #321, Morro Bay, CA 93442.
- **3. Property Owner:** RC-W Coastal Properties, LLC, 3911 Ne Belvoir Pl., Seattle, 98105
- **5. Decision-Making Authority:** Pursuant to the Ventura County Coastal Zoning Ordinance (CZO) (Section 8174-5 and Section 8181-3), the Planning Director is the decision-maker for the requested CUP.
- **6. Project Site Size, Location, and Parcel Number:** The 5.34-acre project site is located at 7251 Pacific Coast Highway, in the unincorporated area of Ventura County. The Tax Assessor's parcel number for the parcel that constitute the project site is 060-0-010-090 (Exhibit 2).

#### 7. Project Site Land Use and Zoning Designations (Exhibit 2):

- a. Countywide General Plan Land Use Map Designation: Open Space
- b. Coastal Area Plan Land Use Map Designation: Agriculture
- c. <u>Zoning Designation</u>: COS-10 ac-sdf (Coastal Open Space, 10-acre minimum lot area-Slope/Density Formula)

8. Adjacent Zoning and Land Uses/Development (Exhibit 2):

Location in Relation to the Project Site	Zoning	Land Uses/Development		
North	CM-10 ac (Coastal Industrial. 10-acre minimum) COS-10 ac-sdf	Water Treatment Facility		
East	COS-10 ac-sdf	Agriculture/Avocado Orchard		

Location in Relation to the Project Site	Zoning	Land Uses/Development
South	COS-10 ac-sdf	Pacific Railroad and US Highway 101
West	COS-10 ac-sdf	Pacific Railroad

**9. History:** In 2000, the Planning Commission approved CUP 5152 for the construction of a new stealth WCF, located in a 900-square-foot lease area on the 5.34-acre property site known as APN 060-0-010-090. The subject WCF consisted of a 39-foot-tall slimline pole with four (4) 4-foot-long x 8-inches-wide panel antennae, each containing one transmitting and one receiving antenna, and a 230-square-foot equipment cabinet at ten (10) feet in height. The slimline pole was painted brown to match surrounding utility poles.

In 2009, the Planning Department approved a Site Plan Adjustment (LU08-0124) for the construction of the following:

- 1. One (1) 30 Kw liquid petroleum gas powered emergency generator on a 28-square-foot concrete pad.
- 2. A 499-gallon LPG tank on a 45-square-foot concrete slab.
- 3. One (1) 6-foot masonry wall.

In 2010, the Planning Director approved a Minor Modification (LU10-0121) for an extension of CUP 5152 for an additional 10-years.

In 2021, the subject CUP application (PL21-0029) was submitted to the County. After receiving additional information, it was deemed complete for processing on June 2, 2022.

- **10.Project Description:** The applicant requests that CUP 5152 be modified to authorize the continued use, operation, and maintenance of an existing stealth WCF for an additional 10-year period. The WCF consists of a 39-foot-high slimline pole with four (4) 4-foot-long x 8-inches-wide panel antennae. The WCF also consist of:
  - One (1) 230-square-foot equipment cabinet at ten (10) feet in height;
  - One (1) 30 Kw liquid petroleum gas powered emergency generator on a 28-square-foot concrete pad;
  - o One (1) 499-gallon LPG tank on a 45-square-foot concrete slab; and
  - One (1) 6-foot masonry wall.

The WCF would be unmanned and automated, except for occasional periodic maintenance visits that would occur once per month. The WCF would operate 24 hours per day. Water service is not required to operate or maintain the proposed project, and no exterior lighting or grading is proposed. There are no proposed operational or physical changes to the existing WCF. (Exhibit 3).

#### B. CALIFORNIA ENVIRONMENTAL QUALITY ACT (CEQA) COMPLIANCE

Pursuant to CEQA (Public Resources Code Section 21000) and the CEQA Guidelines (Title 14, California Code or Regulations, Division 6, Chapter 3, Section 15000 et seq.), the proposed project is subject to environmental review.

The State Legislature through the Secretary for Resources has found that certain classes of projects are exempt from CEQA environmental impact review because they do not have a significant effect on the environment. These projects are declared to be categorically exempt from the requirement for the preparation of environmental impact documents. The proposed project would include the continued use, operation, and maintenance of an existing WCF. The proposed project qualifies for Class I Categorical Exemption pursuant to Section 15301 (Existing Facilities) of the CEQA Guidelines. Therefore, no further environmental review is required.

Therefore, the project is categorically exempt pursuant to Section 15301 of the CEQA Guidelines.

#### C. CONSISTENCY WITH THE COASTAL AREA PLAN

The proposed project has been analyzed and determined to be consistent with all applicable Coastal Area Plan policies. A consistency analysis which evaluates the project's consistency with the policies of the Coastal Area Plan is included as Exhibit 4 of this staff report.

#### D. ZONING ORDINANCE COMPLIANCE

The proposed project is subject to the requirements of the Ventura County CZO.

Pursuant to the requirements of the Ventura County CZO (Section 8174-5), the proposed use is allowed in the COS zone district with the granting of a CUP. Upon the granting of the CUP, the proposed project would comply with this requirement.

The proposed WCF is subject to the special use standards of the Ventura County CZO (Section 8175-5.20). Table 1 lists the applicable special use standards and a description of whether the proposed project complies with the special use standards.

Special Use Standard	Complies?
To minimize visual impacts, the following standards shall  1. Any facility that is 50 feet or less in height shall be designed as a stealth facility;	proposing any modifications apply: and the height of the existing
Whenever technically feasible, any facility that is feet in height shall be designed as a stealth facility.	

Table 1 – Special Use Standards Consistency Analysis  Special Use Standard  Complies?						
3	Any facility that exceeds 80 feet in height shall be defined	Compiles:				
0.	as a non-stealth facility but shall utilize all feasible					
	concealment techniques in facility design.					
	conceannent techniques in facility design.					
Section	n 8175-5.20.3 (c.), Making Wireless Communication	Yes, the project is an existing				
Faciliti	es Compatible with the Existing Setting:	39-foot-tall stealth slimline pole.				
		The facility is designed to blend				
	s communication facilities shall be located and designed to	in with the existing structures				
be com	patible with the existing setting as follows:	and setting. The project would				
		not interfere with public access				
1.	Location: To the maximum extent feasible, facilities shall be	to and along the coast.				
	located in areas where existing topography, vegetation,					
	buildings, or structures effectively screen and/or					
	camouflage the proposed facility.					
2	Facility Design: Facilities shall be designed (i.e. size,					
۷.	shape, color, and materials) to blend in with the existing					
	topography, vegetation, buildings, and structures on the					
	project site as well as its existing setting to the maximum					
	extent feasible.					
	ONOTE TOUSING.					
3.	Interference with Access and Transportation: Facilities shall					
	not interfere with public access to and along the coast, and					
	shall not alter any method of transportation, conflict with					
	requirements of the Americans with Disabilities Act, block					
	or reduce coastal access, or obstruct clear line-of sight					
	triangles within the public right-of-way.					
1	Military Compatibility: Facilities should be sited and					
4.	designed for compatibility with military security					
	requirements and frequency spectrum needs to avoid					
	interference with military operations.					
	interference with military operations.					
Section	n 8175-5.20.3 (e), Preferred Locations:	Yes, the project is in close				
The fell	lowing sites are defined as "professed" leastings.	proximity to another existing				
The Ion	lowing sites are defined as "preferred" locations:	telephone poles and an oil and gas production facility. The				
1	Collocated on an existing wireless communication facility	clustered facilities would be				
٠.	with adequate height and structure to accommodate	more protective of coastal				
	additional wireless communication facilities (see Sec.	resources when compared to a				
	8175-5.20.6), with the exception of locations where a	non-clustered facility				
	collocated facility would degrade the visual quality of the	configuration.				
	area.	comigaration.				
2.	Flush-mounted on an existing structure, pole, or building					
	when located in the COS, CA and CM zones.					
0	Within the public road vielts of way along a suitting					
3.	Within the public road rights-of-way along existing					
	developed roadways and mounted on existing overhead					
	utility facilities, streetlight poles, or traffic signals, with the					
	exception of facilities located on scenic or eligible scenic					
	highways.					

	Special Use Standard	Complies?
	openia. Coo ciamana	
4.	In locations where the existing setting includes features of sufficient height and mass to effectively conceal the wireless communication facility, such as settings where the facility can be concealed in an existing building or nestled within an existing grove of trees.	
5.	Located within, contiguous with, or in close proximity to existing wireless communication facilities, provided that the clustered facilities will be more protective of coastal resources when compared to a non-clustered facility configuration.	
Section	n 8175-5.20.3 (h)(4c), Stealth Facility Height:	Yes, the WCF is an existing
The ma	ximum heights of specific types of stealth facilities are as	39-foot slimline pole. The WCF does not exceed 50 feet in height.
c)	Slim-line pole wireless communication facilities shall not exceed 50 feet in height.	
Section	n 8175-5.20.3 (i), Setbacks:	Yes, no portion of the antenna
1.	All wireless communication facilities shall comply with the required minimum front, side, and rear yard setbacks for the zone in which the site is located. No portion of an antenna array shall extend beyond the property lines.	array would extend beyond the property lines. The proposed WCF meets all setbacks from the property lines.
2.	Ground-mounted wireless communication facilities shall be set back a distance equal to the total facility height or 50 feet, whichever is greater, from any offsite dwelling unit.	
3.	Whenever feasible, a new ground-mounted wireless communication facility shall be set back from a property line to avoid creating the need for fuel modification zone clearance on adjacent properties.	
Section	n 8175-5.20.3 (j), Retention of Concealment Elements:	Yes, there are no proposed
be auth permitte followin	diffication of an existing wireless communication facility shall orized that would defeat the concealment elements of the ed facility. Concealment elements are defeated if any of the g occur:	modifications to the existing WCF.
1.	A stealth facility is modified to such a degree that it results in a non-stealth facility; or	
2.	The stealth facility no longer meets the applicable development standards for stealth facilities in Sections 8175-5.20.3 and 8175-5.20.4(a); or	
3.	Equipment and antennas are no longer concealed by the permitted stealth design features; or	

Table 1 – Special Use Standards Consistency Analysis				
Special Use Standard	Complies?			
Proposed modifications to a stealth facility, designed to represent a commonly found element in the environment or community (such as a tree, rock, or building), result in a facility that no longer resembles the commonly found element due to its modified height, size, or design.  Section 8175-5.20.3 (k)(6), Additional Standards for Specific	Yes, the existing slimline pole			
Types of Wireless Communication Facilities:  6. Other Stealth Facilities:  (a) Faux structure types, including but not limited to water tanks, flag poles, windmills, and light poles, may be used as a stealth facility when that type of structure is commonly found within the local setting of the wireless communication facility. Antennas and antenna support structures shall be screened or colored to match the components (i.e. branches and leaves) of the faux tree  (b) Any faux light pole or faux utility pole must exhibit a similar appearance (e.g. color, materials. shape, etc.) to existing light poles or utility poles within that vicinity.	WCF is located in a setting where there is a deficient number of existing structures and trees. The slimline pole is painted the color cordwood, which blends into the setting. Associated equipment is for the WCF is located at ground level in a 230-square-foot and 10-foot-tall equipment shelter enclosed within a 900-square-foot fenced lease area.			
(c) Slim-line poles may be utilized in settings which are deficient in existing structures or trees and where the planting of new trees is not feasible. Such facilities shall utilize flush-mounted antenna and shall not have mechanical equipment arms or antenna arrays extending from the sides. The pole diameter shall be the minimal width necessary to provide structural support, and shall not exceed 16 inches. Facility color and materials shall be selected to visually blend into the setting. Associated equipment for the antenna shall be located inside an existing building, on a rooftop, underground, or at the ground level but shall not be located on the pole.				
Section 8175-5.20.3 (I) Historical Landmarks/ Site of Merit:  1. A wireless communication facility shall not be constructed, placed, or installed on a structure, site or district designated by a federal, state, or County agency as an historical landmark or site of merit unless that facility is designed to meet the Secretary of the Interior's (SOI) Standards. If the facility does not meet these standards, then the Cultural Heritage Board must determine that the proposed facility will have no significant, adverse effect on the historical resource.	Yes, the existing WCF is not constructed or installed on a structure, site or district designated by a federal, state, or County agency as an historical landmark or site of merit.			
Section 8175-5.20.3 (m), Environmentally Sensitive Habitat Areas:	Yes, the WCF is existing and is not located within a ESHA zone. The WCF is located in an			

Table 1 – Special Use Standards Consistency Analysis					
Special Use Standard	Complies?				
All wireless communication facilities and their accessory equipment in environmentally sensitive habitat areas shall be sited, designed, and conditioned as follows:	existing legally disturbed area. There are no proposed modifications to the existing facility.				
<ol> <li>The placement of facilities within ESHA or an ESHA buffer zone shall be restricted (see restricted location regulations in Sec. 8175-5.20.3(g)).</li> </ol>					
The facility shall be designed to minimize the size of the footprint and removal of vegetation, including all associated development and required fuel modification.					
<ol> <li>Where feasible, the facility shall be located in an existing, legally disturbed area.</li> </ol>					
Wireless communication facilities shall have daytime visual markers on guy wires to prevent collisions by birds.					
<ol> <li>All impacts on ESHA due to the development of wireless communication facilities shall be mitigated.</li> </ol>					
Section 8175-5.20.3 (o), Public Viewing Areas:	Yes, the existing WCF is east of California State Highway 101,				
Wireless communication facilities that are prominently visible from public viewing areas, including a designated or eligible scenic highway shall be sited, designed, and conditioned to achieve the following:	which is an eligible State Scenic Highway. The WCF is 39 feet in height, which is shorter than the maximum				
<ol> <li>Minimize visibility from public viewing areas by reducing mass and height or by siting the facility away from public viewing areas.</li> </ol>	allowed height. Grading or clearing of vegetation is not proposed as part of this project.				
Minimize grading, landform alteration, and clearance of vegetation.					
Section 8175-5.20.3 (p), Accessory Equipment:	Yes, all accessory equipment associated with the existing				
All accessory equipment associated with the operation of a wireless communication facility shall be incorporated within existing structures, located underground, or placed at ground-level and screened to prevent the facility from being prominently visible from a public viewing area to the maximum extent feasible. If such locations are not feasible, then accessory equipment may be located on a utility pole or other structure, provided that the equipment meets the following standards:	WCF are placed at ground-level and are screened to prevent the facility from being prominently visible from the public viewing area to the maximum extent feasible.				
<ol> <li>The battery cabinet, amplifiers, microwave antennas, and equipment mounts shall be designed or painted to match the color of the support structure;</li> </ol>					
The battery cabinets shall be located within three feet of the ground surface unless this placement would impede access pursuant to the Americans with Disabilities Act; and					

	rable 1 – Special Use Standards Consiste	
	Special Use Standard	Complies?
3.	Cables shall be installed within steel poles when feasible.	
	External cables shall be taut and loops of cable shall not be	
	exposed.	
<b>0</b> (;		\ \ \ \ \ \ \ \ \ \ \ \ \ \ \ \ \ \ \
Section	n 8175-5.20.3 (q), Colors and Materials:	Yes, all colors and materials
A 11 ·		used for the WCF blend in with
	less communication facilities shall use materials and colors	the natural surroundings. There
	nd in with the natural or man-made surroundings. Highly	would be no reflective
reflectiv	re materials are prohibited.	materials.
Saction	n 8175-5.20.3 (r), Landscaping for Screening:	Yes, the permittee would plant,
Section	1 017 3-3.20.3 (1), Lanuscaping for Screening.	irrigate and maintain drought-
If lands	caping is used to screen a facility, the following standards	tolerant landscaping during the
apply:	caping is used to screen a facility, the following standards	life of the permit when
арріў. 1.	The permittee shall plant, irrigate and maintain drought-	vegetation is deemed
١.	tolerant landscaping during the life of the permit when such	necessary to screen the WCF
	vegetation is deemed necessary to screen the wireless	from being prominently visible
	communication facility from being prominently visible from	from a public viewing area.
	a public viewing area.	
2.	New landscaping of a sufficient height and density shall be	
۷.		
	planted to provide the desired effect within three (3) years	
	of growth. Landscaping trees shall be planted at a sufficient	
	height to reach 75 percent of the faux tree's height within	
	five (5) years of growth.	
2	If there are no evicting to acquithin the course adding one of	
3.	If there are no existing trees within the surrounding area of	
	a faux tree (i.e. within approximately a 150-foot radius of	
	the proposed facility location), the vicinity of the facility shall	
	be landscaped with newly planted native, or non-invasive	
	trees (see Sec. 8178-8.4.1.2). The trees should be	
	compatible with the faux tree design.	
4	Name to a second and a second affective to a second and fine of	
4.	New trees required as part of a landscape plan for a faux	
	tree shall be a minimum size of 36-inch box to help ensure	
	survival of the tree. Palm trees shall have a minimum	
	brown trunk height of 16 feet.	
Section	n 8175-5.20.3 (s), Security:	Yes, the chain-link fence
20000		around the WCF is not visible
1.	Each wireless communication facility shall be designed to	from public viewing areas.
• • •	prevent unauthorized access, climbing, vandalism, graffiti	
	and other conditions that would result in hazardous	
	situations or visual blight. The approving authority may	
	require the provision of warning signs, fencing, anticlimbing	
	devices, or other techniques to prevent unauthorized	
	access and vandalism. All security measures shall be	
	evaluated as part of the wireless communication facility	
	permit and shall be sited and designed in a manner that is	
	most protective of coastal resources.	

Table 1 – Special Use Standards Consistency Analysis					
2	Special Use Standard  All fences shall be constructed of materials and colors that	Complies?			
2.					
	blend in with the existing setting. The use of a chain link fence is prohibited except where the chain link fence is not				
	visible from a public viewing area.				
	visible from a public viewing area.				
Section	n 8175-5.20.3 (t), Lighting:	Yes, the existing WCF is not			
0001101	. 6 17 6 6.20.6 (c), Eighting.	illuminated.			
1.	Any necessary security lighting shall be down-shielded and				
	controlled using motion sensors to minimize glare and light				
	directed at adjacent properties or environmentally sensitive				
	habitats.				
2.	Other types of illumination may be permitted when required				
	by the Federal Aviation Administration (FAA).				
	Marie I and a second of the se				
3.	Wireless communication facilities greater than 200 feet in				
	height shall not exceed FAA standards for pilot warning				
	and obstruction avoidance lighting.				
Section	n 8175-5.20.3 (u), Signage:	Yes, the project includes			
Section	10173-3.20.3 (u), Signage.	replacing a weather-proof			
A perm	anent, weather-proof identification sign, subject to the sign	identification sign, subject to the			
	ons in Section 8175-5.13, shall be displayed at eye level in	sign regulations in Section			
	inent location and shall be directly attached to the facility, on	8175-5.13. The sign would be			
	ity pole which the facility is mounted, or on the gate or fence	displayed at eye level in a			
	nding the wireless communication facility. The sign must	prominent location and will be			
	the current facility operator(s), provide the operator's	directly attached to the facility,			
	s, and specify a local or toll-free 24-hour telephone number	on any utility pole which the			
at whic	h the operator can be reached for response to a	facility is mounted, or on the			
mainter	nance issue or during an emergency.	gate or fence surrounding the			
		wireless communication facility.			
		The sign identifies the current			
		facility operator(s), the			
		operator's address, and a local			
		or toll-free 24-hour telephone			
		number at which the operator			
		can be reached for response to			
		a maintenance issue or during			
		an emergency.			
0 11		V " WOE " :			
Section	n 8175-5.20.3 (v), Access Road:	Yes, the WCF site is accessed			
_	AMbana familia minatana amana ta Can familia ata 1	via private road.			
1.	Where feasible, wireless communication facility sites shall				
	be accessed by existing public or private access roads and easements.				
	CASCINCTION.				
2.	When the construction of a new access road cannot be				
۷.	avoided, the road shall be sited in a manner that is most				
	protective of coastal resources and shall only be approved				
	when consistent with all other policies and provisions of the				
	LCP.				
	-				
		l.			

Special Use Standard	Complies?		
Section 8175-5.20.5 – Compliance with Federal, State and	Yes, the WCF would comply		
Local Law and Regulations:	with all applicable federal, state and local laws including all		
The development and operation of wireless communication facilities must comply with all applicable federal, state and local laws, including all standards and regulations of the Federal Communications Commission (FCC).	standards and regulations of the FCC.		

#### E. CUP FINDINGS AND SUPPORTING EVIDENCE

The Planning Director must make certain findings in order to determine that the proposed project is consistent with the permit approval standards of the Ventura County CZO (Section 8181-3.5 et seq.). The proposed findings and supporting evidence are as follows:

1. The proposed development is consistent with the intent and provisions of the County's Certified Local Coastal Program [Section 8181-3.5.a].

Based on the information and analysis presented in Exhibit 4 and Section D of this staff report, the finding that the proposed development is consistent with the intent and provisions of the County's Certified Local Coastal Program can be made.

2. The proposed development is compatible with the character of surrounding development [Section 8181-3.5.b].

The existing WCF that is the subject of this CUP application has been in operation since the year 2001. The continued use and minor modification of this WCF would not alter the appearance of the site or the character of the land uses in the area. No new impact on public views would result from the continued operation of the WCF.

Based on the discussion above, this finding can be made.

3. The proposed development, if a conditionally permitted use, is compatible with planned land uses in the general area where the development is to be located [Section 8181-3.5.c].

The proposed project consists of the continued operation of an existing WCF. The ongoing gas and oil production use on the project parcel and the surrounding open space parcels would be unaffected by the continued operation. Given the restrictive location and coastal nature of the area, a change in land uses in the general area is not foreseeable at this time. Thus, the project is and will remain compatible with the land uses in the general area.

Based on the discussion above, this finding can be made.

# 4. The proposed development would not be obnoxious or harmful, or impair the utility of neighboring property or uses [Section 8181-3.5.d].

The proposed project involves the continued use of a WCF on the subject property. No adverse effect on the neighboring properties or ongoing uses has been identified that would result from the project. Implementation of the conditions of approval (Exhibit 5) will ensure the compatibility of the project with the ongoing uses in the vicinity.

Based on the discussion above, this finding can be made.

## 5. The proposed development would not be detrimental to the public interest, health, safety, convenience, or welfare [Section 8181-3.5.e].

No adverse effects of the project on the environment or the use of adjacent properties have been identified. Similarly, no effect of the project has been identified that would be detrimental to the public interest, health, safety, or welfare.

Based on the discussion above, this finding can be made.

## F. PLANNING DIRECTOR HEARING NOTICE, PUBLIC COMMENTS, AND JURISDICTIONAL COMMENTS

The Planning Division provided public notice regarding the Planning Director hearing in accordance with the Government Code (Section 65091), CZO (Section 8181-6.2). On July 15, 2022, the Planning Division mailed notice to owners of property within 300 feet and residents within 100 feet of the property on which the project site is located. On July 15, 2022, the Planning Division placed a legal ad in the *Ventura County Star*.

#### G. RECOMMENDED ACTIONS

Based upon the analysis and information provided above, Planning Division Staff recommends that the Planning Director take the following actions:

- CERTIFY that the Planning Director has reviewed and considered this staff report and all exhibits thereto and has considered all comments received during the public comment process;
- 2. **FIND** that this project is categorically exempt from CEQA pursuant to Section 15301 of the CEQA Guidelines.
- 3. **MAKE** the required findings to grant a CUP pursuant to Section 8181-3.5 of the Ventura County CZO, based on the substantial evidence presented in Section D of this staff report and the entire record;

- 4. **GRANT** CUP Case No. PL21-0029, subject to the conditions of approval (Exhibit 5).
- 5. **SPECIFY** that the Clerk of the Planning Division is the custodian, and 800 S. Victoria Avenue, Ventura, CA 93009 is the location, of the documents and materials that constitute the record of proceedings upon which this decision is based.

The decision of the Planning Director is final unless appealed to the Planning Commission within 10 calendar days after the permit has been approved, conditionally approved, or denied (or on the following workday if the 10<sup>th</sup> day falls on a weekend or holiday). Any aggrieved person may file an appeal of the decision with the Planning Division. The Planning Division shall then set a hearing date before the Planning Commission to review the matter at the earliest convenient date.

If you have any questions concerning the information presented above, please contact Christopher Alberts at (805) 654-3136 or Christopher.Alberts@ventura.org.

Prepared by:

Reviewed by:

Christopher P. Alberts, Case Planner Commercial and Industrial Permits Section Ventura County Planning Division Mindy Fogg, Manager Commercial/Industrial Permits Section Ventura County Planning Division

#### **EXHIBITS**

Exhibit 2 Maps
Exhibit 3 Site Plans

Exhibit 4 Coastal Plan Consistency
Exhibit 5 Conditions of Approval






Ventura County, California Resource Management Agency GIS Development & Mapping Services Map created on 06-21-2022

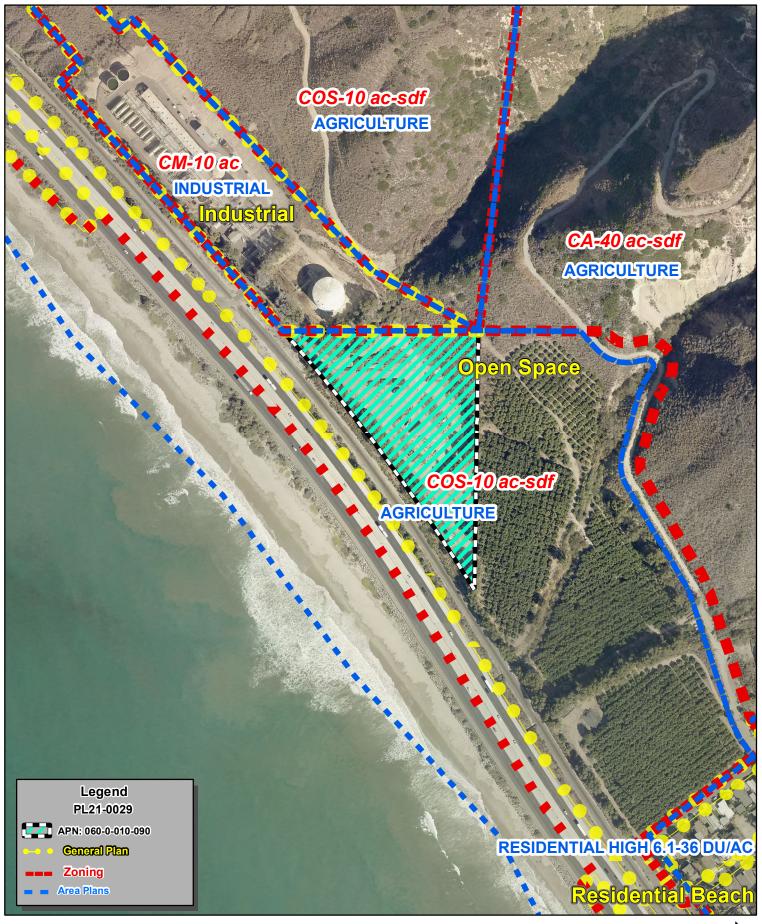


County of Ventura
Planning Director Hearing
PL21-0029
Exhibit 2 - Maps



Disclaimer: This Map was created by the Ventura County Resourc Management Agency, Mapping Services - GIS which is designed and operated solely for the convenience of the County and related public agencies. The County does no twarrant the accuracy of this mapand no decision involving a risk of economic loss or physical injury should be made in reliance thereon.







Ventura County, California Resource Management Agency IS Development & Mapping Services Map Created on 06-21-2022 This aerial imagery is under the copyrights of Pictometry Source: Pictometry, 2019




County of Ventura
Planning Director Hearing
PL21-0029
General Plan & Zoning Map




Disclaimer: This Map was created by the Ventura County Resource Management Agency, Mapping Services - GIS which is designed and operated solely for the convenience of the County and related bubblic agencies. The County does no twarrant the accuracy of this mapand no decision involving a risk of economic loss or physical nijury should be made in reliance thereon









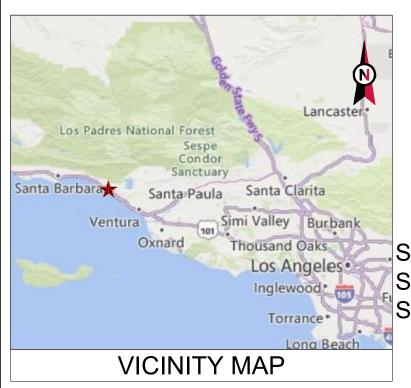


County of Ventura
Planning Director Hearing
PL21-0029

**Aerial Photography** 



Disclaimer: This Map was created by the Ventura County Resource Management Agency, Mapping Services - GIS which is designed and operated solely for the convenience of the County and related public agencies. The County does no twarrant the accuracy of impair and the design involving a risk of economic loss or physical injury should be made in reliance thereon.



Call before you dig.



SITE NAME: LA CONCHITA CA

SITE NUMBER: 411115

WOBURN, MA 01801

SITE ADDRESS: 7251 PACIFIC COAST HIGHWAY

CARPINTERIA, CA 93013



**LOCATION MAP** 

### CONDITIONAL USE PERMIT RENEWAL

COMPLIANCE CODE	PROJECT SUMMARY	PROJECT DESCRIPTION	SHEET INDEX				
ALL WORK SHALL BE PERFORMED AND MATERIALS INSTALLED IN ACCORDANCE WITH THE CURRENT EDITIONS OF THE	SITE ADDRESS:	THIS SUBMITTAL IS FOR RE-PERMITTING WITH CITY OF VENTURA.	SHEET NO:	DESCRIPTION:	REV:	DATE:	BY:
FOLLOWING CODES AS ADOPTED BY THE LOCAL GOVERNMENT AUTHORITIES. NOTHING IN THESE PLANS IS	7251 PACIFIC COAST HIGHWAY CARPINTERIA. CA 93013	THIS SET OF DRAWINGS IS INTENDED TO DEPICT EXISTING SITE CONDITIONS. NO CHANGES TO EXISTING ARE PROPOSED.	G-001	TITLE SHEET	А	02/04/21	AV
TO BE CONSTRUED TO PERMIT WORK NOT CONFORMING TO THESE CODES.	COUNTY: VENTURA		C-101	OVERALL SITE PLAN	А	02/04/21	AV
2019 CALIFORNIA ADMINISTRATIVE CODE	GEOGRAPHIC COORDINATES:	PROJECT NOTES	C-102	DETAILED SITE PLAN & TOWER ELEVATION	А	02/04/21	AV
20. 2019 CALIFORNIA BUILDING CODE     3. 2019 CALIFORNIA RESIDENTAL CODE	LATITUDE: 34.368606 LONGITUDE: -119.452342	THE FACILITY IS UNMANNED.	C-501	SIGNAGE	A	02/04/21	AV
4. 2019 CALIFORNIA ELECTRICAL CODE 5. 2019 CALIFORNIA PLUMBING CODE 6. 2019 CALIFORNIA ENERGY CODE	GROUND ELEVATION: 52' AMSL	A TECHNICIAN WILL VISIT THE SITE APPROXIMATELY ONCE A MONTH FOR ROUTINE INSPECTION AND MAINTENANCE.					
7. 2019 CALIFORNIA FIRE CODE 8. 2019 CALIFORNIA EXISTING BUILDING CODE 9. 2018 INTERNATIONAL BUILDING CODE (IBC)	ZONING INFORMATION:	EXISTING FACILITY MEETS OR EXCEEDS ALL FAA AND FCC REGULATORY REQUIREMENTS.					
10. NATIONAL ELECTRIC CODE (NEC) 11. LOCAL BUILDING CODE 12. CITY/COUNTY ORDINANCES	JURISDICTION: CITY OF VENTURA PARCEL NUMBER: 060-0-010-090	4. THE PROJECT WILL NOT RESULT IN ANY SIGNIFICANT LAND DISTURBANCE OR EFFECT OF STORM WATER DRAINAGE.  5. NO SANITARY SEWER, POTABLE WATER OR TRASH DISPOSAL IS REQUIRED.					
	PROJECT TEAM						
UTILITY COMPANIES	TOWER OWNER: ATC SEQUOIA LLC	6. HANDICAP ACCESS IS NOT REQUIRED.					
POWER COMPANY: SCE PHONE: (805) 703-4201	10 PRESIDENTIAL WAY WOBURN, MA 01801						
TELEPHONE COMPANY: AT&T	PROPERTY OWNER:						
PHONE: (855) 220-6716	LANDMARK INFRASTRUCTURE ASSET OPCO LLC 7251 PACIFIC COAST HIGHWAY CARPINTERIA, CA 93013						
	ENGINEER:	PROJECT LOCATION DIRECTIONS					
<b>811</b> .	ATC TOWER SERVICES 3500 REGENCY PARKWAY SUITE 100 CARY, NC 27518	THOMAS BROS MAP 459 / B-3 FROM LA 101 FWY TOWARDS SANTA BARBARA STAY ON RIGHT LINE AS YOU PASS THE TOWN OF LA CONCHITA ABOUT A MILE THERE'S A ROAD GOING		County of Ventura Planning Director Hearing			
	<u>AGENT:</u> BONNIE BELAIR ATTORNEY. AMERICAN TOWER	UP A LITTLE HILL AND CROSSES THE RAILROAD TRACK EXIT HERE. ADDRESS IS ON LEFT OF WALL 7459. AFTER REPORTING IN TO GREEN BUILDING TURN AROUND TOWARD EXIT BUT GO		PL21-0029			
Know what's <b>below</b> .	10 PRESIDENTIAL WAY	STRAIGHT IN THE COMPOUND. SITE IS ON RIGHT TOWARD THE		Exhibit 3 - Site Plans			

BACK DIRT ROAD ALONG THE HWY. ANTENNA POLE IS BROWN.



3500 REGENCY PARKWAY SUITE 100 CARY, NC 27518 PHONE: (919) 468-0112

THESE DRAWINGS AND/OR THE ACCOMPANYING SPECIFICATION AS INSTRUMENTS OR SERVICE ARE THE EXCLUSIVE PROPERTY OF AMERICAN TOWER. THEIR USE AND PUBLICATION SHALL BE RESTRICTED TO THE ORIGINAL SITE FOR WHICH THEY ARE PREPARED. ANY USE OR DISCLOSURE OTHER THAN THAT WHICH RELATES TO AMERICAN TOWER OR THE SPECIFIED CARRIER IS STRICTLY PROHIBITED. ITILE TO THESE DOCUMENTS SHALL REWAIN THE PROPERTY OF AMERICAN TOWER WHETHER OR NOT THE PROJECT IS EXECUTED. NEITHER THE ARCHITECT NOR THE ENGINEER WILL BE PROVIDING ON-SITE CONSTRUCTION REVIEW OF THIS PROJECT. CONTRACTOR SIMUST VERIFY ALL DIMENSIONS AND ADVISE AMERICAN TOWER OF ANY DISCREPANCIES. ANY PRIOR ISSUANCE OF THIS DRAWING IS SUPERSEDED BY THE LATEST VERSION ON FILE WITH AMERICAN TOWER. THESE DRAWINGS AND/OR THE ACCOMPANYING

REV.	REV. DESCRIPTION		DATE
A.	PRELIM	AV	02/04/21
$\triangle$			
$\overline{\wedge}$			

ATC SITE NUMBER:

411115

ATC SITE NAME:

LA CONCHITA CA

SITE ADDRESS: 7251 PACIFIC COAST HIGHWAY CARPINTERIA. CA 93013



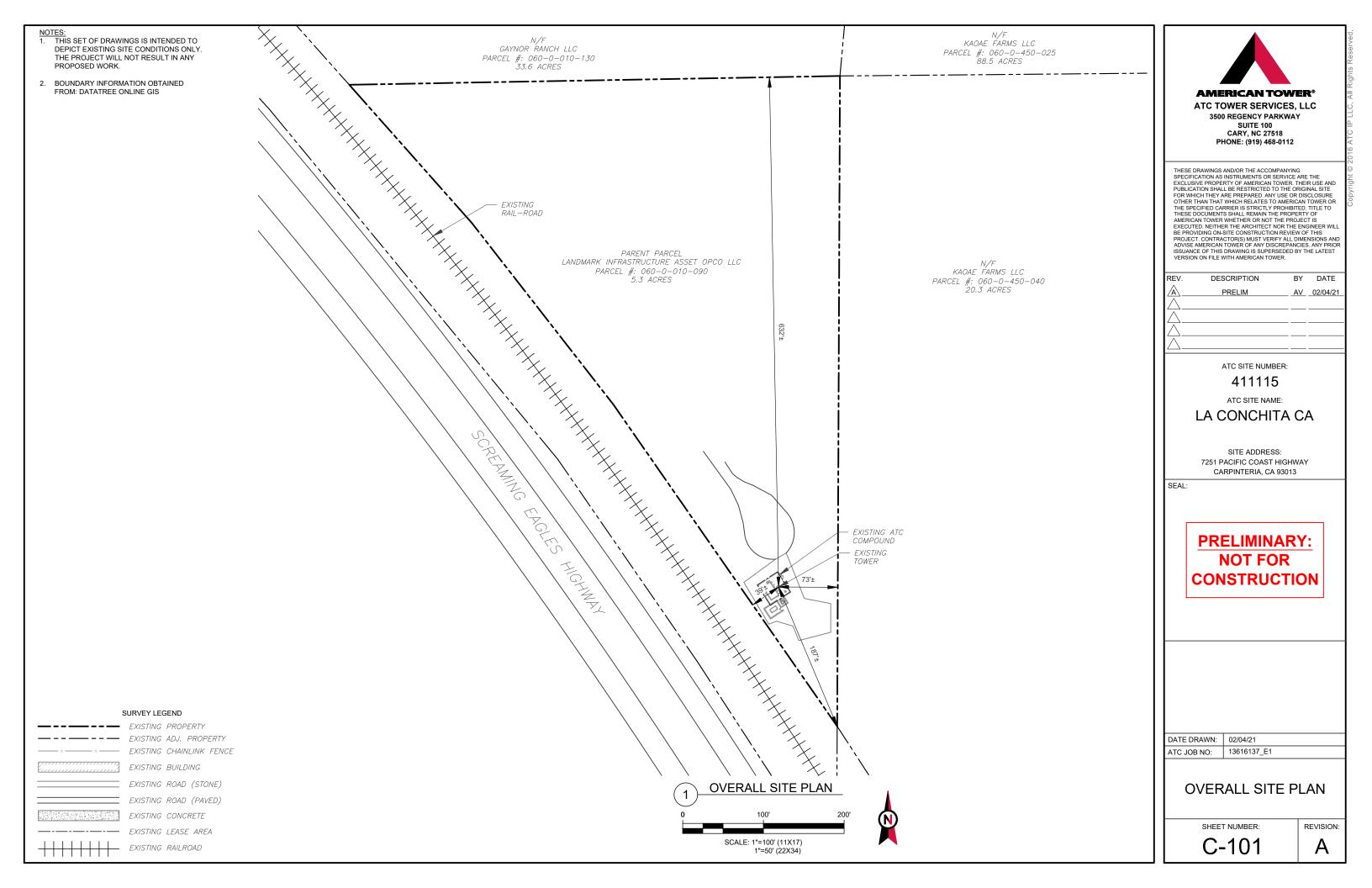
ATE DRAWN:	02/04/21
TC JOB NO:	13616137_E1

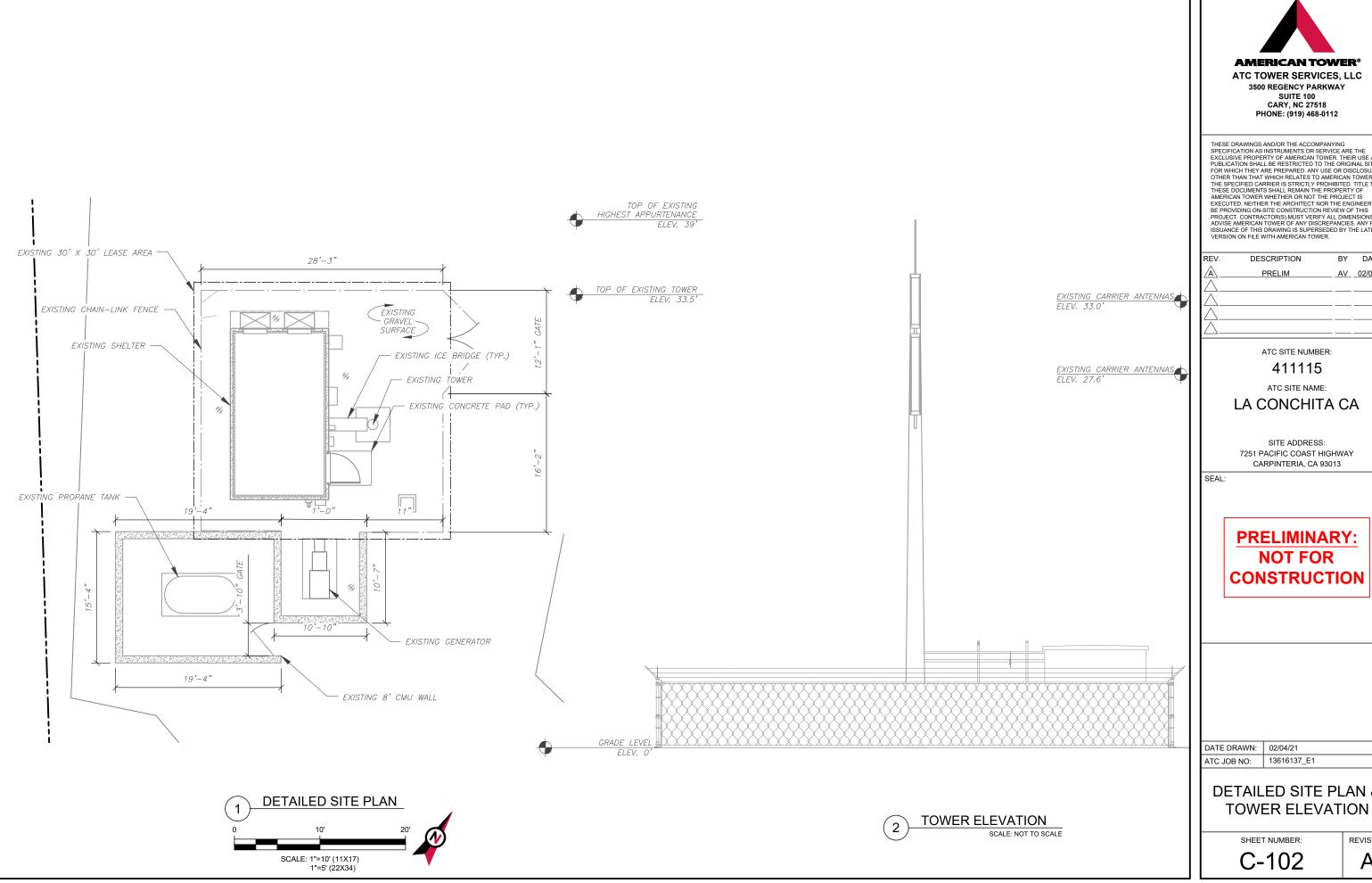
TITLE SHEET

SHEET NUMBER:

G-001

REVISION:







3500 REGENCY PARKWAY CARY, NC 27518

THESE DRAWINGS AND/OR THE ACCOMPANYING SPECIFICATION AS INSTRUMENTS OR SERVICE ARE THE EXCLUSIVE PROPERTY OF AMERICAN TOWER. THEIR USE AND PUBLICATION SHALL BE RESTRICTED TO THE ORIGINAL SITE FOR WHICH THEY ARE PREPARED. ANY USE OR DISCLOSURE OTHER THAN THAT WHICH RELATES TO AMERICAN TOWER OR THE SPECIFIED CARRIER IS STRICTLY PROHIBITED. TITLE TO THESE DOCUMENTS SHALL REMAIN THE PROPERTY OF AMERICAN TOWER WHETHER OR NOT THE PROJECT IS EXECUTED. RETHER THE ARCHITECT NOR THE ENGINEER WILL BE PROVIDING ON-SITE CONSTRUCTION REVIEW OF THIS PROJECT. CONTRACTOR(S) MUST VERIEY ALL DIMENSIONS AND ADVISE AMERICAN TOWER OF ANY DISCREPANCIES. ANY PRIOR ISSUANCE OF THIS DRAWING IS SUPERSEDED BY THE LATEST VERSION ON FILE WITH AMERICAN TOWER.

	REV	. DESCRIPTION	BY	DATE
	A	PRELIM	AV	02/04/21
	$\overline{\wedge}$			
Ы	$\overline{\wedge}$			
	$ \Box$			
	T			

#### LA CONCHITA CA

7251 PACIFIC COAST HIGHWAY CARPINTERIA, CA 93013

**PRELIMINARY: NOT FOR CONSTRUCTION** 

**DETAILED SITE PLAN &** 

REVISION:

EL: 38.0'			EXISTING AND RESERVED EQUIPMENT							
[TOP OF LIGHTNING ROD]			ELEVATION (FT)			MOUNT TYPE	ANTENNA / DISH ELEVATION (FT)		0.155	
			MOUNT		QTY.	CARRIER EQUIPMENT	MOUNT TYPE	воттом	TOP	CARRIER
				32.5	2	5.0' PANEL		30.0	35.0	VERIZON
			27.0	26.5	2	6.0' PANEL	POLE MOUNT	23.5	29.5	WIRELESS
EL: 32.5'  [TOP OF STRUCTURE]  VERIZON WIRELESS EL: 27.0' [EXISTING]		EXIT PORTHOLE  EL: 25.0' [EXISTING, NOT SHOWN]  EXIT PORTHOLE  EL: 23.0' [EXISTING]		26.5	2	6.0 PANEL		23.5	29.5	WIINEECOO
		ENTRY PORTHOLE EL: 7.1' [EXISTING]  ENTRY PORTHOLE EL: 4.0' [EXISTING]				CLIMB	ING PEGS WITH SAFETY CABLE		VERIZ (12)	ZON WIRELESS 7/8" COAX
EL: 0.0' DIA: 0.8' [GRADE]	TOWER ELEVATION VI	<u>=W</u>					COAX DIS	STRIBUTIC	<u>N</u>	



A.T. ENGINEERING SERVICE, PLLC 3500 REGENCY PARKWAY SUITE 100 CARY, NC 27518 PHONE: (919) 466-0112

THESE DRAWINGS AND/OR THE ACCOMPANYING SPECIFICATION AS INSTRUMENTS OR SERVICE ARE THE EXCLUSIVE PROPERTY OF AMERICAN TOWER. THEIR USE AND PUBLICATION SHALL BE RESTRICTED TO THE ORIGINAL SITE FOR WHICH THEY ARE PREPARED. ANY USE OR DISCLOSURE OTHER THAN THAT WHICH RELATES TO AMERICAN TOWER OR THE SPECIFIED CARRIER IS STRICTLY PROHIBITED. THE INTERSED DOCUMENTS SHALL REMAIN THE PROPERTY OF AMERICAN TOWER WHETHER OR NOT THE PROJECT IS EXECUTED. NEITHER THE ARCHITECT NOR THE ENGINEER WILL BE PROVIDING ON-SITE CONSTRUCTION REVIEW OF THIS PROJECT. CONTRACTOR(S) MUST VERIFY ALL DIMENSIONS AND ADVISE AMERICAN TOWER OF ANY DISCREPANCIES. ANY PRIOR ISSUANCE OF THIS DRAWING IS SUPERSEDED BY THE LATEST VERSION ON FILE WITH AMERICAN TOWER.

ı	REV.	DESCRIPTION	BY	DATE
	$\triangle_{-}$	FOR REVIEW		6/8/15
	$\wedge$			
	$\overline{\wedge}$			
	$\overline{\wedge}$			
	$ \mathcal{T} $			
	-			

ATC SITE NUMBER:

411115

ATC SITE NAME:

### LA CONCHITA CA CALIFORNIA

SITE ADDRESS: 7251 PACIFIC COAST HIGHWAY VENTURA, CA

DRAWN BY: JWM

APPROVED BY:

DATE DRAWN: 6/8/15

ATC JOB NO:

# TOWER ELEVATION & COAX MAPPING

SHEET NUMBER:

A-1

REVISION:





Beyond this point: Radio frequency fields at this site may exceed FCC rules for human exposure.

For your safety, obey all posted signs and site guidelines for working in radio frequency environments.

In accordance with Federal Communications on rules on radio frequency emissions 47 CFR 1.1307(b)

## **NO TRESPASSING**

ATC CAUTION AND NO TRESPASSING SIGN





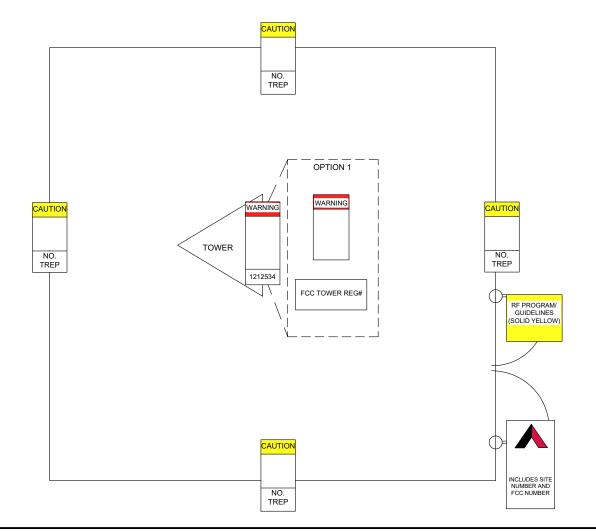
Beyond this point: Radio frequency fields at this site may exceed FCC rules for human exposure.

For your safety, obey all posted signs and site guidelines for working in radio frequency environments.

In accordance with Federal Communications sion rules on radio frequency emissions 47 CFR 1.1307(b)

ATC RF WARNING AND FCC NUMBER SIGN

A "NO TRESPASSING" SIGN MUST BE POSTED A MINIMUM OF EVERY 50'



#### FCC TOWER REGISTRATION #

Posting of sign required by law

ATC STAND-ALONE FCC TOWER

THERE MUST BE AN ATC SIGN WITH SITE INFORMATION AND FCC REGISTRATION NUMBER AT BOTH THE ACCESS ROAD GATE (GATE OFF OF MAIN ROAD, IF APPLICABLE)

AND COMPOUND FENCE (IF NO COMPOUND

UPON DRIVE UP). IN ADDITION, PLEASE LOOK

FENCE, THEN IN A CONSPICUOUS PLACE

AT DIAGRAM FOR ALL ADDITIONAL SIGNS

OPTION 1 MAY BE USED TO POST TOWER

NUMBER.

REGISTRATION NUMBERS AT THE BASE OF THE TOWER IF A WARNING SIGN DOES NOT

HAVE SPACE FOR THE TOWER REGISTRATION

IMPORTANT: FOR ANY ATC SIGN THAT DOES

NOT MEET THE ATC SPECIFICATION FOR

SIGNAGE (I.E., SHARPIE/PAINT PEN, WORN

(RE-WRITE IF WORN) AND FLAG FOR

THROUGH THE WAREHOUSE)

PRINTER WILL BE ACCEPTED.

LABELS, ETC.), BRING IT INTO COMPLIANCE

PERMANENT SIGN (YOU CAN ORDER THESE

ONLY LABELS PRINTED BY A ZEBRA LABEL

REPLACEMENT ASAP WITH THE APPROPRIATE

## **⚠ NOTICE ⚠**

#### **GUIDELINES FOR WORKING IN** RADIOFREQUENCY ENVIRONMENTS

- All personnel should have electromagnetic energy (EME) awareness training.
- All personnel entering this site must be authorized.
- A Obey all posted signs.
- Assume all antennas are active.
- A Before working on antennas, notify owners and disable appropriate
- A Maintain minimum 3 feet clearance from all antennas.
- A Do not stop in front of antennas.
- A Never operate transmitters without shields during normal operation.
- A Do not operate base station antennas in equipment room.

ATC RF PROGRAM NOTICE SIGN



SITE NAME:

LA CONCHITA CA

SITE NUMBER: FCC REGISTRATION #:

NOT REQUIRED

411115

FOR LEASING INFORMATION:

FOR EMERGENCIES CALL:

877-282-7483 877-ATC-SITE

877-518-6937 877-51-TOWER

### NO TRESPASSING

#### www.americantower.com

POSTING OF THIS SIGNAGE REQUIRED BY LAW

ATC SITE SIGN

#### REPLACEMENT OF SIGNAGE:

AS SIGNAGE BECOMES STOLEN, DAMAGED, BRITTLE OR FADED, IT SHOULD BE REPLACED WITH SIGNAGE PER THIS SPECIFICATION. ANY ACQUIRED SITE SHOULD HAVE NEW SIGNS POSTED WITHIN 60 DAYS UNLESS OTHERWISE SPECIFIED. ANY SITE SOLD SHOULD HAVE THE ATC SIGNS REMOVED WITHIN 30 DAYS UNLESS OTHERWISE SPECIFIED. ALL FCC OR REGULATORY SIGNAGE MUST BE INSTALLED OR REPLACED AS REQUIRED TO MEET OUR STANDARD. SIGNS SHOULD BE REPLACED ON NORMAL, QUARTERLY MAINTENANCE VISITS BY CONTRACTORS OR SITE MANAGERS, UNLESS OTHERWISE REQUIRED ON A CASE-BY-CASE BASIS

#### NOTE:

EXTERIOR SIGNS ARE NOT PROPOSED EXCEPT AS REQUIRED BY THE FCC. ALL EXISTING SIGNAGE AND ANY FUTURE SIGNAGE WILL BE COMPLIANT WITH STATUTE 164-43 4 NO HIGH-VOLTAGE SIGNAGE IS NECESSARY NO HIGH-VOLTAGE FOUIPMENT PRESENT



3500 REGENCY PARKWAY SUITE 100 **CARY, NC 27518** PHONE: (919) 468-0112

THESE DRAWINGS AND/OR THE ACCOMPANYING THESE DRAWINGS AND/OR THE ACCOMPANYING SPECIFICATION AS INSTRUMENTS OR SERVICE ARE THE EXCLUSIVE PROPERTY OF AMERICAN TOWER. THEIR USE AND PUBLICATION SHALL BE RESTRICTED TO THE ORIGINAL SITE FOR WHICH THEY ARE PREPARED. ANY USE OR DISCLOSURE OTHER THAN THAT WHICH RELATES TO AMERICAN TOWER OR THE SPECIFIED CARRIER IS STRICTLY PROHIBITED. TITLE TO THESE DOCUMENTS SHALL REMAIN THE PROPERTY OF AMERICAN TOWER WHETHER DRAW OF NOT THE PROJECT IS STRICTLY PROHIBITED. THE SECOND THE PROJECT IS MALERICAN TOWER WHETHER OR NOT THE PROJECT IS STRICTLY PROHIBITED. AMERICAN TOWER WHETHER OR NOT THE PROJECT IS EXECUTED. NEITHER THE ARCHITECT NOR THE ENGINEER WILL BE PROVIDING ON-SITE CONSTRUCTION REVIEW OF THIS PROJECT. CONTRACTOR(S) MUST VERIFY ALL DIMENSIONS AND ADVISE AMERICAN TOWER OF ANY DISCREPANCIES. ANY PRIOR ISSUANCE OF THIS DRAWING IS SUPERSEDED BY THE LATEST VERSION ON FILE WITH AMERICAN TOWER.

REV.	DESCRIPTION	BY	DATE
<u> </u>	PRELIM	_AV_	02/04/21
$\land$			
$\overline{\wedge}$			
$\Delta$			

ATC SITE NUMBER:

411115

ATC SITE NAME:

LA CONCHITA CA

SITE ADDRESS: 7251 PACIFIC COAST HIGHWAY CARPINTERIA. CA 93013

SEAL:

**PRELIMINARY: NOT FOR** CONSTRUCTION

DATE DRAWN: 02/04/21 ATC JOB NO: 13616137\_E1

SIGNAGE

SHEET NUMBER:

C-501

REVISION



## Exhibit 4 – Coastal Area Plan Consistency Analysis

County of Ventura · Resource Management Agency · Planning Division 800 S. Victoria Avenue, Ventura, CA 93009-1740 · (805) 654-2478 · vcrma.org/divisions/planning

#### CONSISTENCY WITH THE COASTAL AREA PLAN

The Ventura County CZO (Section 8181-3.5.a) states that in order to be approved, a project must be found consistent with all applicable policies of the Ventura County Coastal Area Plan.

Evaluated below is the consistency of the proposed project with the applicable policies of the Ventura County Coastal Area Plan.

- 1. Coastal Act Policy Section 30240, Environmentally Sensitive Habitat Areas, Adjacent Developments:
  - a) Environmentally sensitive habitat areas shall be protected against any significant disruption of habitat values, and only uses dependent on such resources shall be allowed within such areas.
  - b) Development in areas adjacent to environmentally sensitive habitat areas and parks and recreation areas shall be sited and designed to prevent impacts which would significantly degrade such areas and shall be compatible with the continuance of such habitat areas.

The proposed project involves the continued use of an existing WCF. No new development would occur that could have an impact on any environmentally sensitive habitat areas. The proposed project is compatible with the surrounding development.

Based on the discussion above, the proposed project is consistent with Coastal Section 30240.

2. Coastal Area Plan Visual Resources Policy 4.1.7-1: Wireless communication facilities shall be sited and designed to minimize alteration of natural landforms and to blend with the surrounding area in a manner that is consistent with community character, the natural environment, and existing development.

The location of the existing stealth WCF is sited and designed to minimize the alteration of natural landforms and blend into the surrounding area. The WCF is not prominently visible from public viewpoints. The project would continue to be consistent with the community character, the natural environment and existing development.

Based on the above discussion, the proposed project is consistent with Coastal Area Plan Visual Resources Policy 4.1.7-1.

County of Ventura
Planning Director Hearing
PL21-0029

Exhibit 4 - Coastal Area Plan Consistency Analysis

3. Coastal Area Plan Visual Resources Policy 4.1.7-2: Wireless communication facilities shall be sited and designed to protect views from public viewing areas to the ocean or to scenic resources.

The existing WCF is designed as a 39-foot-high slimline pole. The WCF blends in with existing telephone poles located on the project site. The existing WCF is situated behind trees located along the southwest property line. Due to the location and design of the existing WCF, public viewing areas will not be impacted by the proposed project.

Based on the above discussion, the proposed project is consistent with Coastal Area Plan Visual Resources Policy 4.1.7-2.

**4. Coastal Area Plan Visual Resources Policy 4.1.7-3:** Wireless Communication Facilities- including accessory equipment, lighting, utility lines, security measures and access roads- shall be sited and designed to minimize adverse impacts on public access, ESHA and ESHA buffer zones.

There are no proposed changes to the existing WCF. The existing WCF and accessory equipment would continue to be sited and designed to not interfere with existing uses on site.

Based on the above discussion, the proposed project is consistent with Coastal Area Plan Visual Resources Policy 4.1.7-3.

5. Coastal Act Section 30251: The scenic and visual qualities of coastal areas shall be considered and protected as a resource of public importance. Permitted development shall be sited and designed to protect views to and along the ocean and scenic coastal areas, to minimize the alteration of natural landforms, to be visually compatible with the character of the surrounding area and, where feasible, to restore and enhance visual quality in visually degraded areas. New development in highly scenic areas such as those designated in the California Coastline Preservation and Recreation Plan prepared by the Department of Parks and Recreation and by local government shall be subordinate to the character of its setting.

The proposed project involves the continued use of an existing WCF. Permitted development is required to be sited and designed to protect views to and along the ocean and scenic coastal areas, to minimize the alteration of natural forms, and to be visually compatible with the character of surrounding areas. Project implementation would not impact scenic or visual qualities of ocean areas. Therefore, the proposed project would not degrade visual resources.

Based on the above discussion, the proposed project is consistent with Coastal Act Section 30251.

Date of Approval:

Permittee: Verizon Wireless Location: 7251 Pacific Coast

Highway

Page 1 of 14

#### **EXHIBIT 5**

CONDITIONS OF APPROVAL FOR CONDITIONAL USE PERMIT (CUP), CASE NO. PL21-0029 FOR "LA CONCHITA" WIRELESS COMMUNICATION FACILITY (WCF)

#### **RESOURCE MANAGEMENT AGENCY (RMA)**

#### **Planning Division Conditions**

#### 1. Project Description

This Conditional Use Permit is based on and limited to compliance with the project description stated in this condition below all exhibits of the Planning Director hearing on July 28, 2022, and conditions of approval set forth below. Together, these conditions and documents describe the "Project." Any deviations from the Project must first be reviewed and approved by the County in order to determine if the Project deviations conform to the Project as approved. Project deviations may require Planning Director approval for changes to the permit or further California Environmental Quality Act (CEQA) environmental review, or both. Any Project deviation that is implemented without requisite County review and approval(s) may constitute a violation of the conditions of this permit and applicable law.

The Project description is as follows:

Modification of CUP 5152 to authorize the continued use, operation, and maintenance of an existing stealth WCF for an additional 10-year period. The WCF consists of a 39-foothigh slimline pole with four (4) 4-foot-long x 8-inches-wide panel antennae. The WCF also consist of:

- One (1) 230-square-foot equipment cabinet at ten (10) feet in height;
- One (1) 30 Kw liquid petroleum gas powered emergency generator on a 28-square-foot concrete pad;
- One (1) 499-gallon LPG tank on a 45-square-foot concrete slab; and
- One (1) 6-foot masonry wall.

The WCF would be unmanned and automated, except for occasional periodic maintenance visits that would occur once per month. The WCF would operate 24 hours per day. Water service is not required to operate or maintain the proposed project, and no exterior lighting or grading is proposed. There are no proposed operational or physical changes to the existing WCF.

The development, use, and maintenance of the property, the size, shape, arrangement, and location of structures, parking areas and landscape areas, and the protection and preservation of resources shall conform to the project description above and all approved

County of Ventura
Planning Director Hearing
PL21-0029
Exhibit 5 - Draft Conditions of Approval

**Date of Approval:** 

Permittee: Verizon Wireless Location: 7251 Pacific Coast

Highway

Page 2 of 14

County land use hearing exhibits in support of the Project and conditions of approval below.

#### 2. <u>Site Maintenance</u>

**Purpose:** To ensure that the Project site is maintained in a neat and orderly manner so as not to create any hazardous conditions or unsightly conditions which are visible from outside of the Project site.

**Requirement:** The Permittee shall maintain the Project site in a neat and orderly manner, and in compliance with the Project description set forth in Condition No. 1. Only equipment and/or materials which the Planning Director determines to substantially comply with the Project description shall be stored within the Project site during the life of the Project.

**Documentation:** The Permittee shall maintain the Project site in compliance with Condition No. 1 and the approved plans for the Project.

**Timing:** The Permittee shall maintain the Project site in a neat and orderly manner and in compliance with Condition No. 1 throughout the life of the Project.

**Monitoring and Reporting:** The County Building Inspector, Public Works Agency Grading Inspector, Fire Marshall, and/or Planning Division staff has the authority to conduct periodic site inspections to ensure the Permittee's ongoing compliance with this condition consistent with the requirements of § 8183-5 of the Ventura County Coastal Zoning Ordinance.

#### 3. <u>CUP Modification</u>

Prior to undertaking any operational or construction-related activity which is not expressly described in these conditions, the Permittee shall first contact the Planning Director to determine if the proposed activity requires a modification of this CUP. The Planning Director may, at the Planning Director's sole discretion, require the Permittee to file a written and/or mapped description of the proposed activity in order to determine if a CUP modification is required. If a CUP modification is required, the modification shall be subject to:

- The modification approval standards of the Ventura County Ordinance Code in effect at the time the modification application is acted on by the Planning Director; and
- b. Environmental review, as required pursuant to the California Environmental Quality Act (CEQA; California Public Resources Code, §§ 21000-21178) and the State CEQA Guidelines (California Code of Regulations, Title 14, Chapter 3, §15000-15387), as amended from time to time.

**Date of Approval:** 

Permittee: Verizon Wireless Location: 7251 Pacific Coast

Highway

Page 3 of 14

### 4. Acceptance of Conditions and Schedule of Enforcement Responses

The Permittee's acceptance of this CUP and/or commencement of construction and/or operations under this CUP shall constitute the Permittee's formal agreement to comply with all conditions of this CUP. Failure to abide by and comply with any condition of this CUP shall constitute grounds for enforcement action provided in the Ventura County Coastal Zoning Ordinance (Article 13), which shall include, but is not limited to, the following:

- a. Public reporting of violations to the Planning Commission and/or Board of Supervisors;
- b. Suspension of the permitted land uses (Condition No. 1);
- c. Modification of the CUP conditions listed herein;
- d. Recordation of a "Notice of Noncompliance" on the deed to the subject property;
- e. The imposition of civil administrative penalties; and/or
- f. Revocation of this CUP.

The Permittee is responsible for being aware of and complying with the CUP conditions and all applicable federal, state, and local laws and regulations.

#### 5. <u>Time Limits</u>

- a. Use inauguration:
  - (1) The approval decision for this CUP becomes effective upon the expiration of the 10-day appeal period following the approval decision/date on which the Board of Supervisors rendered the decision on the Project, or when any appeals of the decision are finally resolved. Once the approval decision becomes effective, the Permittee must obtain a Zoning Clearance for use inauguration in order to initiate the land uses set forth in Condition No. 1.
  - (2) This CUP shall expire and become null and void if the Permittee fails to obtain a Zoning Clearance for use inauguration within one year see the Ventura County Coastal Zoning Ordinance (§ 8181-7.7) from the date the approval decision of this CUP becomes effective. The Planning Director may grant a one-year extension of time to the Permittee in order to obtain the Zoning Clearance for use inauguration if the Permittee can demonstrate to the satisfaction of the Planning Director that the Permittee has made a diligent effort to implement the Project, and the Permittee has requested the time extension in writing at least 30 days prior to the one year expiration date.
  - (3) Prior to the issuance of the Zoning Clearance for use inauguration, all fees and charges billed to that date by any County agency, as well as any fines, penalties, and sureties, must be paid in full. After issuance of the Zoning Clearance for use

**Date of Approval:** 

Permittee: Verizon Wireless Location: 7251 Pacific Coast

Highway

Page 4 of 14

inauguration, any final billed processing fees must be paid within 30 days of the billing date or the County may revoke this CUP.

- b. Permit Life or Operations Period: This CUP will expire on [insert actual date—do not use 5, 10, etc. years after approval]. The lack of additional notification of the expiration date provided by the County to the Permittee shall not constitute grounds to continue the uses that are authorized by this CUP after the CUP expiration date. The uses authorized by this CUP may continue after the CUP expiration date if:
  - (1) The Permittee has filed a permit modification application pursuant to § 8181-10.4 of the Ventura County Coastal Zoning Ordinance prior to [expiration date]; and
  - (2) The County decision-maker grants the requested modification.

The uses authorized by this CUP may continue during processing of a timely-filed modification application in accordance with § 8181-5.7 of the Ventura County Coastal Zoning Ordinance.

6. <u>Documentation Verifying Compliance with Other Agencies' Requirements Related</u> to this CUP

**Purpose:** To ensure compliance with, and notification of, federal, state, and/or local government regulatory agencies that have requirements that pertain to the Project (Condition No. 1, above) that is the subject of this CUP.

**Requirement:** Upon the request of the Planning Director, the Permittee shall provide the Planning Division with documentation (e.g., copies of permits or agreements from other agencies, which are required pursuant to a condition of this CUP) to verify that the Permittee has obtained or satisfied all applicable federal, state, and local entitlements and conditions that pertain to the Project.

**Documentation:** The Permittee shall provide this documentation to Planning Division staff in the form that is acceptable to the agency issuing the entitlement or clearance, to be included in the Planning Division Project file.

**Timing:** The documentation shall be submitted to the Planning Division prior to the issuance of the Zoning Clearance for use inauguration.

**Monitoring and Reporting:** The Planning Division maintains the documentation provided by the Permittee in the respective Project file. In the event that the federal, state, or local government regulatory agency prepares new documentation due to changes in the Project or the other agency's requirements, the Permittee shall submit the new documentation within 30 days of receipt of the documentation from the other agency.

**Date of Approval:** 

Permittee: Verizon Wireless Location: 7251 Pacific Coast

Highway

Page 5 of 14

#### 7. Notice of CUP Requirements and Retention of CUP Conditions On Site

**Purpose:** To ensure full and proper notice of these CUP conditions affecting the use of the subject property.

**Requirement:** Unless otherwise required by the Planning Director, the Permittee shall notify, in writing, the Property Owner(s) of record, contractors, and all other parties and vendors who regularly conduct activities associated with the Project, of the pertinent conditions of this CUP.

**Documentation:** The Permittee shall [maintain a current set of CUP conditions and exhibits at the project site or, in the case of projects where this is impractical (e.g., telecommunication sites), use "present to the Planning Division staff copies of the conditions, upon Planning Division staff's request."].

**Timing:** Prior to issuance of a Zoning Clearance for use inauguration and throughout the life of the Project.

**Monitoring and Reporting:** The Planning Division has the authority to conduct periodic site inspections to ensure ongoing compliance with this condition consistent with the requirements of § 8183-5 of the Ventura County Coastal Zoning Ordinance.

#### 8. Recorded Notice of Land Use Entitlement

**Purpose:** The Permittee shall record a "Notice of Land Use Entitlement" form and the conditions of this CUP with the deed for the subject property that notifies the current and future Property Owner(s) of the conditions of this CUP.

**Requirement:** The Permittee shall sign, have notarized, and record with the Office of the County Recorder, a "Notice of Land Use Entitlement" form furnished by the Planning Division and the conditions of this CUP, with the deed of the property that is subject to this CUP.

**Documentation:** Recorded "Notice of Land Use Entitlement" form and conditions of this CUP.

**Timing:** The Permittee shall record the "Notice of Land use Entitlement" form and conditions of this CUP, prior to issuance of a Zoning Clearance for use inauguration.

**Monitoring and Reporting:** The Permittee shall return a copy of the recorded "Notice of Land Use Entitlement" form and conditions of this CUP to Planning Division staff to be included in the Project file.

Draft Conditions for Case No. PL21-0029 Permittee: Verizon Wireless Date of Public Hearing: July 28, 2022 Location: 7251 Pacific Coast

**Date of Approval:** 

Page 6 of 14

Highway

#### 9. <u>Financial Responsibility for Compliance Monitoring and Enforcement</u>

a. Cost Responsibilities: The Permittee shall bear the full costs of all County staff time, materials, and County-retained consultants associated with condition compliance review and monitoring, CEQA mitigation monitoring, other permit monitoring programs, and enforcement activities, actions, and processes conducted pursuant to the Ventura County Coastal Zoning Ordinance (§ 8183-5) related to this CUP. Such condition compliance review, monitoring and enforcement activities may include (but are not limited to): periodic site inspections; preparation, review, and approval of studies and reports; review of permit conditions and related records; enforcement hearings and processes; drafting and implementing compliance agreements; and attending to the modification, suspension, or revocation of permits. Costs will be billed at the rates set forth in the Planning Division or other applicable County Fee Schedule, and at the contract rates of County-retained consultants, in effect at the time the costs are incurred.

#### b. Establishment of Revolving Compliance Account:

Pursuant to the requirements of CUP 5152, the Resource Management Agency created Condition Compliance Case No. CC06-0100 to cover the costs associated with condition compliance review, monitoring, and enforcement activities, and any duly-imposed civil administrative penalties, regarding CUP 5152. The Planning Division will continue to use Condition Compliance Case No. CC06-0100 to cover the costs associated with condition compliance review, monitoring, and enforcement activities described in subsection 9.a (above), and any duly-imposed civil administrative penalties regarding this CUP.

Within 10 calendar days of the effective date of the final decision approving this CUP, the Permittee shall submit a new, updated, and completed reimbursement agreement for Condition Compliance Case No. CC06-0100, in a form provided by the Planning Division, obligating the Permittee to pay all condition compliance review, monitoring, and enforcement costs, and any civil administrative penalties, subject to the Permittee's right to challenge all such charges and penalties prior to payment.

c. Billing Process: The Permittee shall pay all Planning Division invoices within 30 days of receipt thereof. Failure to timely pay an invoice shall subject the Permittee to late fees and charges set forth in the Planning Division Fee Schedule, and shall be grounds for suspension, modification, or revocation of this CUP. The Permittee shall have the right to challenge any charge or penalty prior to payment.

Date of Approval:

Permittee: Verizon Wireless Location: 7251 Pacific Coast

Highway

Page 7 of 14

#### 10. Defense and Indemnification

- a. The Permittee shall defend, at the Permittee's sole expense with legal counsel acceptable to the County, against any and all claims, actions, or proceedings against the County, any other public agency with a governing body consisting of the members of the County Board of Supervisors, or any of their respective board members, officials, employees and agents (collectively, "Indemnified Parties") arising out of or in any way related to the County's issuance, administration, or enforcement of this CUP. The County shall promptly notify the Permittee of any such claim, action or proceeding and shall cooperate fully in the defense.
- b. The Permittee shall also indemnify and hold harmless the Indemnified Parties from and against any and all losses, damages, awards, fines, expenses, penalties, judgments, settlements, or liabilities of whatever nature, including but not limited to court costs and attorney fees (collectively, "Liabilities"), arising out of or in any way related to any claim, action or proceeding subject to subpart (a) above, regardless of how a court apportions any such Liabilities as between the Permittee, the County, and/or third parties.
- c. Except with respect to claims, actions, proceedings, and Liabilities resulting from an Indemnified Party's sole active negligence or intentional misconduct, the Permittee shall also indemnify, defend (at Permittee's sole expense with legal counsel acceptable to County), and hold harmless the Indemnified Parties from and against any and all claims, actions, proceedings, and Liabilities arising out of, or in any way related to, the construction, maintenance, land use, or operations conducted pursuant to this CUP, regardless of how a court apportions any such Liabilities as between the Permittee, the County, and/or third parties. The County shall promptly notify the Permittee of any such claim, action, or proceeding and shall cooperate fully in the defense.
- d. Neither the issuance of this CUP, nor compliance with the conditions hereof, shall relieve the Permittee from any responsibility otherwise imposed by law for damage to persons or property; nor shall the issuance of this CUP serve to impose any liability upon the Indemnified Parties for injury or damage to persons or property.

#### 11. Invalidation of Condition(s)

If any of the conditions or limitations of this CUP are held to be invalid in whole or in part by a court of competent jurisdiction, that holding shall not invalidate any of the remaining CUP conditions or limitations. In the event that any condition imposing a fee, exaction, dedication, or other mitigation measure is challenged by the Permittee in an action filed in a court of competent jurisdiction, or threatened to be filed therein, the Permittee shall be required to fully comply with this CUP, including without limitation, by remitting the fee,

**Date of Approval:** 

Permittee: Verizon Wireless Location: 7251 Pacific Coast

Highway

Page 8 of 14

exaction, dedication, and/or by otherwise performing all mitigation measures being challenged. This CUP shall continue in full force unless, until, and only to the extent invalidated by a final, binding judgment issued in such action.

If a court of competent jurisdiction invalidates any condition in whole or in part, and the invalidation would change the findings and/or the mitigation measures associated with the approval of this CUP, at the discretion of the Planning Director, the Planning Commission may review the project and impose substitute feasible conditions/mitigation measures to adequately address the subject matter of the invalidated condition. The Planning Commission shall make the determination of adequacy. If the Planning Commission cannot identify substitute feasible conditions/mitigation measures to replace the invalidated condition, and cannot identify overriding considerations for the significant impacts that are not mitigated to a level of insignificance as a result of the invalidation of the condition, then this CUP may be revoked.

#### 12. Consultant Review of Information and Consultant Work

The County and all other County permitting agencies for the Project have the option of referring any and all special studies that these conditions require to an independent and qualified consultant for review and evaluation of issues beyond the expertise or resources of County staff.

Prior to the County engaging any independent consultants or contractors pursuant to the conditions of this CUP, the County shall confer in writing with the Permittee regarding the necessary work to be contracted, as well as the estimated costs of such work. Whenever feasible, the County will use the lowest responsible bidder or proposer. Any decisions made by County staff in reliance on consultant or contractor work may be appealed pursuant to the appeal procedures contained in the Ventura County Zoning Ordinance Code then in effect.

The Permittee may hire private consultants to conduct work required by the County, but only if the consultant and the consultant's proposed scope-of-work are first reviewed and approved by the County. The County retains the right to hire its own consultants to evaluate any work that the Permittee or a contractor of the Permittee undertakes. In accordance with Condition No. 12 above, if the County hires a consultant to review any work undertaken by the Permittee, or hires a consultant to review the work undertaken by a contractor of the Permittee, the hiring of the consultant will be at the Permittee's expense.

#### 13. Relationship of CUP Conditions, Laws, and Other Entitlements

The Permittee shall implement the Project in compliance with all applicable requirements and enactments of federal, state, and local authorities. In the event of conflict between various requirements, the more restrictive requirements shall apply. In the event the

**Date of Approval:** 

Permittee: Verizon Wireless Location: 7251 Pacific Coast

Highway

Page 9 of 14

Planning Director determines that any CUP condition contained herein is in conflict with any other CUP condition contained herein, when principles of law do not provide to the contrary, the CUP condition most protective of public health and safety and environmental resources shall prevail to the extent feasible.

No condition of this CUP for uses allowed by the Ventura County Ordinance Code shall be interpreted as permitting or requiring any violation of law, lawful rules, or regulations, or orders of an authorized governmental agency. Neither the approval of this CUP, nor compliance with the conditions of this CUP, shall relieve the Permittee from any responsibility otherwise imposed by law for damage to persons or property.

#### 14. Contact Person

**Purpose:** To designate a person responsible for responding to complaints.

**Requirement:** The Permittee shall designate a contact person(s) to respond to complaints from citizens and the County which are related to the permitted uses of this CUP. The designated contact person shall be available, via telecommunication, 24 hours a day.

**Documentation:** The Permittee shall provide the Planning Director with the contact information (e.g., name and/or position title, address, business and cell phone numbers, and email addresses) of the Permittee's field agent who receives all orders, notices, and communications regarding matters of condition and code compliance at the Project site.

**Timing:** Prior to the issuance of a Zoning Clearance for use inauguration, the Permittee shall provide the Planning Division the contact information of the Permittee's field agent(s) for the Project file. If the address or phone number of the Permittee's field agent(s) should change, or the responsibility is assigned to another person, the Permittee shall provide Planning Division staff with the new information in writing within three calendar days of the change in the Permittee's field agent.

**Monitoring and Reporting:** The Planning Division maintains the contact information provided by the Permittee in the Project file. The Planning Division has the authority to periodically confirm the contact information consistent with the requirements of § 8183-5 of the Ventura County Coastal Zoning Ordinance.

#### 15. Reporting of Major Incidents

**Purpose:** To ensure that the Planning Director is notified of major incidents associated with, or resulting from, the Project.

**Requirement:** The Permittee shall immediately notify the Planning Director by telephone, email, FAX, and/or voicemail of any incidents (e.g., fires, explosions, spills, landslides, or

Date of Approval:

Permittee: Verizon Wireless Location: 7251 Pacific Coast

Highway

Page 10 of 14

slope failures) that could pose a hazard to life or property inside or outside the Project Site.

**Documentation:** Upon request of any County agency, the Permittee shall provide a written report of any incident that shall include, but is not limited to: a description of the facts of the incident; the corrective measures used, if any; and the steps taken to prevent a recurrence of the incident.

**Timing:** The Permittee shall provide the written report to the requesting County agency and Planning Division within seven days of receiving the request.

**Monitoring and Reporting:** The Planning Division maintains any documentation provided by the Permittee related to major incidents in the Project file.

#### 16. Change of Permittee

**Purpose:** To ensure that the Planning Division is properly and promptly notified of any change of Permittee.

**Requirement:** The Permittee shall file, as an initial notice with the Planning Director, the new name(s), address(es), telephone/FAX number(s), and email addresses of the new owner(s), lessee(s), operator(s) of the permitted uses, and the company officer(s). The Permittee shall provide the Planning Director with a final notice once the transfer of ownership and/or operational control has occurred.

**Documentation:** The initial notice must be submitted with the new Permittee's contact information. The final notice of transfer must include the effective date and time of the transfer and a letter signed by the new Property Owner(s), lessee(s), and/or operator(s) of the permitted uses acknowledging and agreeing to comply with all conditions of this CUP.

**Timing:** The Permittee shall provide written notice to the Planning Director 10 calendar days prior to the change of ownership or change of Permittee. The Permittee shall provide the final notice to the Planning Director within 15 calendar days of the effective date of the transfer.

**Monitoring and Reporting:** The Planning Division maintains notices submitted by the Permittee in the Project file and has the authority to periodically confirm the information consistent with the requirements of § 8183-5 of the Ventura County Coastal Zoning Ordinance.

#### 17. Landscaping and Screening

**Purpose:** To comply with the County's landscaping and screening requirements.

**Date of Approval:** 

Permittee: Verizon Wireless Location: 7251 Pacific Coast

Highway

Page 11 of 14

**Requirement:** The Permittee shall retain a landscape architect to prepare a landscape plan that complies with the requirements of this condition and the California Department of Water Resources Model Water Efficient Landscape Ordinance (MWELO).

Landscaping Objectives: The Permittee must install and maintain landscaping and screening that serves the following functions:

- a. Screens undesirable views, incompatible land uses or uses in natural settings. The Permittee must install landscaping and screening to screen the existing WCF from Highway 101 once the vegetation located between the facility and Highway 101 no longer exist on site or the surrounding vegetation no longer screens the facility from view from Highway 101, as determined by the Planning Director.
- b. Ensures compatibility with community character. The Permittee must install landscaping that visually integrates the development with the character of the surrounding community.

Landscaping Design: The Permittee shall design all landscaping such that the landscaping requires minimal amounts of water and uses required water efficiently, in accordance with the water efficiency requirements of the Landscape Design Criteria, and must achieve the following design objectives:

- a. Use Available Non-Potable Sources of Water. The landscaping must involve the harvesting and/or use of alternative, non-potable sources of water, including stormwater, reclaimed water, and gray water, if available to the Project site.
- b. Protection of Solar Access. The Permittee must design the landscaping to avoid the introduction of vegetation that would now or in the future cast substantial shadow on existing solar collectors or photovoltaic cells or impair the function of a nearby building using passive solar heat collection.
- c. Create Viable Growing Environment. The landscape design must address the needs of the plants to ensure their health, long-term viability, and protection.
- d. Plant material installed in the fuel modification zone must be fire resistant.

**Documentation:** The Permittee shall submit three sets of a draft landscape plan to the Planning Division for review and approval. A California registered landscape architect (or other qualified individual as approved by the Planning Director) shall prepare the landscape plan, demonstrating compliance with the requirements set forth in this condition (above), § 8178-8 (Water Efficient Landscaping Requirements) Coastal Zoning Ordinance. The landscape architect responsible for the work shall stamp the plan. After landscape installation, the Permittee shall submit to Planning Division staff a statement from the project landscape architect that the Permittee installed all landscaping as shown

Date of Approval:

Permittee: Verizon Wireless Location: 7251 Pacific Coast

Highway

Page 12 of 14

on the approved landscape plan. Prior to installation of the landscaping, the Permittee must obtain the Planning Director's approval of any changes to the landscape plans that affect the character or quantity of the plant material or irrigation system design.

**Timing:** The Permittee shall submit the landscape plan to the Planning Division for review and approval prior to issuance of a Zoning Clearance for Grading or Construction. Landscaping installation and maintenance activities shall occur according to the timing requirements set forth in § 8178-8.9.3 of the Coastal Zoning Ordinance.

Monitoring and Reporting: Landscaping shall be maintained for the life of the permit. Landscaping approval/installation and verification shall occur after the Permittee submits the Certificate of Completion for the landscape installation. County staff shall then conduct an onsite inspection to verify that the landscaping was installed as required by the approved landscape plan as set forth in § 8178-8.9.2(a)(2) or the Coastal Zoning Ordinance. Monitoring activities, and enforcement activities shall occur according to the procedures set forth § 8178-8.9.3 or the Coastal Zoning Ordinance. The Planning Division maintains the landscape plans and statement by the landscape architect in the Project file.

#### 18. Removal of Facility upon Abandonment of Use or Expiration of Permit

**Purpose:** In compliance with § 8181-5.8 of the Ventura County Coastal Zoning Ordinance and in order to ensure that the use of the subject property remains compatible with existing and potential uses of other property within the general area, the communication facility shall be removed if this CUP expires or if the facility is abandoned.

**Requirement:** Upon the expiration of this CUP, or abandonment of the use of the communication facility, the Permittee shall:

- a. notify the County that the Permittee has discontinued the use of the facility;
- b. remove the facility and all appurtenant structures; and
- c. restore the premises to the conditions existing prior to the issuance of the CUP, to the extent feasible as determined by the Planning Director.

In the event that the Permittee fails to perform the required actions, the Property Owner shall be responsible for compliance with the requirements set forth in this condition. The facility shall be considered to be abandoned if it has not been in use for 12 continuous months.

**Documentation:** The Permittee shall provide photos of the site after restoration is completed, to the County Planning Division.

Date of Approval:

Permittee: Verizon Wireless Location: 7251 Pacific Coast

Highway

Page 13 of 14

**Timing:** The Permittee shall complete the notification, removal, and restoration activities within 60 days of the expiration of this CUP, or abandonment of the use, unless the Planning Director grants (in writing) additional time.

**Monitoring and Reporting:** The Planning Division has the authority to conduct periodic site inspections to ensure compliance with this condition consistent with the requirements of § 8183-5 of the Ventura County Coastal Zoning Ordinance.

#### **Environmental Health Division (EHD) Conditions**

#### 19. Hazardous Materials Management

**Purpose:** To comply with the California Code of Regulations Title 22, Division 4.5, California Health and Safety Code chapter 6.95; and Ventura County Ordinance Code, and to ensure the safe storage, handling, and disposal of any potentially hazardous material and/or waste.

**Requirement:** The Permittee shall submit a hazardous materials business plan (HMBP) to the Environmental Health Division/Certified Unified Program Agency (Ventura CUPA) for storage of hazardous materials above reporting thresholds (200 cubic feet gas, 55 gallons liquid, 500 pounds solid). If hazardous wastes are generated, an EPA ID number issued by the California Department of Toxic Substances Control must be obtained and maintained in active status.

**Documentation:** A completed HMBP must be submitted to the Ventura CUPA electronically through the California Environmental Reporting System.

**Timing:** HMBP must be submitted through CERS annually, and whenever there is a change to the type, quantity, or location of the hazardous materials. EPA ID number must be renewed annually.

**Monitoring and Reporting:** Ongoing compliance with requirements shall be accomplished through field inspection by Ventura CUPA staff.

#### OTHER VENTURA COUNTY AGENCIES

#### **Ventura County Fire Protection District (VCFPD) Conditions**

#### 20. Fire Code Permits

**Purpose:** To comply with the requirements of the Ventura County Fire Code.

**Requirement:** The Permittee shall obtain all applicable Fire Code permits.

Date of Approval:

Permittee: Verizon Wireless Location: 7251 Pacific Coast

Highway

Page 14 of 14

**Documentation:** A signed copy of the Fire Code permit(s).

**Timing:** The Permittee shall submit a Fire Code permit application along with required documentation/plans to the Fire Prevention Bureau for approval before final occupancy, installation and/or use of any item/system requiring a Fire Code permit.

**Monitoring and Reporting:** A copy of the approved Fire Code permits shall be kept on file with the Fire Prevention Bureau. The Fire Prevention Bureau shall conduct a final inspection to ensure that the requirements of the Fire Code permit are installed according to the approved plans. Unless a modification is approved by the Fire Prevention Bureau, the Permittee, and their successors in interest, shall maintain the conditions of the Fire Code permit for the life of the development.

