

County of Ventura • Resource Management Agency 800 S. Victoria Avenue, Ventura, CA 93009 • (805) 654-2478 • www.vcrma.org/divisions/planning

# ANTHEMNET PIRU CITRUS WIRELESS FACILITY CONDITIONAL USE PERMIT (CUP), CASE NO. PL22-0069

# A. PROJECT INFORMATION

- **1. Request**: The applicant requests that a Conditional Use Permit (CUP) be granted to authorize the installation, operation, and maintenance of a wireless communication facility (WCF) for a 10-year period.
- 2. Applicant: Anthemnet, 5944 Luther Lane, Suite 725, Dallas, TX, 75225
- 3. Property Owner: Fillmore-Piru Citrus Association, P.O Box 350, Piru, CA, 93040
- **4. Applicant's Representative:** Jesse Gilholm c/o Network Connex, 867 East Front Steet, Suite A, Ventura, CA, 93001
- **5. Decision-Making Authority:** Pursuant to the Ventura County Non-Coastal Zoning Ordinance (NCZO) (Section 8105-4 and Section 8111-1.2 et seq.), the Planning Director is the decision-maker for the requested CUP.
- 6. Project Site Size, Location, and Parcel Number: The 11.63-acre project site is located at 357 North Main Street, in the community of Piru, in the unincorporated area of Ventura County. The Tax Assessor's parcel number for the parcel that comprises the project site is 056-0-170-090.

# 7. Project Site Land Use and Zoning Designations:

- a. <u>Countywide General Plan Land Use Map Designation</u>: Urban
- b. <u>Zoning Designation</u>: M2-10,000 (Limited Industrial, 10,000 square foot minimum lot size)
- c. <u>Piru Area Plan Designation</u>: Industrial

# 8. Adjacent Zoning and Land Uses/Development:

Location in Relation to the Project Site	Zoning	Land Uses/Development
North	RE-10,000 sq. ft. (Rural Exclusive, 10,000 square foot minimum lot size)	Residential
East	RPD-6 du/ac (Residential Planned Development, 6 dwelling units per acre)	Residential
South	RPD-6 du/ac (Residential Planned Development, 6 dwelling units per acre)	Residential
West	AE-40 ac (Agricultural Exclusive, 40-acre minimum lot size)	Agricultural Operations

- **9. History:** The subject property is currently used for a citrus fruit packing facility and related structures/activities. The requested CUP would authorize the construction, operation, and maintenance of a new WCF.
- **10.Project Description:** The applicant requests that a Conditional Use Permit (CUP) be granted to authorize the construction and operation of a new, stealth WCF for a 10-year period. The proposed WCF would be owned and operated by Anthemnet.

The stealth WCF would be installed within a 2,500-square foot lease area and be comprised of a 55-foot-tall faux Pine tree (60-feet to top of concealment elements) and associated ancillary equipment. The lease area would be enclosed within an 8-foot-high chain link fence. Two emergency generators are also proposed to be maintained within the lease area. The T-Mobile and Verizon equipment mounted on the faux Pine would include:

- Twelve Verizon panel antennas mounted at 51 feet above ground level;
- Six T-Mobile panel antennas mounted at 40-feet above grade level;
- 12 Remote Radio Units (RRUs) mounted behind the panel antennas;
- One 6-foot diameter microwave dish antenna.
- Five equipment cabinets ground mounted in lease area

The WCF will be unmanned, except for occasional periodic maintenance visits, and will operate 24 hours a day, 365 days per year. Access to the facility is available from Main Street, a public, paved road and up a private paved driveway. Water service is not required to operate or maintain the proposed project, and no exterior lighting or grading is proposed.

# B. CALIFORNIA ENVIRONMENTAL QUALITY ACT (CEQA) COMPLIANCE

Pursuant to CEQA (Public Resources Code Section 21000 et seq.) and the CEQA Guidelines (Title 14, California Code or Regulations, Division 6, Chapter 3, Section 15000 et seq.), the proposed project is subject to environmental review.

The State Legislature through the Secretary for Resources has found that certain classes of projects are exempt from CEQA environmental impact review because they do not have a significant effect on the environment. These projects are declared to be categorically exempt from the requirement for the preparation of environmental impact documents. The proposed project includes the installation, operation, and maintenance of a new, stealth WCF. The proposed project qualifies for Class 3 Categorical Exemption pursuant to Section 15303 (New Construction or Conversion of Small Structures) of the CEQA Guidelines.

Therefore, this project is categorically exempt pursuant to Section 15303 of the CEQA Guidelines.

# C. CONSISTENCY WITH THE GENERAL PLAN / OJAI VALLEY AREA PLAN

The proposed project has been analyzed to and determined to be consistent with all applicable General Plan and Piru Area Plan policies. A consistency analysis which evaluates the project's consistency with the policies of the General Plan is included as Exhibit 4 of this Staff Report.

# D. ZONING ORDINANCE COMPLIANCE

The proposed project is subject to the requirements of the Ventura County NCZO.

Pursuant to the requirements of the Ventura County NCZO Section 8105-4, the proposed use is allowed in the Light Industrial (M2) zone district with the granting of a CUP. Upon the granting of the CUP, the Permittee will be in compliance with the requirements of the Ventura County NCZO.

The proposed WCF is subject to the special use standards of the Ventura County NCZO (Section 8107-45.4). Table 1 lists the applicable special use standards and a description of whether the proposed project complies with the special use standards.

	S	pecial Use Standard		Complies?
Se	ection 8107-45.4(f)(4), Maximum Heigh		eight:	Yes, the project involves the construction and operation of a
	Type of Structure	Maximum Height		stealth, faux pine tree WCF
	Mono-Broadleafs	60 feet		with a maximum height of 60'
	Mono-Elm	60 feet		above grade level.
	Mono-Eucalyptus	80 feet		
	Mono-Palm	65 feet		
	Mono-Pine	80 feet		
All co fac	ection 8107-45.4(n), Ac l accessory equipment a mmunication facility sha cility from being promine aximum extent feasible.	associated with the ope all be located and scree	ened to prevent the	Yes, none of the accessory equipment is visible from offsite.
All ble	ection 8107-45.4(o), Co I wireless communicatio end in with the natural o aterials are prohibited.	n facilities shall use ma		Yes, the facility matches the color and look of the surrounding trees. No reflective materials will be used.

### Table 1 – Special Use Standards Consistency Analysis

Table 1 – Special Use Standards Consisten	icy Analysis
Special Use Standard	Complies?
Section 8107-45.4(p), Noise: All wireless communication facilities shall be operated and maintained to comply at all times with the noise standards outlined in Section 2.16 of the Ventura County General Plan Goals, Policies, and Programs.	Yes, the WCF will always be operated and maintained to comply with the Ventura County noise standards.
Section 8107-45.4(q), Landscape and Screening: The permit shall plant, irrigate, and maintain additional landscaping during the life of the permit when landscaping is deemed necessary to screen the wireless communication facility from being prominently visible from a public viewpoint. New landscaping shall not incorporate and invasive species, as defined by the California Invasive Plant Council (Cal-IPC) and shall be in conformance with Section 8106- 8.2.5.	Yes, the facility will be conditioned to screen the WCF from surrounding public viewpoints by newly planted pine trees.
<ol> <li>Section 8107-45.4(r), Security:         <ol> <li>Each Facility shall be designed to prevent unauthorized access, climbing, vandalism, graffiti and other conditions that would result in hazardous situations or visual blight. The approving authority may require the provision of warning signs, fencing, anti-climbing devices, or other techniques to prevent unauthorized access and vandalism.</li> </ol> </li> <li>All fences shall be constructed of materials and colors that blend in with the existing setting. The use of a chain link fence is prohibited within areas designated as Urban and Existing Community in the General Plan, and areas that are prominently visible from a public viewpoint, unless the chain link fence is fully screened.</li> </ol>	Yes, the facility is enclosed within an 8-foot-tall chain link fence with barbed wire surrounding the entire facility which prevents access and vandalism to the project site.
<ol> <li>Section 8107-45.4(s), Lighting:         <ol> <li>No facility may be illuminated unless specifically required by the FAA or other government agency.</li> <li>Any necessary security lighting shall be down-shielded and controlled to minimize glare or light levels directed at adjacent properties and to minimize impacts to wildlife.</li> </ol> </li> </ol>	Yes, the WCF would not be illuminated.
Section 8107-45.4(t), Signage: A permanent, weather-proof identification sign, subject to Planning Director approval, shall be displayed in a prominent location such as on the gate or fence surrounding the wireless communication facility or directly on the facility. The sign must identify the facility operator(s) and type of use, provide the operator's address, FCC-adopted standards, and specify a 24-hour telephone number at which the operator can be reached during an emergency.	Yes, the proposed WCF will be surrounded by a fence with signage indicating all necessary information related to the operation of the facility.

### Table 1 – Special Use Standards Consistency Analysis

	Table 1 – Special Use Standards Consister	
	Special Use Standard	Complies?
Sectio	n 8107-45.4(u), Access Roads:	Yes, the proposed WCF would be accessed by an existing
1.	Where feasible, wireless communication facility sites shall be accessed by existing public or private access roads and easements.	public road to a private driveway, maintained by the property owner, to the WCF location. No new roads are
2.	Wireless communication facility sites shall minimize the construction of new access roads, particularly when such roads are located in areas with steep slopes, agricultural resources, or biological resources as determined by the County's Initial Study Assessment Guidelines. When required, new access roads shall be designed to meet standards established by the Ventura County Public Works Agency and Ventura County Fire Department District.	proposed with this project.

## Table 1 – Special Use Standards Consistency Analysis

# E. CUP FINDINGS AND SUPPORTING EVIDENCE

The Planning Director must make certain findings in order to grant a CUP pursuant to Section 8111-1.2.1.1 of the Ventura County NCZO. The ability to make the required findings is evaluated below.

# 1. The proposed development is consistent with the intent and provisions of the County's General Plan and of Division 8, Chapters 1 and 2, of the Ventura County Ordinance Code [§ 8111-1.2.1.1.a].

Based on the information and analysis presented in Exhibit 4 and Section D of this staff report, the finding that the proposed development is consistent with the intent and provisions of the County's General Plan and of Division 8, Chapters 1 and 2, of the Ventura County Ordinance Code can be made.

# 2. The proposed development is compatible with the character of surrounding, legally established development [§ 8111-1.2.1.1.b].

The proposed facility would include a stealth, 55-foot-tall faux Pine tree and ancillary equipment. The faux Pine tree will be surrounded by newly planted Pine trees to screen the facility and will blend in with the existing native landscaping in the surrounding area. The equipment would be concealed by an 8-foot tall, chain link fence and located behind the packing plant building to eliminate public views from nearby roadways. The stealth design of the proposed facility serves to minimize the potential effect on the existing visual character of the general area.

Based on the above discussion, this finding can be made.

3. The proposed development would not be obnoxious or harmful, or impair the utility of neighboring property or uses [§ 8111-1.2.1.1.c].

The facility is expected to produce minimal noise with the operation of electrical equipment. The proposed emergency generators will be located within the lease area and will only be operable if the site loses power.

The proposed WCF would also not involve the storage of hazardous materials, except for the diesel fuel for the emergency generators. The minor volume of fuel would be stored in accordance with County and State regulations. The facility would be entirely contained within the 2,500 square foot fenced lease area with none of its components prominently discernible from outside viewpoints.

In summary, no aspect of the project has been identified that would be obnoxious or harmful or impair the use of adjacent property.

Based on the above discussion, this finding can be made.

# 4. The proposed development would not be detrimental to the public interest, health, safety, convenience, or welfare [§ 8111-1.2.1.1.d].

No adverse effect of the proposed project on the environment or the use of adjacent properties has been identified. Similarly, no effect of the project has been identified that would be detrimental to the public interest, health, safety, or welfare.

Based on the discussion above, this finding can be made.

# 5. The proposed development, if allowed by a Conditional Use Permit, is compatible with existing and potential land uses in the general area where the development is to be located [§ 8111-1.2.1.1.e].

The proposed facility would include a stealth, 60-foot-tall faux Pine tree and ancillary equipment housed in a small equipment area. The faux Pine tree will be surrounded by newly planted Pine trees and will blend in with the existing native landscaping in the surrounding area. The equipment would be concealed behind the citrus packing plant building to eliminate public views from nearby roadways. The stealth design of the proposed facility serves to minimize the potential effect on the existing visual character of the general area.

Given the Limited Industrial designation of the area and the existing use of the project site, a future change in land use in the area is not foreseeable at this time. Thus, the proposed WCF will be compatible with potential land uses in the general area.

Based on the above discussion, this finding can be made.

## 6. The proposed development is approved in accordance with the California Environmental Quality Act and all other applicable laws [Section 8111-1.2.1.1a.g].

The CUP involves the construction, use, and operation of a new WCF on the subject property. The project qualifies for a Class 3 Categorical Exemption pursuant to Section 15303 (New Construction of Small Structures) of the CEQA Guidelines.

Based on the discussion above, this finding can be made.

# F. PLANNING DIRECTOR HEARING NOTICE, PUBLIC COMMENTS, AND JURISDICTIONAL COMMENTS

On June 21, 2023, the project was presented to the Piru Neighborhood Council. The Piru Neighborhood Council voted 5-0 to approve the project as proposed.

The Planning Division provided public notice regarding the Planning Director hearing in accordance with the Government Code (§ 65091) and Ventura County NCZO (§ 8111-3.1). The Planning Division mailed notice on August 11, 2023 to owners of property within 300 feet of the property on which the project site is located and placed a legal ad in the Ventura County Star.

# G. RECOMMENDED ACTIONS

Based upon the analysis and information provided above, Planning Division Staff recommends that the Planning Director take the following actions:

- 1. **CERTIFY** that the Planning Director has reviewed and considered this staff report and all exhibits thereto and has considered all comments received during the public comment process;
- 2. **FIND** that this project is categorically exempt from CEQA pursuant to Section 15303 of the CEQA Guidelines.
- 3. **MAKE** the required findings to grant a CUP pursuant to Section 8111-1.2.1.1 of the Ventura County NCZO, based on the substantial evidence presented in Section E of this staff report and the entire record;
- 4. **GRANT** CUP Case No. PL22-0069, subject to the conditions of approval (Exhibit 5).
- 5. **SPECIFY** that the Clerk of the Planning Division is the custodian, and 800 S. Victoria Avenue, Ventura, CA 93009 is the location, of the documents and materials that constitute the record of proceedings upon which this decision is based.

The decision of the Planning Director is final unless appealed to the Planning Commission within 10 calendar days after the permit has been approved, conditionally approved, or denied (or on the following workday if the 10<sup>th</sup> day falls on a weekend or holiday). Any aggrieved person may file an appeal of the decision with the Planning Division. The Planning Division shall then set a hearing date before the Planning Commission to review the matter at the earliest convenient date.

If you have any questions concerning the information presented above, please contact Thomas Chaffee at (805) 654-2406 or <u>thomas.chaffee@ventura.org</u>.

Prepared by:

Reviewed by:

Thomas Chaffee

Thomas Chaffee, Case Planner Commercial and Industrial Permits Section Ventura County Planning Division

### EXHIBITS:

- Exhibit 2 Location Maps Exhibit 3 - Site Plans
- Exhibit 4 General Plan Consistency Analysis
- Exhibit 5 Conditions of Approval
- Exhibit 6 Photo Simulations

Jogs

Mindy Fogg, Manager Commercial/Industrial Permits Section Ventura County Planning Division





Ventura County,California Resource Management Agency GIS Development & Mapping Services Map Created on 07-13-2023 This aerial imagery is under the copyrights of Vexcel 2020

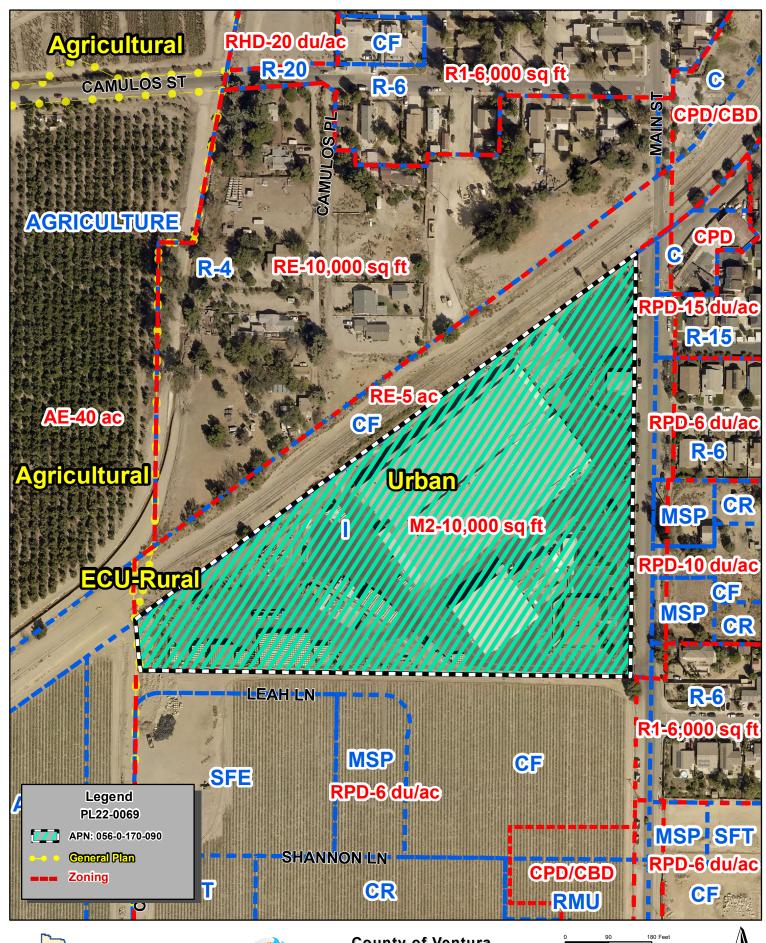


County of Ventura Planning Director Hearing Case No. PL22-0069 Exhibit 2 - Location Maps

claimer: This Map was created by the Ventura County Resour agement Agency, Mapping Services - GIS which is designed operated solely for the convenience of the County and relate is agencies. The County does no twarrant the accuracy of thi and no decision involving a risk of economic loss or physical y should be made in reliance thereon.

200 Feet





GIS COUNTY of VENTURA

Ventura County,California Resource Management Agency GIS Development & Mapping Services Map Created on 07-13-2023 This aerial imagery is under the copyrights of Pictometry Source: Pictometry, 2019

RMAGIS

County of Ventura Planning Director Hearing PL22-0069 General Plan & Zoning Map

Disclaimer: This Map was created by the Ventura County Resour Management Agency. Mapping Services - GIS which is designed and operated solely for the convenience of the County and related public agencies. The County does no twarrant the accuracy of this mapand no decision involving a risk of economic loss or physical injury should be made in reliance thereon.



Ventura County, California Resource Management Agency GIS Development & Mapping Services Map created on 07-13-2023 COUNTY of VENTURA



**Planning Director Hearing** APN: 056-0-170-090 PL22-0069 **Location Map** 

20,000 Feet

Disclaimer: This Map was created by the Ventura County Resource Management Agency, Mapping Services - GIS which is designed and operated solely for the convenience of the County and related public agencies. The County does no twarrant the accuracy of this mapand no decision involving a risk of economic loss or physical injury should be made in reliance thereon.





# PIRU

OVERALL HEIGHT: 60'-0"

# **PROJECT TEAM**

# **APPLICANT**

ANTHEMNET 5944 LUTHER LANE, SUITE 725 DALLAS, TX 75225 CONTACT: PATRICK INKMANN TELEPHONE: (949) 400-6368 PATRICKINKMANN@GMAIL.COM EMAIL:

# ARCHITECT

DCI PACIFIC 26 EXECUTIVE PARK, SUITE 170 **IRVINE**, CA 92614 TELEPHONE: (949) 475-1000

CONTACT: E-MAIL:

CONTACT:

E-MAIL: BOK@DCIPACIFIC.COM

D.K. DO, RA

DK@DCIPACIFIC.COM

JOHNOAH 'BOK' YU, RA

### UTILITY COORDINATOR: QUALTEK WIRELESS

CONTACT: JAY BURNS TELEPHONE: (714) 658-7895 PLANNING ANTHEMNET 5944 LUTHER LANE, SUITE 725

DALLAS, TX 75225 CONTACT: PATRICK INKMANN TELEPHONE: (949) 400-6368 PATRICKINKMANN@GMAIL.COM EMAIL:

SURVEYOR:

FLOYD SURVEYING 34006 GALLERON STREET TEMECULA, CA 92592 CONTACT: DAVID A. FLOYD TELEPHONE: (949) 200-0626

### **PROJECT SUMMARY** SHEET APPLICANT ASSESSOR'S PARCEL NUMBER ANTHEMNET APN: 056-0-170-090 5944 LUTHER LANE, SUITE 725 DALLAS, TX 75225 PATRICK INKMANN CONTACT: TELEPHONE: (949) 400-6368 PATRICKINKMANN@GMAIL.COM EMAIL: **PROPERTY OWNER:** FILLMORE-PIRU CITRUS ASSOCIATION OWNER: P.O. BOX 350 ADDRESS: PIRU, CA 93040 CONTACT: BRETT KIRKPATRICK, PRESIDENT/GENERAL MANAGER PHONE: (805) 521-1781 **PROPERTY INFORMATION** ANTHEMNET SITE NAME: PIRU HOWEE VERIZON SITE NAME: 357 MAIN STREET SITE ADDRESS: PIRU, CA 93040 COUNTY OF VENTURA JURISDICTION: S2 OCCUPANCY: TYPE OF CONSTRUCTION: V-B CURRENT ZONING: M2 (MEDIUM INDUSTRIAL) LATITUDE: 34°24'36.46" N (34.410128°) LONGITUDE: 118°47'51.95" W (-118.797765°) VICINITY MAP LOT AREA: GROSS: 516,159 SQ. FT. NET: EXISTING: 131,077 SQ. FT. NEW: 2,500 SQ. FT. TOTAL: 133,577 SQ. FT. Citrus View Dr Citrus View Dr CONSTRUCTION INFORMATION: AREA OF CONSTRUCTION: 'ANTHEMNET' PERMIT AREA (LEASE AREA): 2,500 SQ. FT. 'VERIZON' EQUIPMENT AREA: 271 SQ. FT. 'T-MOBILE' EQUIPMENT AREA: 183 SQ. FT. ADA COMPLIANCE: FACILITY IS UNMANNED AND NOT FOR HUMAN HABITATION. MACHINERY SPACES ARE EXEMPT FROM ACCESSIBILITY Sacramento St REQUIREMENTS PER THE CBC SECTION 11B-203.5. **PROJECT DISTRIBUTION** ANTHEMNET SHALL BE RESPONSIBLE FOR FURNISHING AND PAYING FOR ALL TELECOMMUNICATIONS AND ELECTRICAL INFRASTRUCTURE SPECIFICALLY INDICATED TO BE SUPPLIED BY ANTHEMNET TO SERVE VERIZON. VERIZON SHALL BE RESPONSIBLE FOR REIMBURSING ANTHEMNET FOR VERIZON'S PRO RATA SHARE OF THE DIRECT COSTS ASSOCIATED WITH INSTALLATION OF THE UTILITIES INFRASTRUCTURE DESCRIBED IN THE PREVIOUS SENTENCE BASED UPON THE NUMBER OF THEN CURRENT SUBLICENSEES USING SUCH UTILITIES INFRASTRUCTURE. ARCO 🙂 **GENERAL CONTRACTOR NOTES** NORTH DO NOT SCALE DRAWINGS **DRIVING DIRECTIONS** CONTRACTOR SHALL VERIFY ALL PLANS AND EXISTING DIMENSIONS AND CONDITIONS ON THE JOB SITE AND SHALL IMMEDIATELY NOTIFY THE ARCHITECT IN WRITING OF ANY DISCREPANCIES BEFORE PROCEEDING WITH THE WORK OR BE RESPONSIBLE FOR THE SAME. TO: 357 MAIN STREET PIRU, CA 93040 CODE COMPLIANCE 2019 CALIFORNIA ENERGY CODE 2019 CALIFORNIA MECHANICAL CODE 2019 CALIFORNIA BUILDING CODE 2019 CALIFORNIA PLUMBING CODE 2019 CALIFORNIA ELECTRICAL CODE 2019 CALIFORNIA FIRE CODE 2019 CALIFORNIA GREEN BUILDING CODE

IT WILL CONSIST OF THE FOLLOWING:

# ANTHEMNET

• (1) NEW 2,500 SQ. FT. CHAIN LINK FENCE AREA

# VERIZON:

- (3) NEW RAYCAP SURGE PROTECTORS AT ANTENNA LEVEL
- (1) NEW GPS ANTENNA
- (1) NEW DRY TYPE TRANSFORMER
- (3) NEW PINE TREES
- NEW HYBRID CABLES AND JUMPERS
- NEW UTILITY CONDUIT RUNS

# T-MOBILE:

- (6) NEW PANEL ANTENNAS ON NEW 'ANTHEMNET' MONOPINE
- (2) RBS EQUIPMENT CABINETS
- (1) GPS ANTENNA
- NEW HYBRID CABLES AND JUMPERS
- NEW UTILITY CONDUIT RUNS

Fillmore Piru Citru SITE<sup>2</sup> Tacos el capo NOT TO SCALE

# **PROJECT DESCRIPTION** THIS PROJECT IS AN UNMANNED TELECOMMUNICATION WIRELESS FACILITY. • (1) NEW 60' HIGH MONOPINE (12) NEW PANEL ANTENNAS ON NEW MONOPINE (6) NEW REMOTE RADIO UNITS (RRU) AT ANTENNA LEVEL • (1) NEW MICROWAVE DISH ON NEW MONOPINE (2) NEW EQUIPMENT CABINETS AND (1) FUTURE CABINET (1) NEW 30KW DC DIESEL STANDBY GENERATOR W/ 203 GAL. TANK CAPACITY • (6) NEW REMOTE RADIO UNITS (RRU) AT ANTENNA LEVEL • (1) NEW MICROWAVE DISH ON NEW 'ANTHEMNET' MONOPINE • (1) 25KW DIESEL GENERATOR W/ 54 GAL. TANK CAPACITY

FROM: VERIZON OFFICE

- START OUT GOING NORTHWEST ON VALLEY OAK DR
- TURN RIGHT ONTO VALLEY OAK DR
- TURN LEFT ONTO IRVINE CENTER DR TURN RIGHT ONTO JEFFREY RD
- TAKE THE RAMP ONTO I-5 N
- CONTINUE ON I-5 N • TAKE EXIT 172 FOR CA-126 W
- TURN LEFT ONTO CA-126 W
- TURN RIGHT ONTO MAIN ST DESTINATION WILL BE ON THE LEFT.

VERIZON	I WIRELESS SIGNA	<b>ATURE BLOCK</b>
DISCIPLINE:	SIGNATURE:	DATE:
RE VENDOR:		
A&E VENDOR:		
A&E COORDINATOR:		
UTILITY VENDOR:		
RF:		
RE:		
CE:		
EE:		
TRANSPORT:		



# HOWEE

# 357 MAIN STREET PIRU, CA 93040

SV13673A

T-1

BO1

BO2

A-1

A-2

A-3.1

A-3.2

A-4

A-5

D-1

L-1

I-01

**I-**02

I-03

LP-01

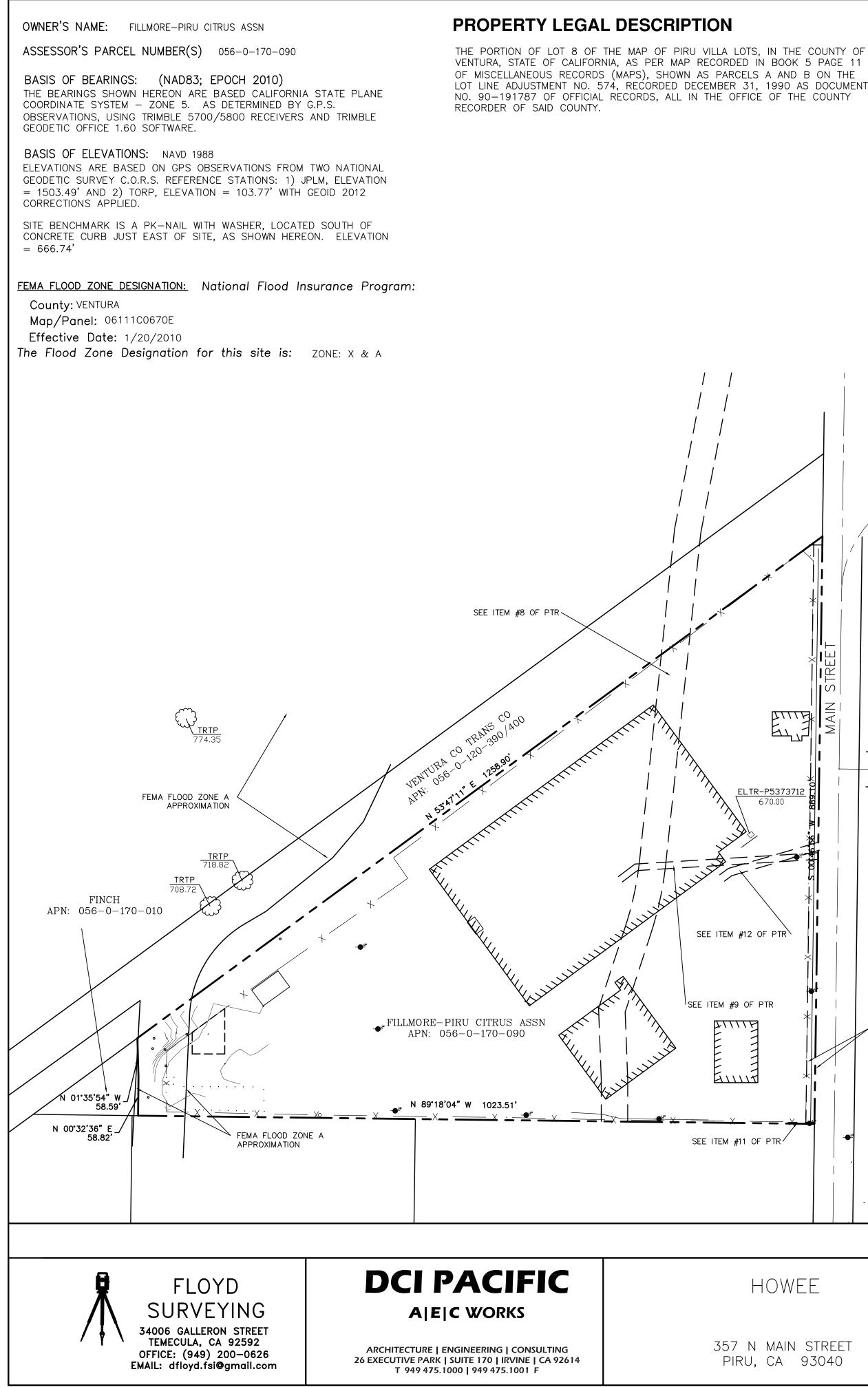
County of Ventura Planning Director Hearing Case No. PL22-0069 Exhibit 3 - Site Plans

DESCRIPTION	REV
TITLE, GENERAL COMMENTS, COA'S SHEETS	16
TOPOGRAPHIC SURVEY	3
TOPOGRAPHIC SURVEY	3
SITE PLAN WITH CONCEPTUAL LANDSCAPE PLAN	16
ENLARGED SITE PLANS	16
VERIZON EQUIPMENT AND ANTENNA LAYOUT PLANS	16
T-MOBILE EQUIPMENT AND ANTENNA LAYOUT PLANS	16
ELEVATIONS	16
ELEVATIONS	16
SPECIFICATIONS	16
LANDSCAPE AS-BUILT	9
IRRIGATION PLAN	9
ENLARGED IRRIGATION PLAN	9
IRRIGATION DETAILS	9
LANDSCAPE PLANTING PLAN	9
ZONING DRAWINGS	I

# ZUMING DRAWINGS

TO OBTAIN LOCATION OF PARTICIPANTS UNDERGROUND FACILITIES BEFORE YOU DIG IN CALIFORNIA (SOUTH), CALL DIG ALERT OLL FREE: 1-800-227-2600 OR www.digalert.org CALIFORNIA STATUTE **REQUIRES MIN OF 2** Know what's **below.** WORKING DAYS NOTICE Call before you dig. BEFORE YOU EXCAVATE





LUS HT

CITRUS VIEW DRIVE

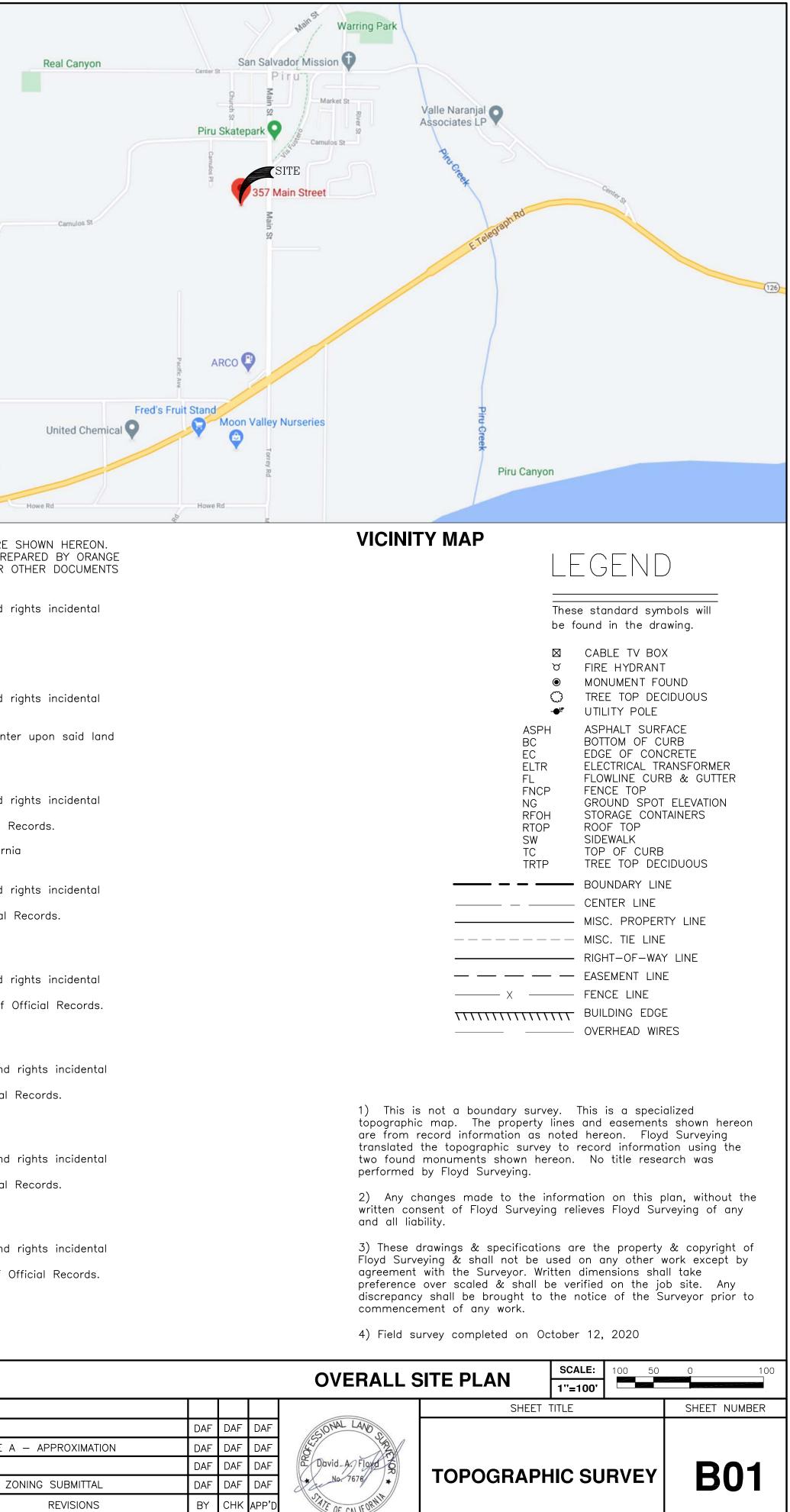
SEE ITEM #10 OF PTR

AN

TREE

l n in l





# TITLE REPORT NOTES

TITLE REPORT NOTES:

THE FOLLOWING EASEMENTS EFFECT SAID PARCEL AND ARE SHOWN HEREON. SEE PRELIMINARY TITLE REPORT NO. 100-2168764-68 PREPARED BY ORANGE COAST TITLE COMPANY AND DATED OCTOBER 1, 2020 FOR OTHER DOCUMENTS (NON-EASEMENTS) EFFECTING SAID PROPERTY.

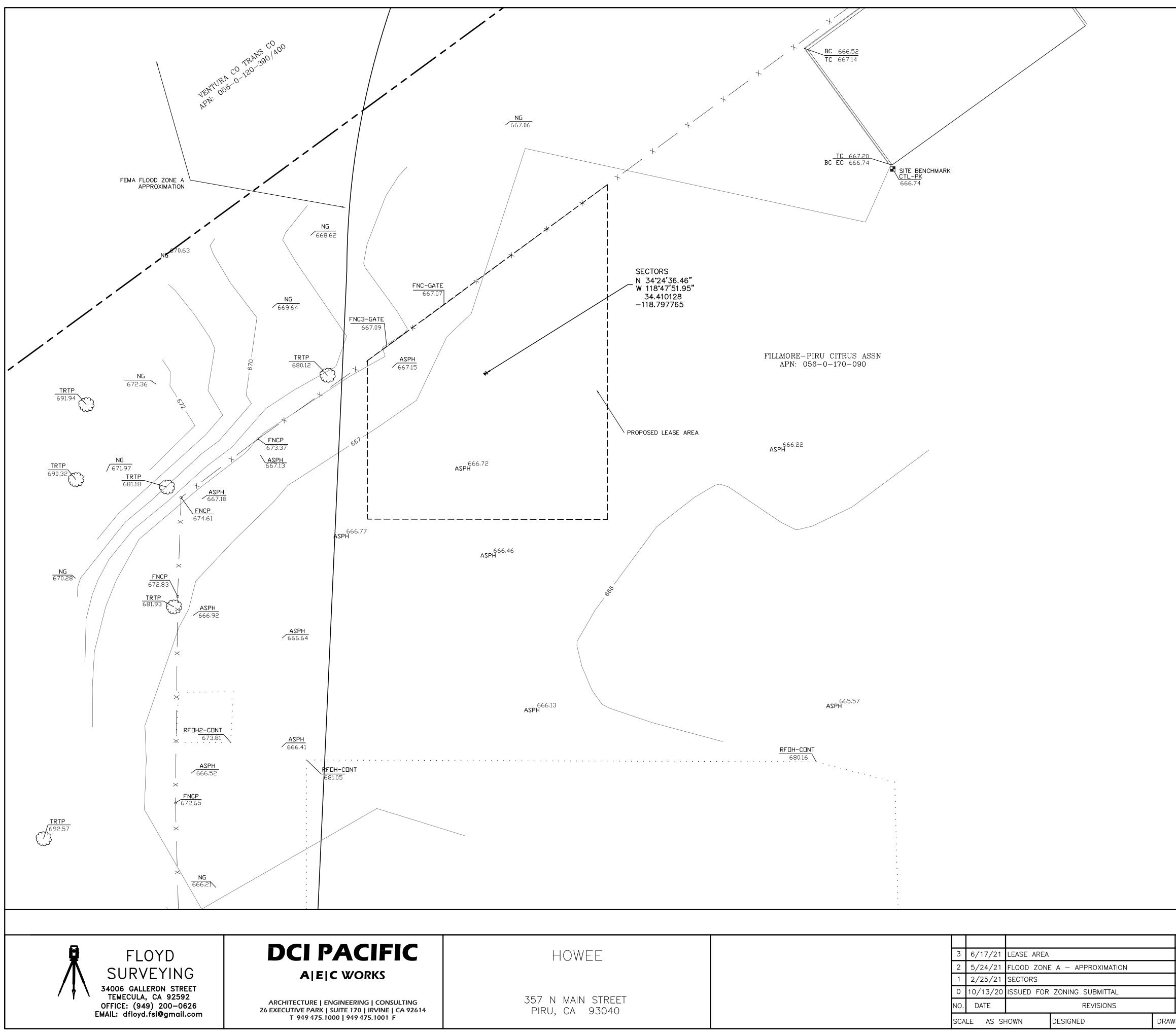
ITEM #5 - An easement for purposes herein stated, and rights incidental thereto as provided in an instrument Recorded: 04/06/1888 in Book 24 Page 131, of Deeds For: water pipelines and incidental purposes In favor of: Southern Pacific Branch Railway Company (EXACT LOCATION IS NOT DISCLOSED OF RECORD) ITEM #6 – An easement for purposes herein stated, and rights incidental thereto as provided in an instrument Recorded: 09/15/1900 in Book 68 Page 35, of Deeds For: water pipeline, water ditch, together with right to enter upon said land for repairing and incidental purposes In favor of: Piru Oil and Land Company (EXACT LOCATION IS NOT DISCLOSED OF RECORD) ITEM #7 – An easement for purposes herein stated, and rights incidental thereto as provided in an instrument Recorded: 2/18/1927 in Book 142 Page 138, of Official Records. For :public utilities and incidental purposes In favor of : Southern Counties Gas Company of California (EXACT LOCATION IS NOT DISCLOSED OF RECORD) ITEM #8 – An easement for purposes herein stated, and rights incidental thereto as provided in an instrument Recorded: 10/30/1939 in Book 577 Page 441, of Official Records. For :storm drain and incidental purposes In favor of : County of Ventura (AS SHOWN HEREON - DOES NOT CROSS PROJECT AREA) ITEM #9 – An easement for purposes herein stated, and rights incidental thereto as provided in an instrument Recorded: 8/29/1966 as Instrument No. 1966-43709, of Official Records. For : Public utilities and incidental purposes In favor of : Southern California Edison Company (AS SHOWN HEREON - DOES NOT CROSS PROJECT AREA)

ITEM #10 – An easement for purposes herein stated, and rights incidental thereto as provided in an instrument Recorded: 9/14/1966 in Book 3042 Page 371, of Official Records. For :public road or highway and incidental purposes In favor of : County of Ventura (AS SHOWN HEREON - DOES NOT CROSS PROJECT AREA) ITEM #11 – An easement for purposes herein stated, and rights incidental thereto as provided in an instrument Recorded: 9/16/1996 in Book 3043 Page 292, of Official Records. For : public utilities and incidental purposes In favor of : Southern California Edison Company (AS SHOWN HEREON - DOES NOT CROSS PROJECT AREA) ITEM #12 – An easement for purposes herein stated, and rights incidental thereto as provided in an instrument Recorded: 01/11/1991 as Instrument No. 1991-4441 of Official Records. For :public utilities and incidental purposes In favor of : Southern California Edison Company (AS SHOWN HEREON - DOES NOT CROSS PROJECT AREA)

END OF EASEMENTS

OWEE	3	3	6/17/21	LEASE AREA			D
	2	2	5/24/21	FLOOD ZONE	A – APPROXIMATION		D
	1	1	2/25/21	SECTORS			D
	0	0	10/13/20	ISSUED FOR	ZONING SUBMITTAL		D
MAIN STREET CA 93040	NC	0.	DATE		REVISIONS		E
	sc	CAL	E AS SH	IOWN	DESIGNED	DRAW	N

SHEET 2 OF 15



					-
3	6/17/21	LEASE AREA			
2	5/24/21	FLOOD ZONE	A – APPROXIMATION		
1	2/25/21	SECTORS			
0	10/13/20	ISSUED FOR	ZONING SUBMITTAL		
10.	DATE		REVISIONS		E
SCAL	LE AS SH	IOWN	DESIGNED	DRAW	N
2 1 0	<u>2</u>   ) ).	2 5/24/21 2/25/21 0 10/13/20 0. DATE	2 5/24/21 FLOOD ZONE 2/25/21 SECTORS 0 10/13/20 ISSUED FOR 0 DATE	0     10/13/20     ISSUED FOR ZONING SUBMITTAL       0.     DATE     REVISIONS	<ul> <li>2 5/24/21 FLOOD ZONE A - APPROXIMATION</li> <li>2/25/21 SECTORS</li> <li>10/13/20 ISSUED FOR ZONING SUBMITTAL</li> <li>DATE REVISIONS</li> </ul>

	11°58' HILWON JULITING WORTH
These	MONUMENT FOUND
be for	TREE TOP DECIDUOUS
v	UTILITY POLE
•	ASPHALT SURFACE
•	BOTTOM OF CURB
•	EDGE OF CONCRETE
•	ELECTRICAL TRANSFORMER
•	FLOWLINE CURB & GUTTER
•	FENCE TOP
•	GROUND SPOT ELEVATION
•	STORAGE CONTAINERS
•	ROOF TOP
•	SIDEWALK
•	TOP OF CURB
•	TREE TOP DECIDUOUS
•	BOUNDARY LINE
•	CENTER LINE
•	MISC. PROPERTY LINE
•	MISC. TIE LINE
•	RIGHT-OF-WAY LINE
•	EASEMENT LINE
	FENCE LINE

1) This is not a boundary survey. This is a specialized topographic map. The property lines and easements shown hereon are from record information as noted hereon. Floyd Surveying translated the topographic survey to record information using the two found monuments shown hereon. No title research was performed by Floyd Surveying.

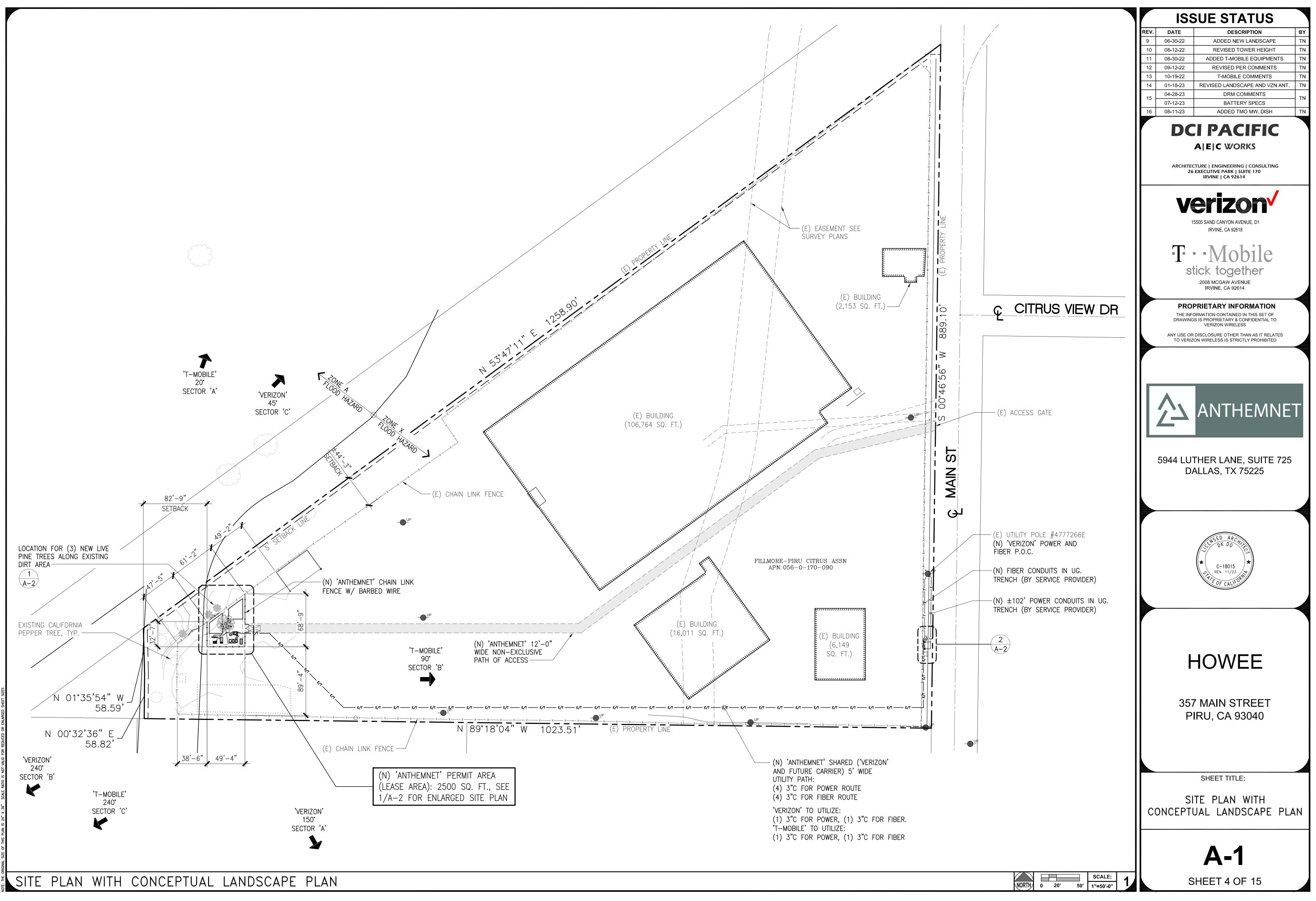
2) Any changes made to the information on this plan, without the written consent of Floyd Surveying relieves Floyd Surveying of any and all liability.

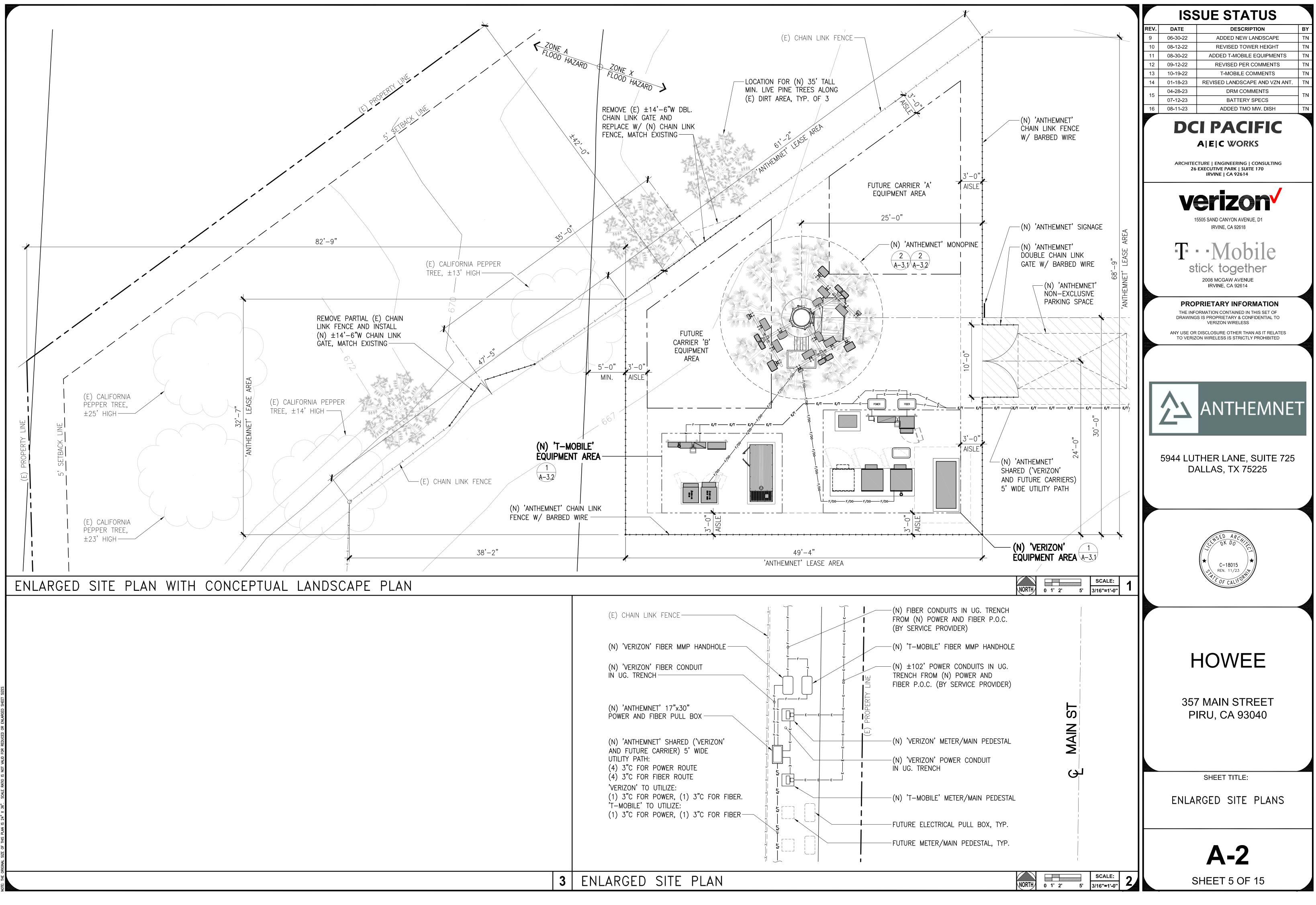
3) These drawings & specifications are the property & copyright of Floyd Surveying & shall not be used on any other work except by agreement with the Surveyor. Written dimensions shall take preference over scaled & shall be verified on the job site. Any discrepancy shall be brought to the notice of the Surveyor prior to commencement of any work.

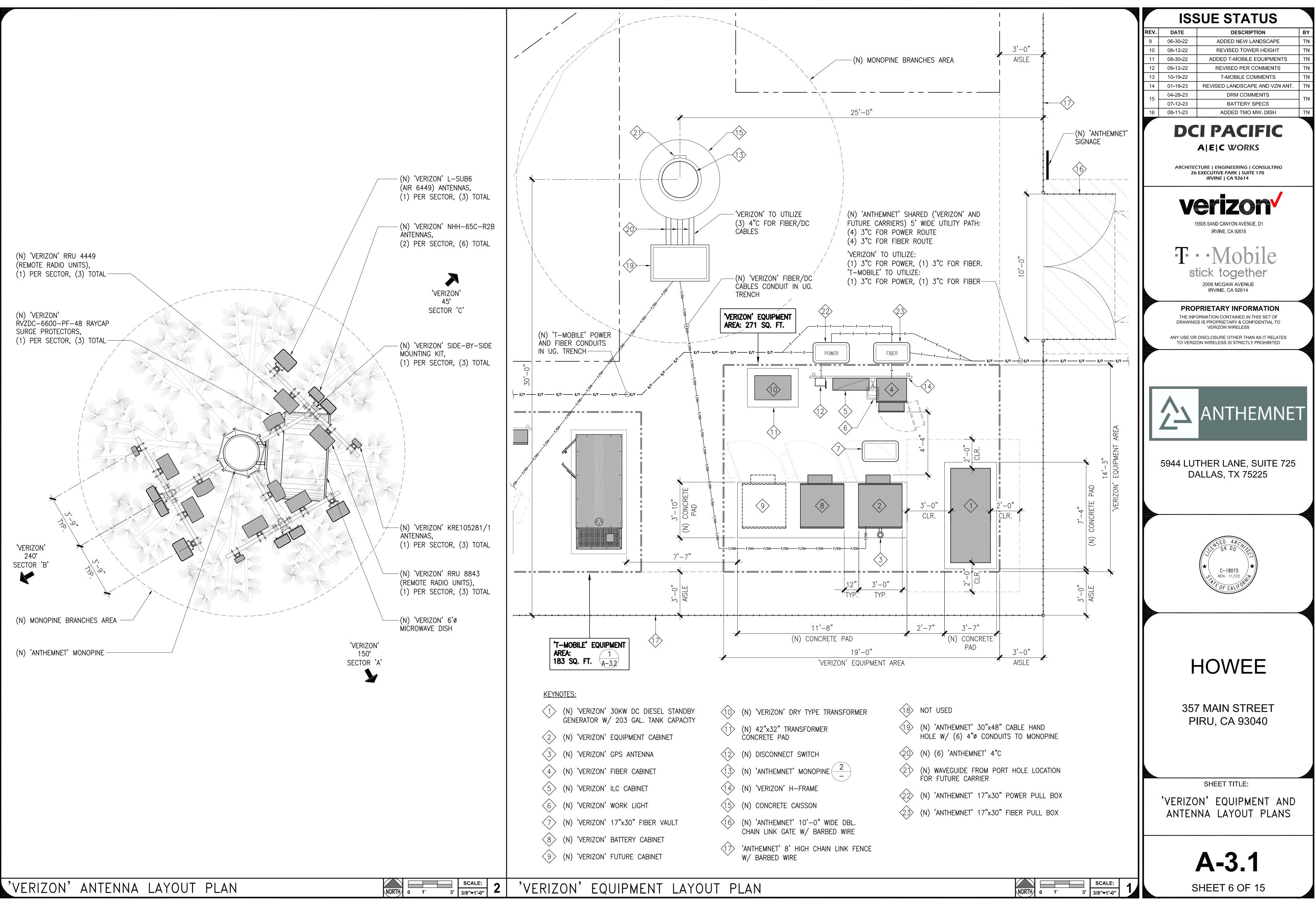
4) Field survey completed on October 12, 2020

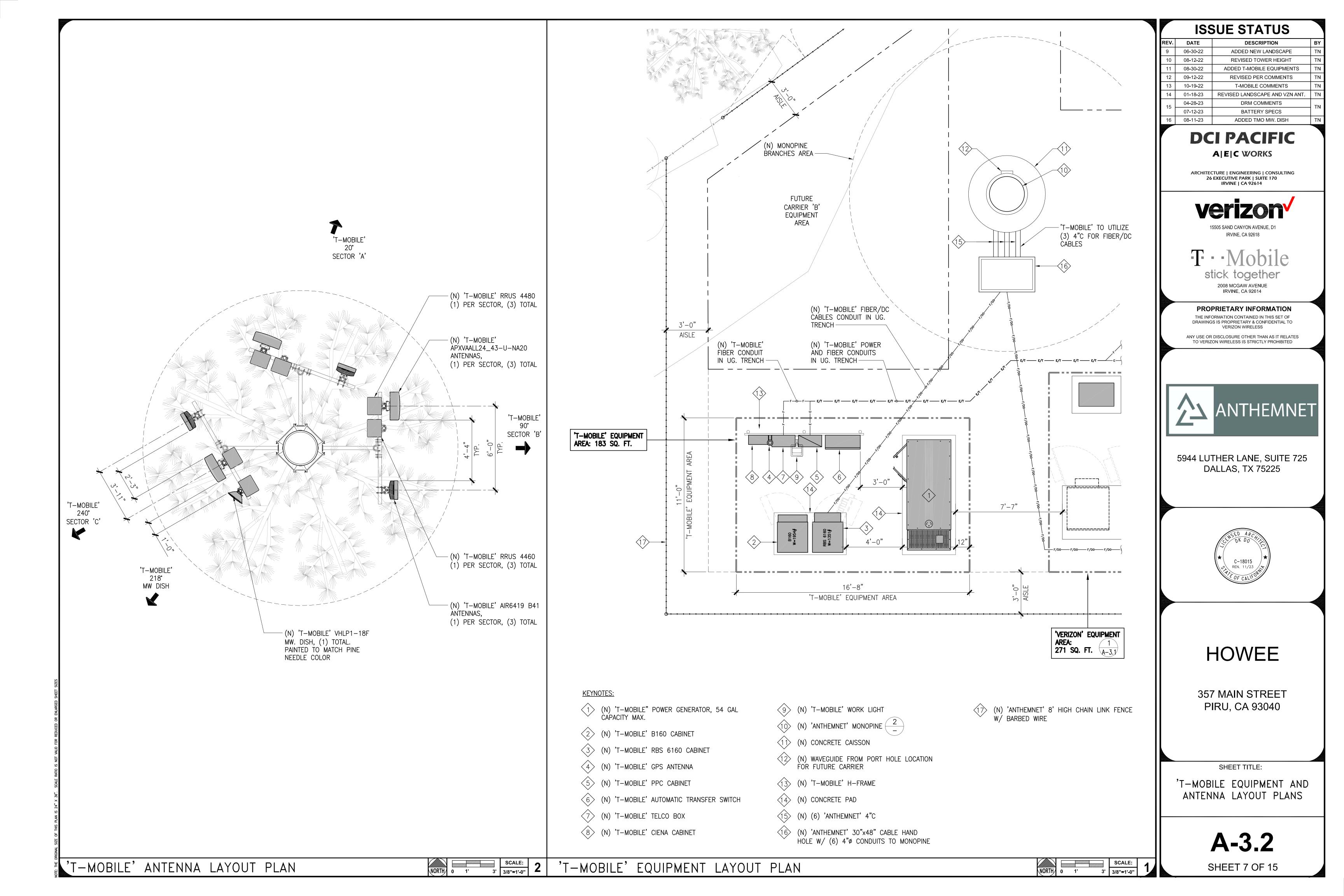
			DETAIL SIT	E PLAN	SCALE: 1''=10'	10 5	0 10
				SHEET	TITLE		SHEET NUMBER
DAF	DAF	DAF	SIONAL LAND				
DAF	DAF	DAF					
DAF	DAF	DAF	David_A. Flore	TOPOGRAPH			<b>B02</b>
DAF	DAF	DAF	No. 7676	IUFUGNAF			DUZ
ΒY	СНК	APP'D	OF CALIFORNIA				
							SHEET 3 OF 15





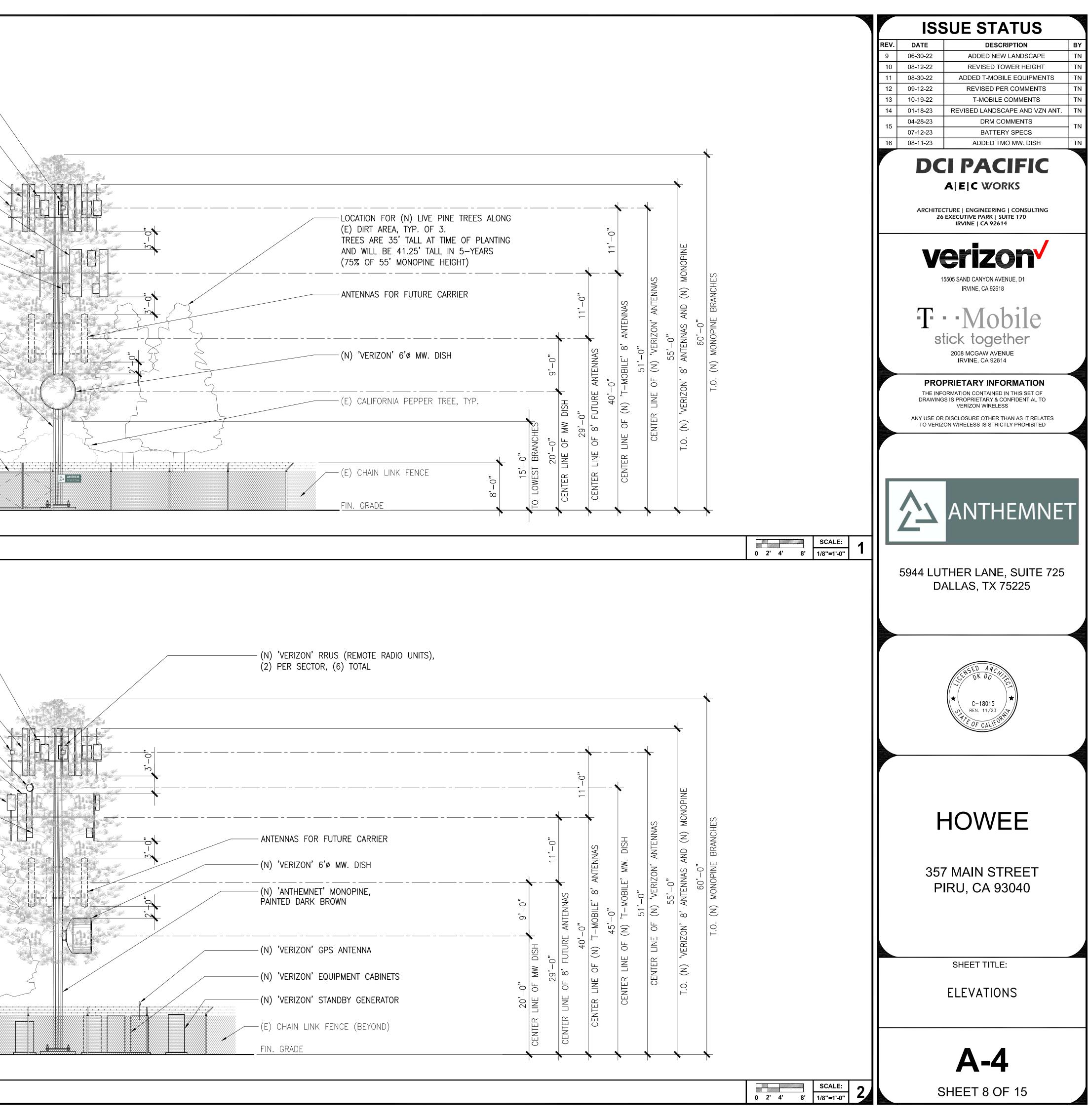


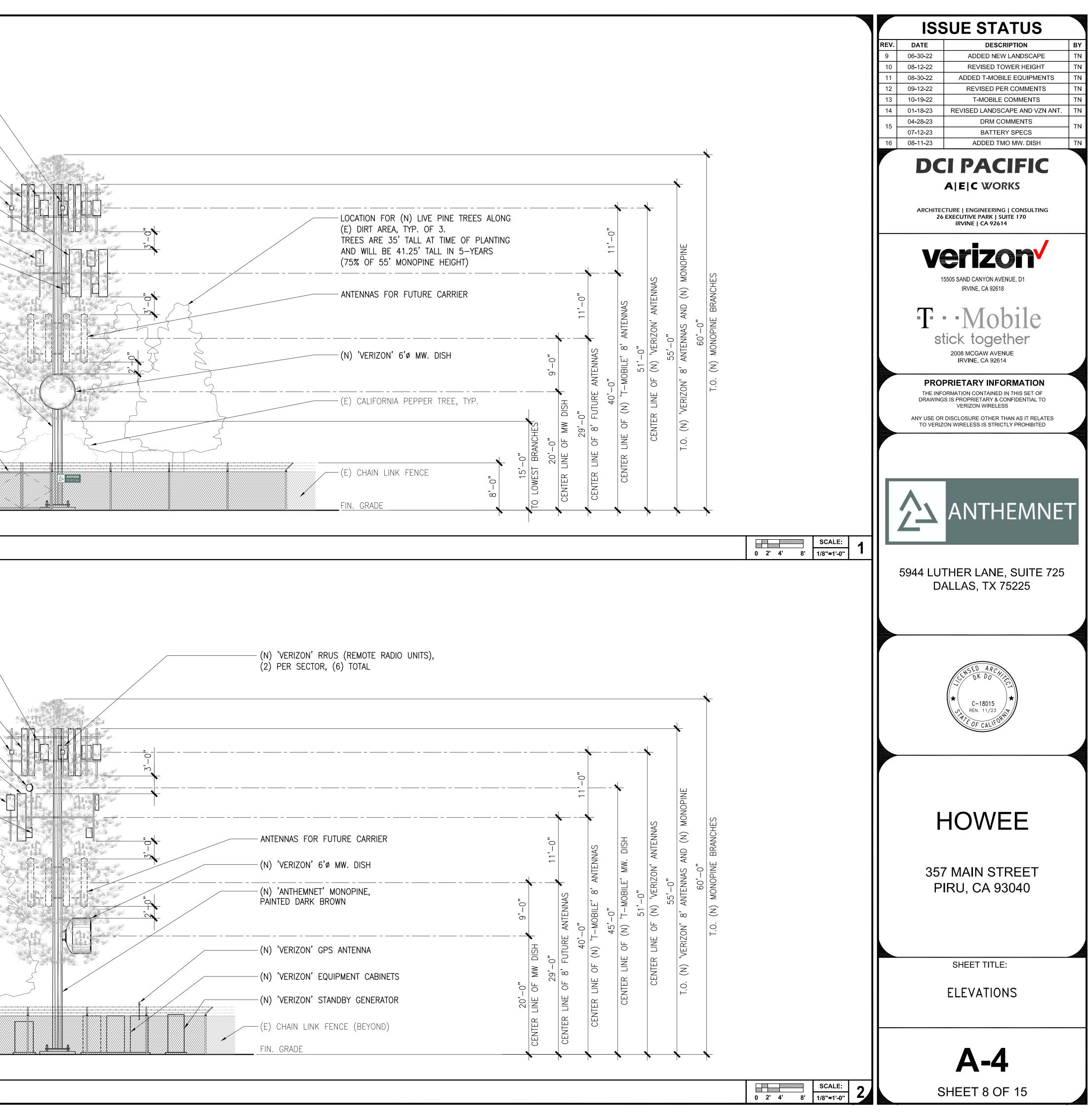




	(N) 'VERIZON' RRUS (REMOTE RADIO UNITS), (2) PER SECTOR, (6) TOTAL
	(N) 'VERIZON' RAYCAP SURGE PROTECTORS (1) PER SECTOR, (3) TOTAL
	(N) 'VERIZON' PANEL ANTENNAS, (4) PER SECTOR, (12) TOTAL
	(N) 'T-MOBILE' 8' ANTENNAS, (1) PER SECTOR, (3) TOTAL
	(N) 'T-MOBILE' 2'-7" ANTENNAS,
	<ul> <li>(1) PER SECTOR, (3) TOTAL</li> <li>(N) 'T-MOBILE' RRUS</li> <li>(2) DED SECTOD (2) TOTAL</li> </ul>
	(2) PER SECTOR, (6) TOTAL (N) 'ANTHEMNET' MONOPINE, PAINTED DARK BROWN
	(N) 'ANTHEMNET' 10' WIDE CHAIN LINK GATE W/ BARBED WIRE
	(N) 'VERIZON' UTILITY CABINETS
	(N) 'ANTHEMNET' 8' HIGH CHAIN LINK FENCE W/ BARBED WIRE
	(N) 'VERIZON' STANDBY GENERATOR
	(E) CHAIN LINK FENCE (BEYOND)
EAST ELEVATION	
	(N) 'VERIZON' RAYCAP SURGE PROTECTORS
	<ul><li>(1) PER SECTOR, (3) TOTAL</li><li>(N) 'VERIZON' PANEL ANTENNAS,</li></ul>
	(4) PER SECTOR, (12) TOTAL
	(1) TOTAL
	(N) 'T-MOBILE' 8' ANTENNAS, (1) PER SECTOR, (3) TOTAL
	(N) 'T–MOBILE' 2'–7" ANTENNAS, (1) PER SECTOR, (3) TOTAL
	(N) 'T-MOBILE' RRUS (2) PER SECTOR, (6) TOTAL
	LOCATION FOR (N) LIVE PINE TREES ALONG (E) DIRT AREA, TYP. OF 3
(N) 'T-MOBILE' EQUIPMENT CABINE	
(N) 'ANTHEMNET' 8' HIGH CHAIN LINK FENCE W/ BARBED WIRE ——	
(E) CALIFORNIA PEPPER TREE, TYP.	
(E) CHAIN LINK FENCE	
REMOVE PARTIAL (E) CHAIN LINK FENCE AND INSTALL (N) ±14'–6"W CHAIN LINK GATE, MATCH EXISTING	

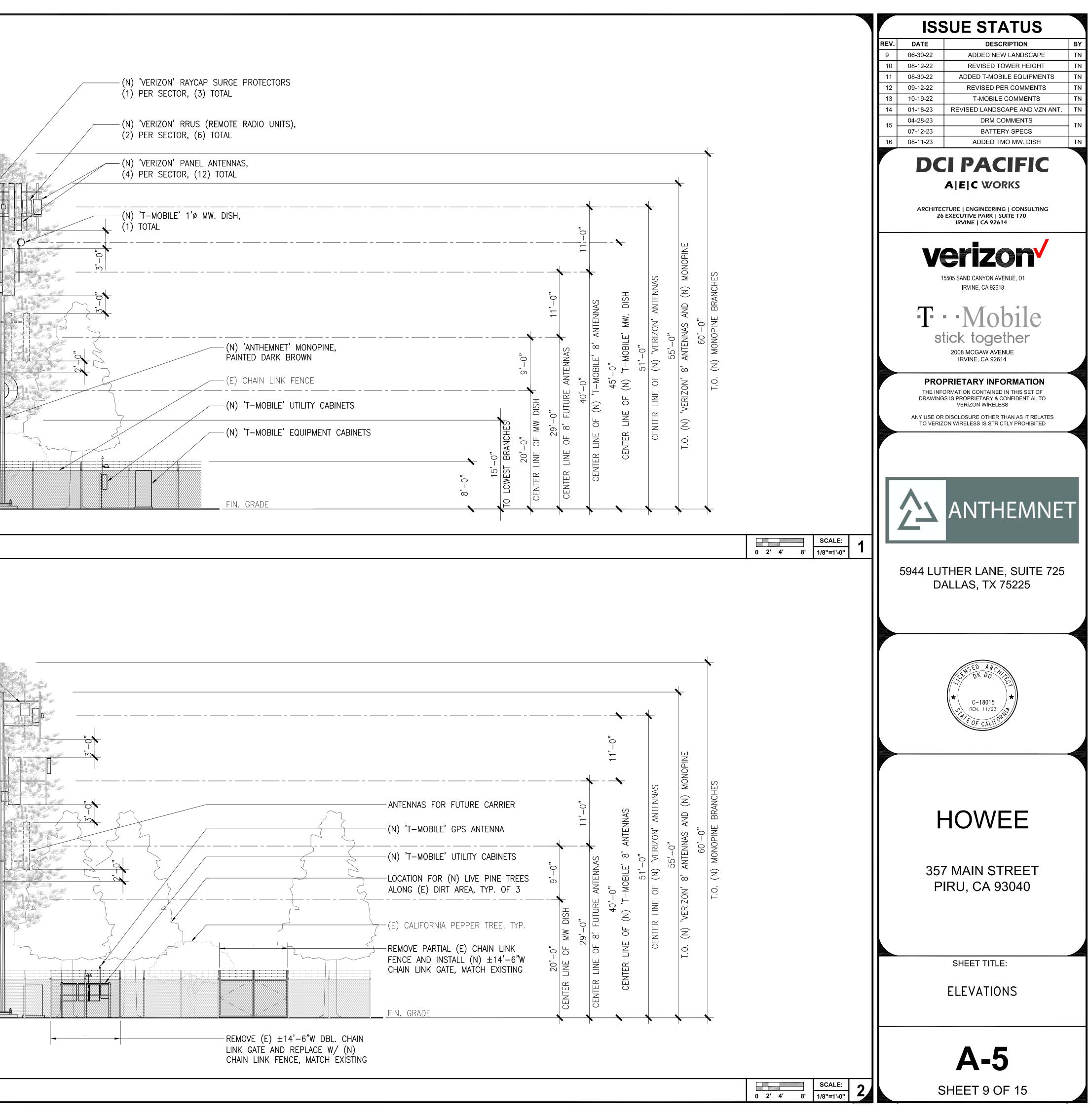
# SOUTH ELEVATION

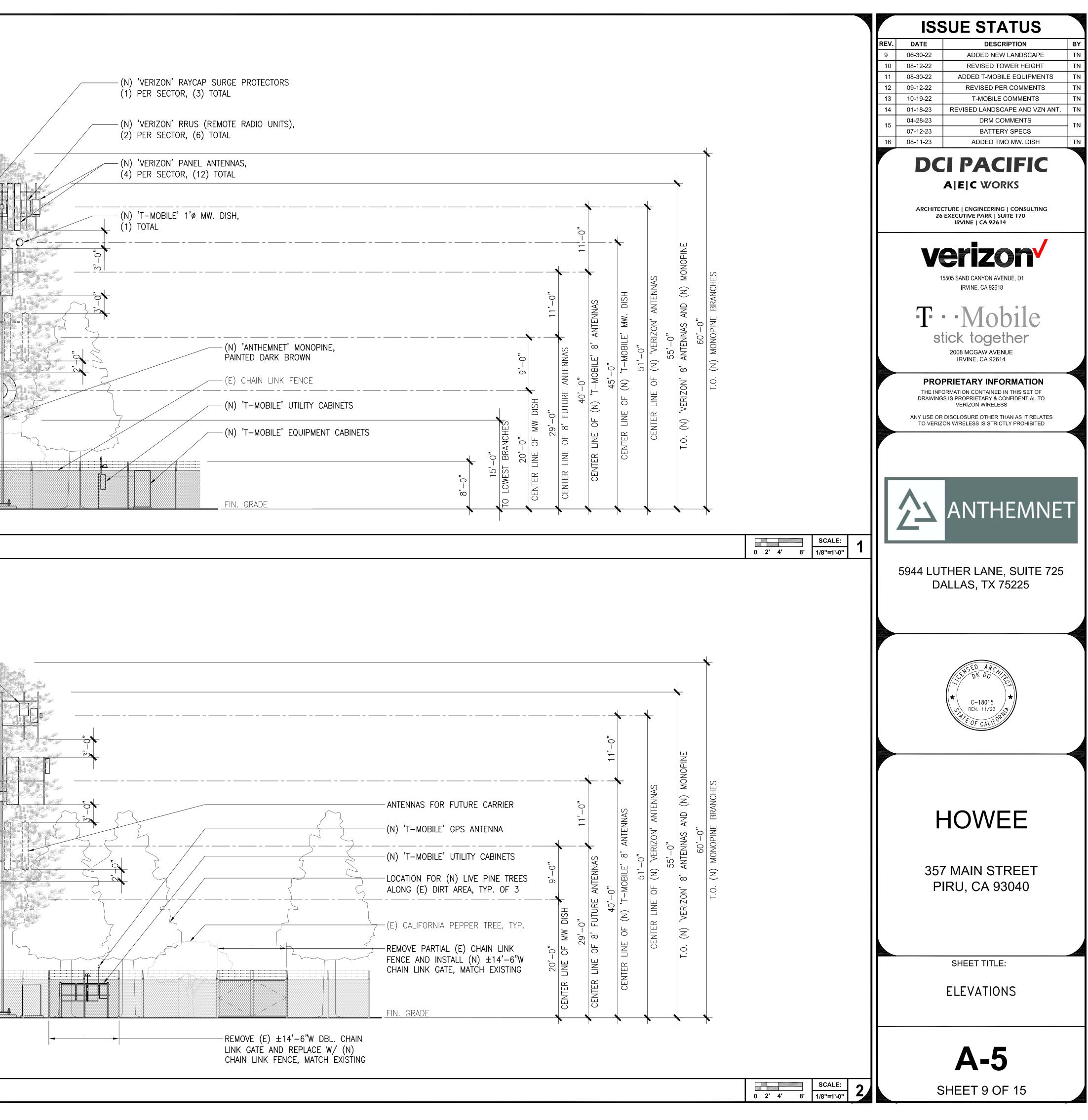


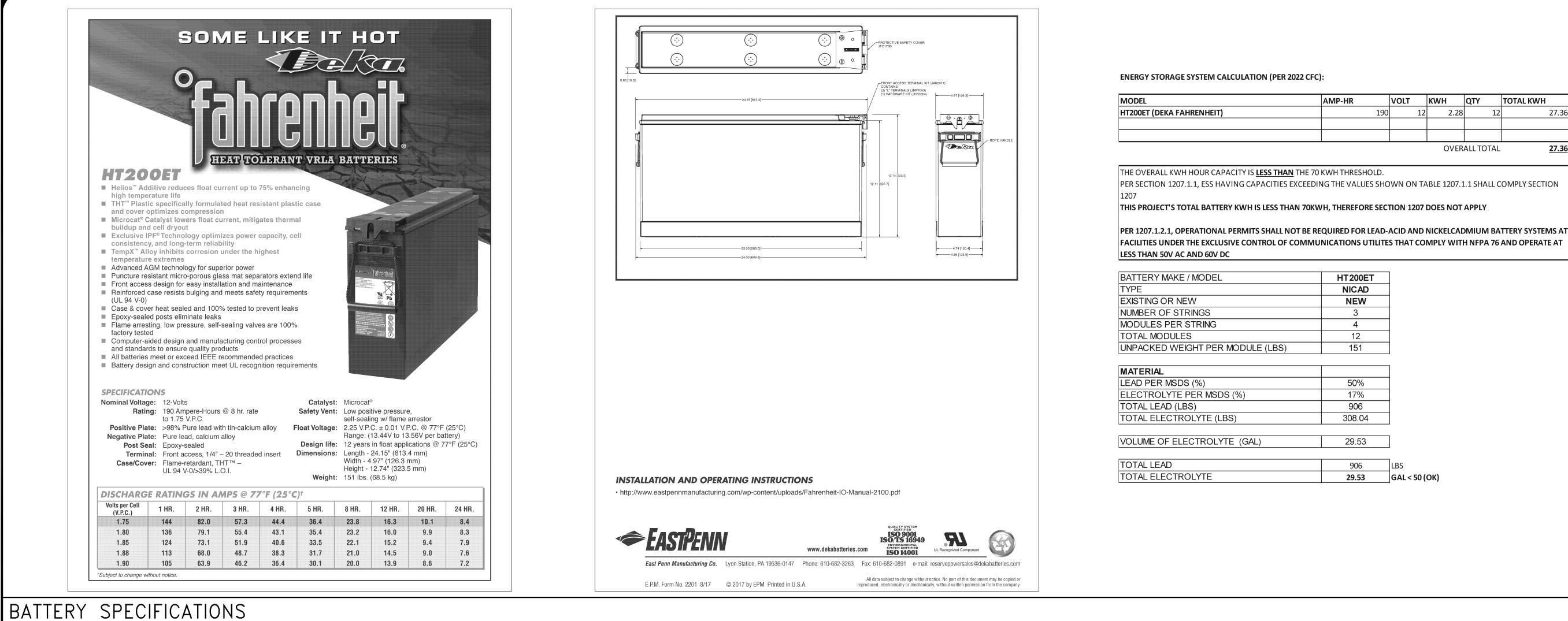


	(N) 'T–MOBILE' 2'–7" ANTENNAS, (1) PER SECTOR, (3) TOTAL	
	(N) 'T–MOBILE' 8' ANTENNAS, (1) PER SECTOR, (3) TOTAL —————————————————————	
	(N) 'T-MOBILE' RRUS	
	(2) PER SECTOR, (6) TOTAL	
	ANTENNAS FOR FUTURE CARRIER	
	(N) 'VERIZON' 6'Ø MW. DISH	
	(E) CALIFORNIA PEPPER TREE, TYP.	
	LOCATION FOR (N) LIVE PINE TREES ALONG (E) DIRT AREA, TYP. OF 3. TREES ARE 35' TALL AT TIME OF PLANTING AND WILL BE 41.25' TALL IN 5–YEARS (75% OF 55' MONOPINE HEIGHT)	
	REMOVE (E) ±14'–6"W DBL. CHAIN LINK GATE AND REPLACE W/ (N) CHAIN LINK FENCE, MATCH EXISTING	
WEST ELE		
WEST ELE	VATION (N) 'VERIZON' RAYCAP SURGE PROTECTORS (1) PER SECTOR, (3) TOTAL	
WEST ELE	(N) 'VERIZON' RAYCAP SURGE PROTECTORS	
WEST ELE	<ul> <li>(N) 'VERIZON' RAYCAP SURGE PROTECTORS</li> <li>(1) PER SECTOR, (3) TOTAL</li> <li>(N) 'VERIZON' PANEL ANTENNAS,</li> </ul>	
WEST ELE	<ul> <li>(N) 'VERIZON' RAYCAP SURGE PROTECTORS</li> <li>(1) PER SECTOR, (3) TOTAL</li> <li>(N) 'VERIZON' PANEL ANTENNAS,</li> <li>(4) PER SECTOR, (12) TOTAL</li> <li>(N) 'VERIZON' RRUS (REMOTE RADIO UNITS),</li> </ul>	
WEST ELE	<ul> <li>(N) 'VERIZON' RAYCAP SURGE PROTECTORS</li> <li>(1) PER SECTOR, (3) TOTAL</li> <li>(N) 'VERIZON' PANEL ANTENNAS,</li> <li>(4) PER SECTOR, (12) TOTAL</li> <li>(N) 'VERIZON' RRUS (REMOTE RADIO UNITS),</li> <li>(2) PER SECTOR, (6) TOTAL</li> <li>(N) 'T-MOBILE' 2'-7" ANTENNAS,</li> <li>(1) PER SECTOR, (3) TOTAL</li> <li>(N) 'T-MOBILE' 8' ANTENNAS,</li> </ul>	
WEST ELE	<ul> <li>(N) 'VERIZON' RAYCAP SURGE PROTECTORS</li> <li>(1) PER SECTOR, (3) TOTAL</li> <li>(N) 'VERIZON' PANEL ANTENNAS,</li> <li>(4) PER SECTOR, (12) TOTAL</li> <li>(N) 'VERIZON' RRUS (REMOTE RADIO UNITS),</li> <li>(2) PER SECTOR, (6) TOTAL</li> <li>(N) 'T-MOBILE' 2'-7" ANTENNAS,</li> <li>(1) PER SECTOR, (3) TOTAL</li> <li>(N) 'T-MOBILE' 8' ANTENNAS,</li> <li>(1) PER SECTOR, (3) TOTAL</li> <li>(N) 'T-MOBILE' 8' ANTENNAS,</li> <li>(1) PER SECTOR, (3) TOTAL</li> <li>(N) 'T-MOBILE' RRUS</li> </ul>	
WEST ELE	<ul> <li>(N) 'VERIZON' RAYCAP SURGE PROTECTORS</li> <li>(1) PER SECTOR, (3) TOTAL</li> <li>(N) 'VERIZON' PANEL ANTENNAS,</li> <li>(4) PER SECTOR, (12) TOTAL</li> <li>(N) 'VERIZON' RRUS (REMOTE RADIO UNITS),</li> <li>(2) PER SECTOR, (6) TOTAL</li> <li>(N) 'T-MOBILE' 2'-7" ANTENNAS,</li> <li>(1) PER SECTOR, (3) TOTAL</li> <li>(N) 'T-MOBILE' 8' ANTENNAS,</li> <li>(1) PER SECTOR, (3) TOTAL</li> </ul>	
WEST ELE	<ul> <li>(N) 'VERIZON' RAYCAP SURGE PROTECTORS</li> <li>(1) PER SECTOR, (3) TOTAL</li> <li>(N) 'VERIZON' PANEL ANTENNAS,</li> <li>(4) PER SECTOR, (12) TOTAL</li> <li>(N) 'VERIZON' RRUS (REMOTE RADIO UNITS),</li> <li>(2) PER SECTOR, (6) TOTAL</li> <li>(N) 'T-MOBILE' 2'-7" ANTENNAS,</li> <li>(1) PER SECTOR, (3) TOTAL</li> <li>(N) 'T-MOBILE' 8' ANTENNAS,</li> <li>(1) PER SECTOR, (3) TOTAL</li> <li>(N) 'T-MOBILE' 8' ANTENNAS,</li> <li>(1) PER SECTOR, (3) TOTAL</li> <li>(N) 'T-MOBILE' RRUS</li> </ul>	
WEST ELE	<ul> <li>(N) 'VERIZON' RAYCAP SURGE PROTECTORS</li> <li>(1) PER SECTOR, (3) TOTAL</li> <li>(N) 'VERIZON' PANEL ANTENNAS,</li> <li>(4) PER SECTOR, (12) TOTAL</li> <li>(N) 'VERIZON' RRUS (REMOTE RADIO UNITS),</li> <li>(2) PER SECTOR, (6) TOTAL</li> <li>(N) 'T-MOBILE' 2'-7" ANTENNAS,</li> <li>(1) PER SECTOR, (3) TOTAL</li> <li>(N) 'T-MOBILE' 8' ANTENNAS,</li> <li>(1) PER SECTOR, (3) TOTAL</li> <li>(N) 'T-MOBILE' 8' ANTENNAS,</li> <li>(1) PER SECTOR, (3) TOTAL</li> <li>(N) 'T-MOBILE' RRUS</li> <li>(2) PER SECTOR, (6) TOTAL</li> </ul>	
WEST ELE	<ul> <li>(N) 'VERIZON' RAYCAP SURGE PROTECTORS</li> <li>(1) PER SECTOR, (3) TOTAL</li> <li>(N) 'VERIZON' PANEL ANTENNAS,</li> <li>(4) PER SECTOR, (12) TOTAL</li> <li>(N) 'VERIZON' RRUS (REMOTE RADIO UNITS),</li> <li>(2) PER SECTOR, (6) TOTAL</li> <li>(N) 'T-MOBILE' 2'-7" ANTENNAS,</li> <li>(1) PER SECTOR, (3) TOTAL</li> <li>(N) 'T-MOBILE' 8' ANTENNAS,</li> <li>(1) PER SECTOR, (3) TOTAL</li> <li>(N) 'T-MOBILE' 8' ANTENNAS,</li> <li>(1) PER SECTOR, (3) TOTAL</li> <li>(N) 'T-MOBILE' RRUS</li> <li>(2) PER SECTOR, (6) TOTAL</li> <li>(N) 'VERIZON' 6'Ø MW. DISH</li> <li>(N) 'ANTHEMNET' MONOPINE,</li> </ul>	
WEST ELE	<ul> <li>(N) 'VERIZON' RAYCAP SURGE PROTECTORS</li> <li>(1) PER SECTOR, (3) TOTAL</li> <li>(N) 'VERIZON' PANEL ANTENNAS,</li> <li>(4) PER SECTOR, (12) TOTAL</li> <li>(N) 'VERIZON' RRUS (REMOTE RADIO UNITS),</li> <li>(2) PER SECTOR, (6) TOTAL</li> <li>(N) 'T-MOBILE' 2'-7" ANTENNAS,</li> <li>(1) PER SECTOR, (3) TOTAL</li> <li>(N) 'T-MOBILE' 8' ANTENNAS,</li> <li>(1) PER SECTOR, (3) TOTAL</li> <li>(N) 'T-MOBILE' 8' ANTENNAS,</li> <li>(1) PER SECTOR, (3) TOTAL</li> <li>(N) 'T-MOBILE' RRUS</li> <li>(2) PER SECTOR, (6) TOTAL</li> <li>(N) 'T-MOBILE' RRUS</li> <li>(2) PER SECTOR, (6) TOTAL</li> <li>(N) 'VERIZON' 6'Ø MW. DISH</li> <li>(N) 'ANTHEMNET' MONOPINE,</li> <li>PAINTED DARK BROWN</li> <li>(E) CHAIN LINK FENCE</li> <li>(N) 'VERIZON' GPS ANTENNA</li> </ul>	
WEST ELE	<ul> <li>(N) 'VERIZON' RAYCAP SURGE PROTECTORS</li> <li>(1) PER SECTOR, (3) TOTAL</li> <li>(N) 'VERIZON' PANEL ANTENNAS,</li> <li>(4) PER SECTOR, (12) TOTAL</li> <li>(N) 'VERIZON' RRUS (REMOTE RADIO UNITS),</li> <li>(2) PER SECTOR, (6) TOTAL</li> <li>(N) 'T-MOBILE' 2'-7" ANTENNAS,</li> <li>(1) PER SECTOR, (3) TOTAL</li> <li>(N) 'T-MOBILE' 8' ANTENNAS,</li> <li>(1) PER SECTOR, (3) TOTAL</li> <li>(N) 'T-MOBILE' 8' ANTENNAS,</li> <li>(1) PER SECTOR, (3) TOTAL</li> <li>(N) 'T-MOBILE' RRUS</li> <li>(2) PER SECTOR, (6) TOTAL</li> <li>(N) 'T-MOBILE' RRUS</li> <li>(2) PER SECTOR, (6) TOTAL</li> <li>(N) 'VERIZON' 6'Ø MW. DISH</li> <li>(N) 'ANTHEMNET' MONOPINE,</li> <li>PAINTED DARK BROWN</li> <li>(E) CHAIN LINK FENCE</li> <li>(N) 'VERIZON' GPS ANTENNA</li> <li>(N) 'VERIZON' UTILITY CABINETS</li> </ul>	
WEST ELE	<ul> <li>(N) 'VERIZON' RAYCAP SURGE PROTECTORS</li> <li>(1) PER SECTOR, (3) TOTAL</li> <li>(N) 'VERIZON' PANEL ANTENNAS,</li> <li>(4) PER SECTOR, (12) TOTAL</li> <li>(N) 'VERIZON' RRUS (REMOTE RADIO UNITS),</li> <li>(2) PER SECTOR, (6) TOTAL</li> <li>(N) 'T-MOBILE' 2'-7" ANTENNAS,</li> <li>(1) PER SECTOR, (3) TOTAL</li> <li>(N) 'T-MOBILE' 8' ANTENNAS,</li> <li>(1) PER SECTOR, (3) TOTAL</li> <li>(N) 'T-MOBILE' 8' ANTENNAS,</li> <li>(1) PER SECTOR, (3) TOTAL</li> <li>(N) 'T-MOBILE' RRUS</li> <li>(2) PER SECTOR, (6) TOTAL</li> <li>(N) 'T-MOBILE' RRUS</li> <li>(2) PER SECTOR, (6) TOTAL</li> <li>(N) 'VERIZON' 6'Ø MW. DISH</li> <li>(N) 'ANTHEMNET' MONOPINE,</li> <li>PAINTED DARK BROWN</li> <li>(E) CHAIN LINK FENCE</li> <li>(N) 'VERIZON' GPS ANTENNA</li> </ul>	


NORTH ELEVATION



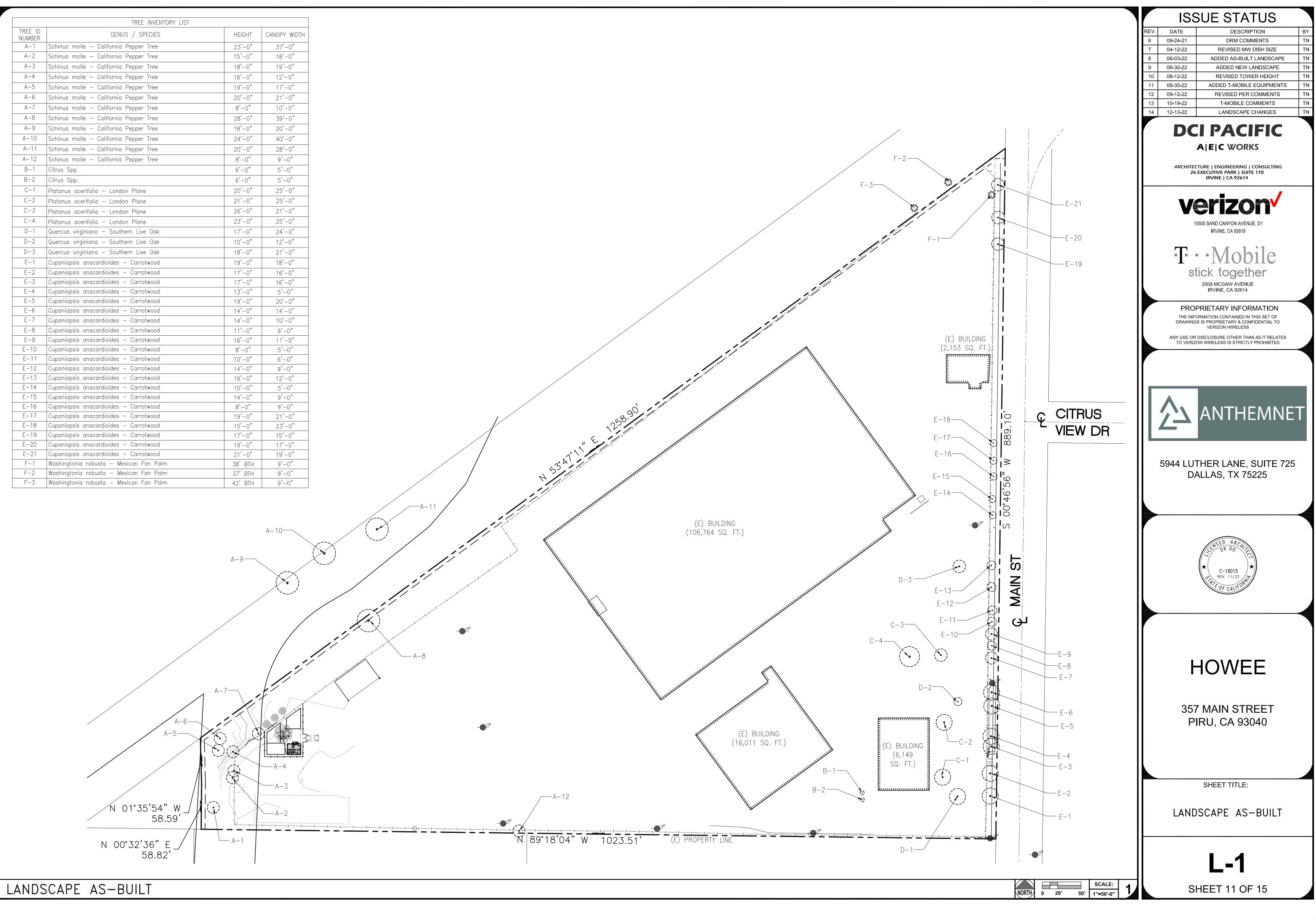


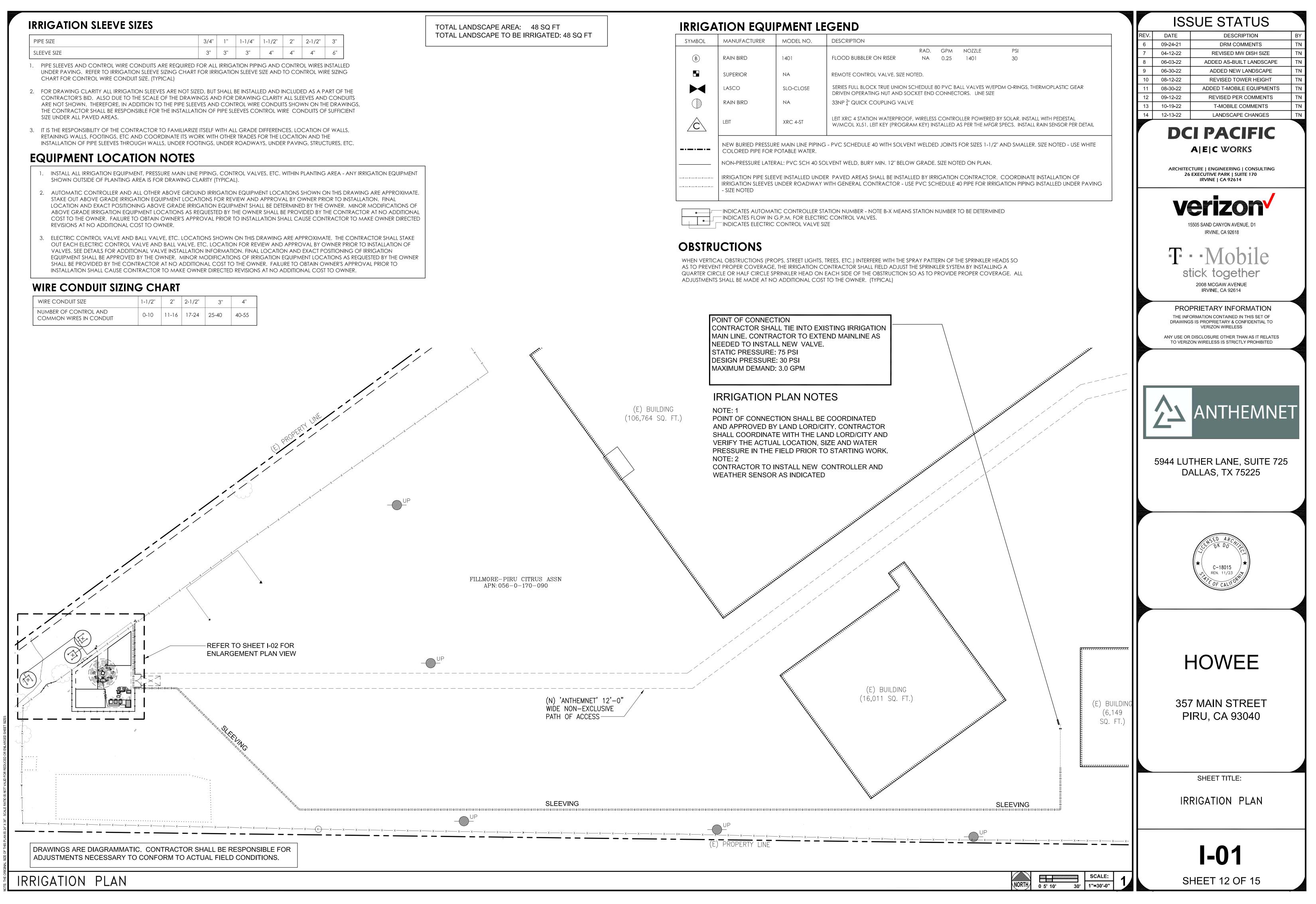


AMP-HR		VOLT	кwн	QTY	TOTAL KWH
	190	12	2.28	12	27.36
			OVER	ALL TOTAL	<u>27.36</u>



TREE ID NUMBER	GENUS / SPECIES	HEIGHT	CANOPY WIDT
A-1	Schinus molle — California Pepper Tree	23'-0"	37'-0"
A-2	Schinus molle — California Pepper Tree	15'-0"	18'-0"
A-3	Schinus molle — California Pepper Tree	18'-0"	19'-0"
A-4	Schinus molle — California Pepper Tree	16'-0"	12'-0"
A-5	Schinus molle — California Pepper Tree	19'-0"	17'-0"
A-6	Schinus molle — California Pepper Tree	20'-0"	21'-0"
A-7	Schinus molle — California Pepper Tree	8'-0"	10'-0"
A-8	Schinus molle — California Pepper Tree	28'-0"	39'-0"
A-9	Schinus molle — California Pepper Tree	18'-0"	20'-0"
A-10	Schinus molle — California Pepper Tree	24'-0"	40'-0"
A-11	Schinus molle – California Pepper Tree	20'-0"	28'-0"
A-12	Schinus molle - California Pepper Tree	8'-0"	9'-0"
B-1	Citrus Spp.	6'-0"	5'-0"
B-2	Citrus Spp.	6'-0"	5'-0"
C-1	Platanus acerifolia — London Plane	20'-0"	25'-0"
C-2	Platanus acerifolia — London Plane	20 0	25'-0"
C-3	Platanus acerifolia — London Plane	26'-0"	21'-0"
C-4		23'-0"	25'-0"
D-1	Platanus acerifolia - London Plane	17'-0"	23-0
D-1 D-2	Quercus virginiana - Southern Live Oak		
D-2	Quercus virginiana - Southern Live Oak	10'-0"	12'-0"
	Quercus virginiana — Southern Live Oak	18'-0"	21'-0"
E-1	Cupaniopsis anacardioides — Carrotwood	19'-0"	18'-0"
E-2 E-3	Cupaniopsis anacardioides — Carrotwood Cupaniopsis anacardioides — Carrotwood	17'-0"	16'-0"
E-3 E-4	Cupaniopsis anacardioides — Carrotwood	<u> </u>	<u> </u>
E-5	Cupaniopsis anacardioides - Carrotwood	13-0	20'-0"
E-6	Cupaniopsis anacardioides — Carrotwood	14'-0"	14'-0"
E-7	Cupaniopsis anacardioides - Carrotwood	14'-0"	10'-0"
E-8	Cupaniopsis anacardioides - Carrotwood	11'-0"	9'-0"
E-9	Cupaniopsis anacardioides — Carrotwood	16'-0"	11'-0"
E-10	Cupaniopsis anacardioides — Carrotwood	8'-0"	5'-0"
E-11	Cupaniopsis anacardioides — Carrotwood	10'-0"	6'-0"
E-12	Cupaniopsis anacardioides — Carrotwood	14'-0"	9'-0"
E-13	Cupaniopsis anacardioides — Carrotwood	16'-0"	12'-0"
E-14	Cupaniopsis anacardioides — Carrotwood	10'-0"	5'-0"
E-15	Cupaniopsis anacardioides — Carrotwood	14'-0"	9'-0"
E-16	Cupaniopsis anacardioides — Carrotwood	8'-0"	9'-0"
E-17	Cupaniopsis anacardioides — Carrotwood	19'-0"	21'-0"
E-18	Cupaniopsis anacardioides — Carrotwood	15'-0"	23'-0"
E-19	Cupaniopsis anacardioides — Carrotwood	17'-0"	15'-0"
E-20	Cupaniopsis anacardioides — Carrotwood	19'-0"	17'-0"
E-21	Cupaniopsis anacardioides — Carrotwood	21'-0"	19'-0"
F-1	Washingtonia robusta — Mexican Fan Palm	38' BTH	9'-0"
F-2	Washingtonia robusta — Mexican Fan Palm	37' BTH	9'-0"



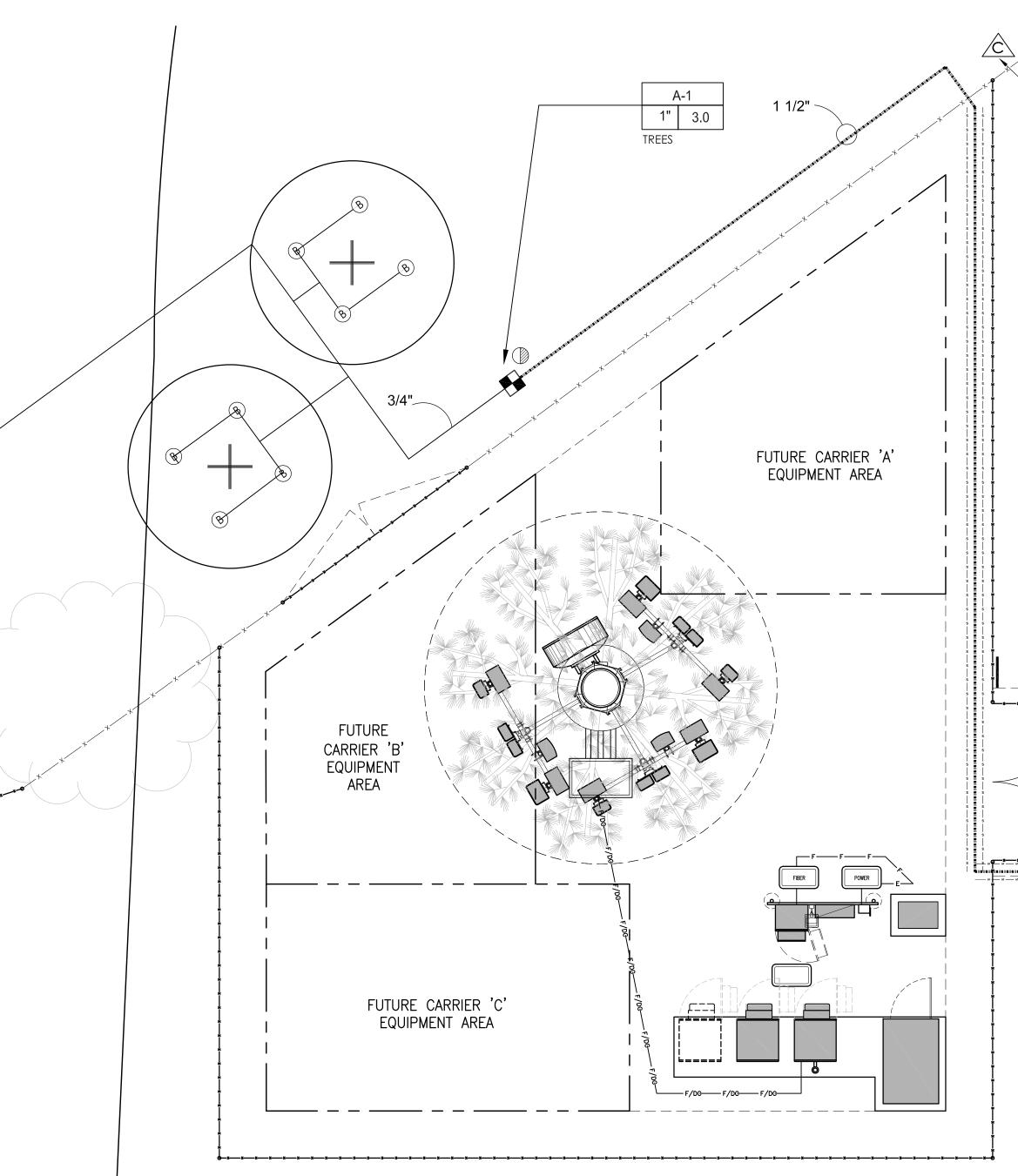


			•				
Symbol	MANUFACTURER	MODEL NO.	DESCRIPTION				
B	RAIN BIRD	1401	FLOOD BUBBLER ON RISER				
	SUPERIOR	NA	REMOTE CONTROL VALVE. SIZE				
	LASCO	SLO-CLOSE	SERIES FULL BLOCK TRUE UNION DRIVEN OPERATING NUT AND S				
	RAIN BIRD	NA	33NP $\frac{3}{4}$ QUICK COUPLING VA				
Ċ	LEIT	XRC 4-ST	LEIT XRC 4 STATION WATERPRO W/MCOL XL51, LEIT KEY (PROG				
	NEW BURIED PRESSURE MAIN LINE PIPING - PVC SCHEDULE 40 WITH SC COLORED PIPE FOR POTABLE WATER.						
	NON-PRESSURE LATERAL: PVC SCH 40 SOLVENT WELD, BURY MIN.						
o o o o o o	IRRIGATION PIPE SLEEVE INSTALLED UNDER PAVED AREAS SHALL BE INST IRRIGATION SLEEVES UNDER ROADWAY WITH GENERAL CONTRACTOR - - SIZE NOTED						



	PE SIZE	3/4"	1" 1-1/			2"	2-1/2"	3''	-	
		3"	3" 3		4"	4"	4"	6"		
1.	PIPE SLEEVES AND CONTROL WIRE CONDUITS ARE RE UNDER PAVING. REFER TO IRRIGATION SLEEVE SIZING CHART FOR CONTROL WIRE CONDUIT SIZE. (TYPICAL)	G CHART FOR IRR								
2.	FOR DRAWING CLARITY ALL IRRIGATION SLEEVES AR	e not sized, but								
	CONTRACTOR'S BID. ALSO DUE TO THE SCALE OF TH ARE NOT SHOWN. THEREFORE, IN ADDITION TO THE	PIPE SLEEVES AND		WIRE CO	NDUIT	's shov	VN ON TH	HE DRAV	wings,	
	THE CONTRACTOR SHALL BE RESPONSIBLE FOR THE II SIZE UNDER ALL PAVED AREAS.	NSTALLATION OF	PIPE SLEEVES	CONTRO	JL WI⊧		NDUIIS O	F SUFFIC	LIENI	
3.	IT IS THE RESPONSIBILITY OF THE CONTRACTOR TO FA RETAINING WALLS, FOOTINGS, ETC AND COORDINA					•			LS,	
-			JNDER ROAE	)WAYS, L	JNDER	R PAVIN	ig, struc	CTURES,	ETC.	
E(	QUIPMENT LOCATION NO									
	1. INSTALL ALL IRRIGATION EQUIPMENT, PRESSURE N SHOWN OUTSIDE OF PLANTING AREA IS FOR DRA			ALVES, E	eic. v	VIIHIN I	PLANTING	AREA -	- ANY IRRIGATION	EQUIPMEI
	2. AUTOMATIC CONTROLLER AND ALL OTHER ABO STAKE OUT ABOVE GRADE IRRIGATION EQUIPME	nt locations f	OR REVIEW A	ND APP	ROVA	AL BY O	WNER PR	IOR TO	INSTALLATION. FI	NAL
	LOCATION AND EXACT POSITIONING ABOVE GR ABOVE GRADE IRRIGATION EQUIPMENT LOCATION COST TO THE OWNER. FAILURE TO OBTAIN OWN	ONS AS REQUESTE	ED BY THE OV	vner sh.	ALL BE	e prov	IDED BY	IOO HI	NTRACTOR AT NO	ADDITION
	REVISIONS AT NO ADDITIONAL COST TO OWNER.				214 3117					
	3. ELECTRIC CONTROL VALVE AND BALL VALVE, ET OUT EACH ELECTRIC CONTROL VALVE AND BAL	VALVE, ETC. LO	CATION FOR	REVIEW	AND /	APPRO	VAL BY C	) WNER I	PRIOR TO INSTALL	ATION OF
	VALVES. SEE DETAILS FOR ADDITIONAL VALVE IN EQUIPMENT SHALL BE APPROVED BY THE OWNER SHALL BE PROVIDED BY THE CONTRACTOR AT NO	. MINOR MODIF	CATIONS OF	IRRIGAT	ION E	QUIPM	ENT LOC	ations	AS REQUESTED BY	THE OWN
	INSTALLATION SHALL CAUSE CONTRACTOR TO N									
N	VIRE CONDUIT SIZING CHAR	:T								
	WIRE CONDUIT SIZE     1-1/2"     2"       NUMBER OF CONTROL AND     0.10     11		3" 4"							
	COMMON WIRES IN CONDUIT	6 17-24 25-	40 40-55							
El	NERAL NOTES									
	CONTRACTOR SHALL PROVIDE ALL LABOR, MAT									
IF	QUIPMENT NECESSARY TO FURNISH AND INS RRIGATION SYSTEM AS SHOWN ON THE DRAW	NGS, AND IN								
D	CCORDANCE WITH APPLICABLE CODES AND C RAWINGS ARE DIAGRAMMATIC. CONTRACTOR	R SHALL BE	1 TO							
A	ESPONSIBLE FOR ADJUSTMENTS NECESSAR'									
F	ONTRACTOR SHALL FLUSH ALL LINES AND AD OR OPTIMUM PERFORMANCE IN ACCORDANC PECIFICATIONS AND TO PREVENT OVERSPRA	E WITH THE	5							
Н	IARDSCAPE AREAS OR STRUCTURAL ELEMEN	S. THIS SHAL								
S	THE CONDITIONS AND TO THROTTLE THE FLO ACH VALVE TO OBTAIN THE OPTIMUM OPERA	W CONTROL AT	-							
F	OR EACH SYSTEM.COSTS INCURRED DUE TO A	ANY								
R	EQUESTED BY THE CITY/OWNER'S AUTHORIZE	Ð								
С	CONTRACTOR.									/
	LARIFICATION ONLY AND SHALL BE INSTALLE OSSIBLE WITHIN PLANTED AREAS A REASON		BLE						3/4"	
	ISTANCE FROM HARDSCAPE OR TURF AREAS INLESS OTHERWISE NOTED ON THE DRAWING	S, CONTRACTO	R							
	HALL INSTALL WIRE & PIPE UNDER HARDSCAF CHEDULE 40 SLEEVES PLACED PRIOR TO INST		/.C.							
N	IARDSCAPE IN ACCORDANCE WITH APPLICABL VHEREVER POSSIBLE, CONTROL WIRES SHALL									
E	AME TRENCH AS PIPES. ACH CONTROLLER SHALL HAVE ITS OWN INDE	PENDENT								
S	BROUND WIRE. PLICING OF 24 VOLT WIRES WILL NOT BE PERI									
V	ALVE BOXES. CONTRACTOR TO LEAVE A 24" C VIRE AT EACH SPLICE AND EVERY 100' ON CEN	TER ALONG W	RE		$\langle$					
Ρ	RUN. TAPE WIRE BUNDLES 10' ON CENTER. NO REMITTED INSIDE SLEEVES.		E /		(8	b)	$\overline{\}$			
Е	VIRE CONNECTORS SHALL BE SCOTCH DBY OF QUAL. INAL LOCATION FOR BACKFLOW PREVENTION		. /			×	\	$\setminus$		
В	E APPROVED BY THE CITY'S/OWNER'S AUTHOR EPRESENTATIVE PRIOR TO INSTALLING. CONT	RIZED		R	_	_ \	8			
Ν	IOTIFY ALL LOCAL JURISDICTIONS FOR INSPEC	TION AND					<u> </u>	/		
C	CONTRACTOR SHALL INSTALL ANTI-DRAIN CHE	CK VALVES AS		<b>、</b>	$\overline{\mathbf{O}}$				<u> </u>	
. A	LL IRRIGATION HEADS ADJACENT TO HARDSC									Υ.
. IF	RRIGATION HEADS SHALL BE SET PERPENDICU GRADE OF THE AREA TO BE IRRIGATED UNLES									
	ESIGNATED ON THE PLANS. UBBLERS SHALL BE LOCATED ON THE UPHILL	SIDE OF TREE	S					/	+ Str	
	HE CONTRACTOR SHALL PROVIDE TO THE OW REPRESENTATIVE, UPON THE COMPLETION OF		r of					* *		
	EPRODUCIBLE AS-BUILT DRAWINGS, WHICH S OR ACCURACY AT THE TIME OF THE FINAL JOI			Γ			* *			
С	NY EXISTING IRRIGATION SYSTEMS IMPACTED CONSTRUCTION SHALL BE REPAIRED AT NO AD		Т		ļ	+ +				
. Т	O THE OWNER. HE IRRIGATION CONTRACTOR SHALL BE RESP			,*	*					
А	COORDINATION OF POSSIBLE ON-SITE INSPECT		Ξ	Ø	$\checkmark$					
W	HE IRRIGATION SYSTEM SHALL BE FULLY GUA VRITING FOR A PERIOD OF (1) YEAR ANY DEFE	CTIVE EQUIPMI		×						
С	ATERIALS OR POOR WORKMANSHIP SHALL BE CORRECTED BY THE IRRIGATION CONTRACTOR		र ्र्र	×	/					
A	DDITIONAL COST TO THE OWNER.			 ×						
. C	OCAL CITY AND COUNTY REQUIREMENTS FOR									
C L	QUIPMENT AND INSTALLATION.	BOTH								
C L E AW		R SHALL BE F			)R					

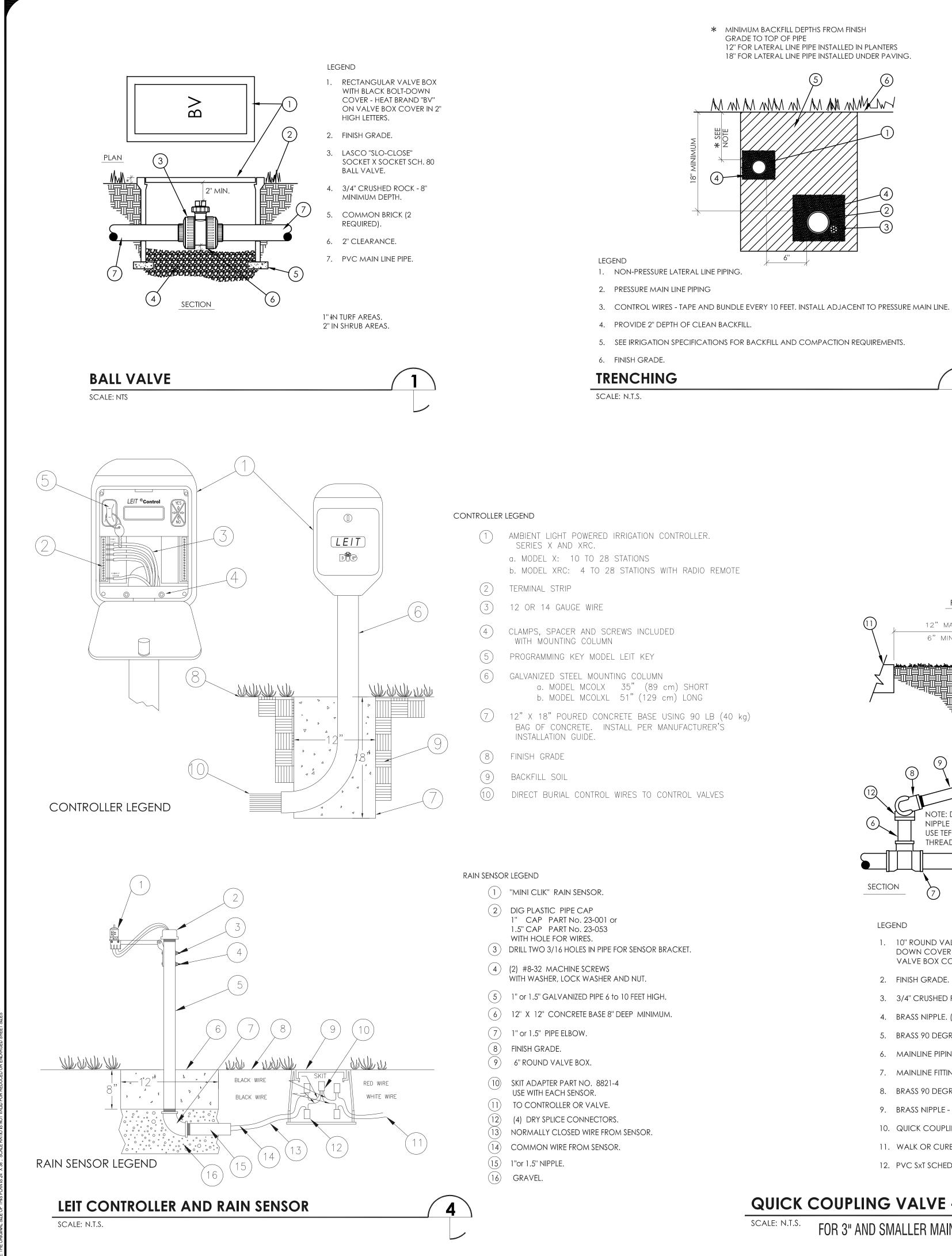
UA	TION EQU	IPMENT L	EGEND	ISSUE STATUS
OL	MANUFACTURER	MODEL NO.	DESCRIPTION RAD. GPM NOZZLE PSI	REV.         DATE         DESCRIPTION           6         09-24-21         DRM COMMENTS
	RAIN BIRD	1401	FLOOD BUBBLER ON RISER NA 0.25 1401 30	704-12-22REVISED MW DISH SIZE806-03-22ADDED AS-BUILT LANDSCAPE
	SUPERIOR	NA SLO-CLOSE	REMOTE CONTROL VALVE. SIZE NOTED. SERIES FULL BLOCK TRUE UNION SCHEDULE 80 PVC BALL VALVES W/EPDM O-RINGS, THERMOPLASTIC GEAR	906-30-22ADDED NEW LANDSCAPE1008-12-22REVISED TOWER HEIGHT
	RAIN BIRD	NA	DRIVEN OPERATING NUT AND SOCKET END CONNECTORS. LINE SIZE $33NP_{4}^{3''}$ QUICK COUPLING VALVE	1108-30-22ADDED T-MOBILE EQUIPMENTS1209-12-22REVISED PER COMMENTS
<b>\</b>	LEIT	XRC 4-ST	LEIT XRC 4 STATION WATERPROOF, WIRELESS CONTROLLER POWERED BY SOLAR. INSTALL WITH PEDESTAL W/MCOL XL51, LEIT KEY (PROGRAM KEY) INSTALLED AS PER THE MFGR SPECS. INSTALL RAIN SENSOR PER DETAIL	1310-19-22T-MOBILE COMMENTS1412-13-22LANDSCAPE CHANGES
	NEW BURIED PRESS COLORED PIPE FOI		G - PVC SCHEDULE 40 WITH SOLVENT WELDED JOINTS FOR SIZES 1-1/2" AND SMALLER. SIZE NOTED - USE WHITE	
v — v —	IRRIGATION PIPE SL	eeve installed und	OLVENT WELD, BURY MIN. 12" BELOW GRADE. SIZE NOTED ON PLAN. DER PAVED AREAS SHALL BE INSTALLED BY IRRIGATION CONTRACTOR. COORDINATE INSTALLATION OF	ARCHITECTURE   ENGINEERING   CONSULTING 26 EXECUTIVE PARK   SUITE 170
ο <u> </u> σ <u> </u>	IRRIGATION SLEEVE - SIZE NOTED	S UNDER ROADWAY	WITH GENERAL CONTRACTOR - USE PVC SCHEDULE 40 PIPE FOR IRRIGATION PIPING INSTALLED UNDER PAVING	
•		N G.P.M. FOR ELECT	station number - note b-x means station number to be determined RIC Control Valves. Size	15505 SAND CANYON AVENUE, D1 IRVINE, CA 92618
				T · · Mobile
				stick together
				2008 MCGAW AVENUE IRVINE, CA 92614
	A-1	4.4.0"		PROPRIETARY INFORMATION THE INFORMATION CONTAINED IN THIS SET OF DRAWINGS IS PROPRIETARY & CONFIDENTIAL TO VERIZON WIRELESS
	1" 3.0 TREES	1 1/2"	APPROX. LOCATION FOR (N) IRRIGATION CONTROLLER. SEE NOTE 2	VERIZON WIRELESS ANY USE OR DISCLOSURE OTHER THAN AS IT RELATES TO VERIZON WIRELESS IS STRICTLY PROHIBITED
		and the second		
		and the second sec		
	. Standard and a	,* * /		
	In the second seco			
URINE IRITE	* * .			
++				
/			S = S S = S = S S = S S = S = S S = S = S = S = S = S = S = S = S = S =	5944 LUTHER LANE, SUITE 72
	l	FUTURE CARRI	FR'A'	DALLAS, TX 75225
		EQUIPMENT A		
			S     =     S     M       I     =     I     I       I     S     =     I       I     S     =     I       I     S     =     I       I     S     =     I       I     S     =     I	ISED ARCI
				Cth DK DO THE
				★ C-18015 REN. 11/23
				FIF OF CALIFORT
	A LEY			
V		; ; ;		
ADO				HOWEE
F/D0-				
-F/D0				
- F/DG	 \			357 MAIN STREET
	<b>₽</b> /00			PIRU, CA 93040
	F/DC	F/DC		SHEET TITLE:
				ENLARGED IRRIGATION PLA

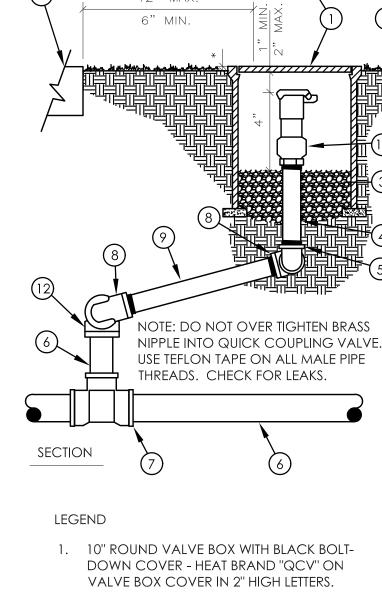


<b>I-02</b>
SHEET 13 OF 15

 NORTH
 0
 1'
 2'
 5'
 SCALE:

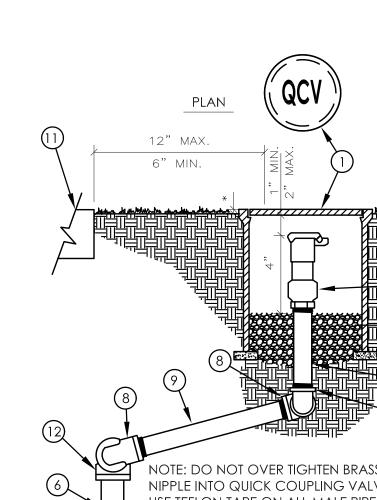
 3/16"=1'-0"
 3/16"=1'-0"

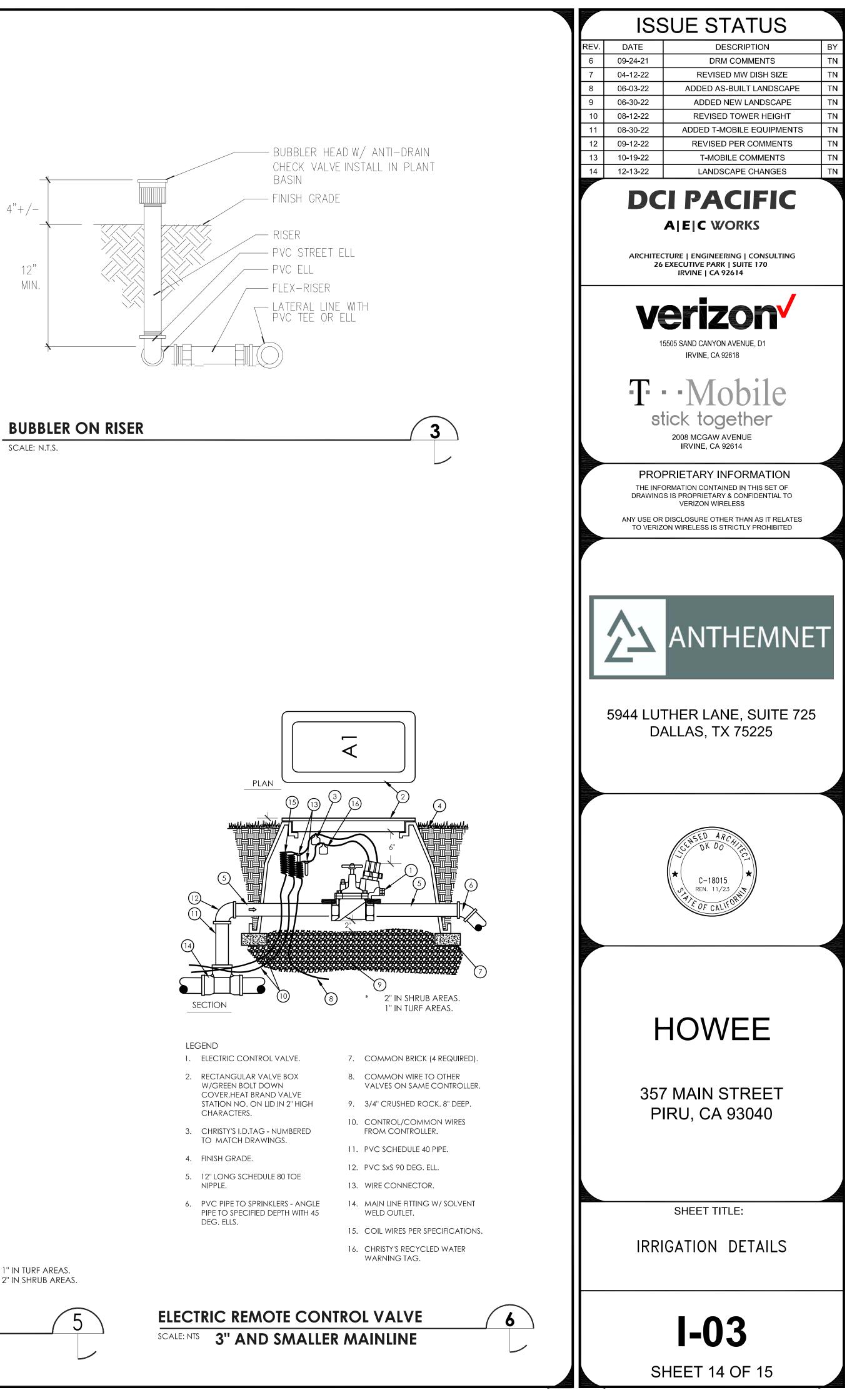


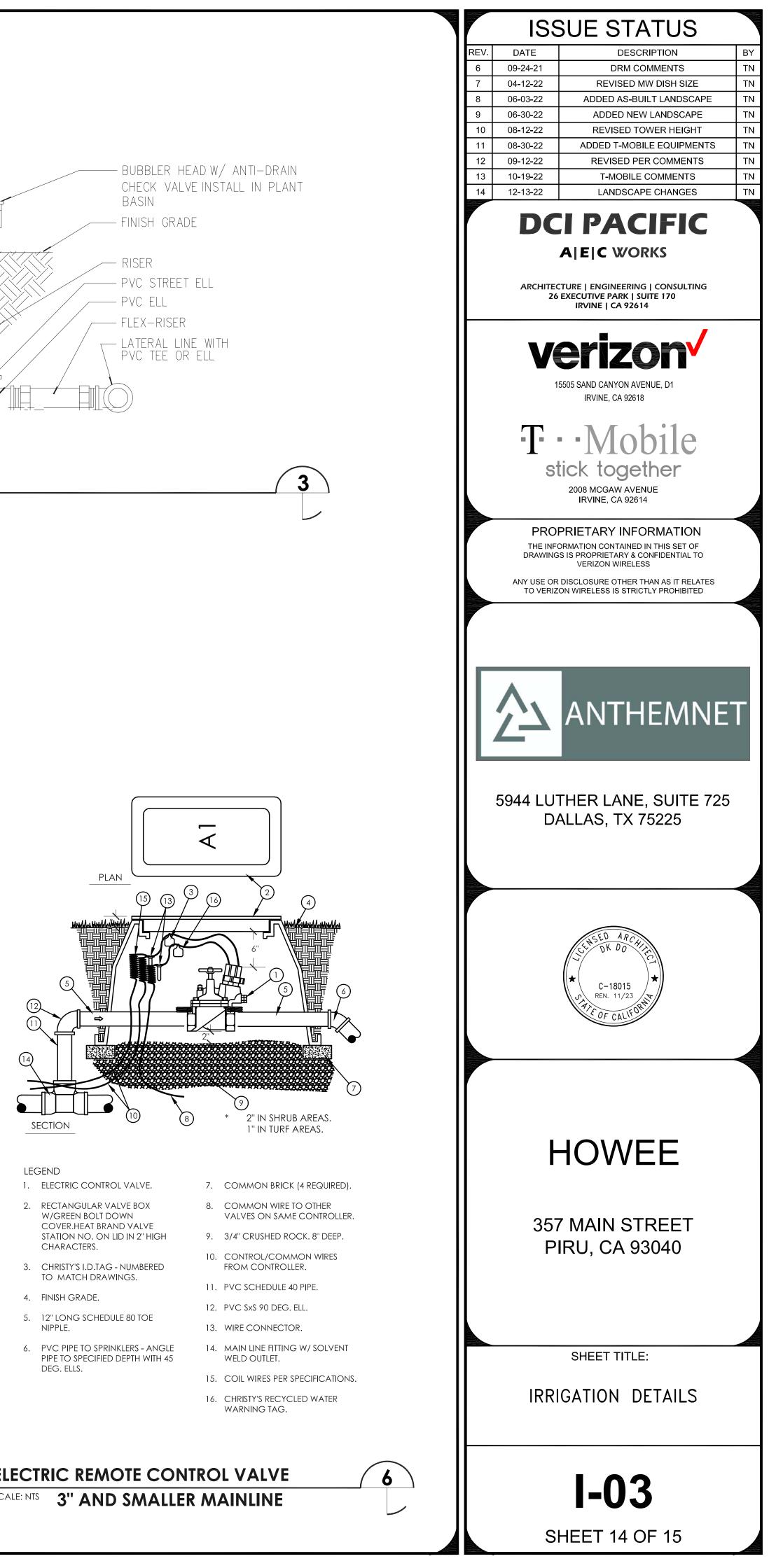


3. 3/4" CRUSHED ROCK. 6" MINIMUM DEPTH.

4. BRASS NIPPLE. (LENGTH AS REQUIRED).







# QUICK COUPLING VALVE - IN BOX

# FOR 3" AND SMALLER MAINLINE

2. FINISH GRADE.

5. BRASS 90 DEGREE ELL.

6. MAINLINE PIPING.

7. MAINLINE FITTING.

11. WALK OR CURB.

8. BRASS 90 DEGREE STREET ELL.

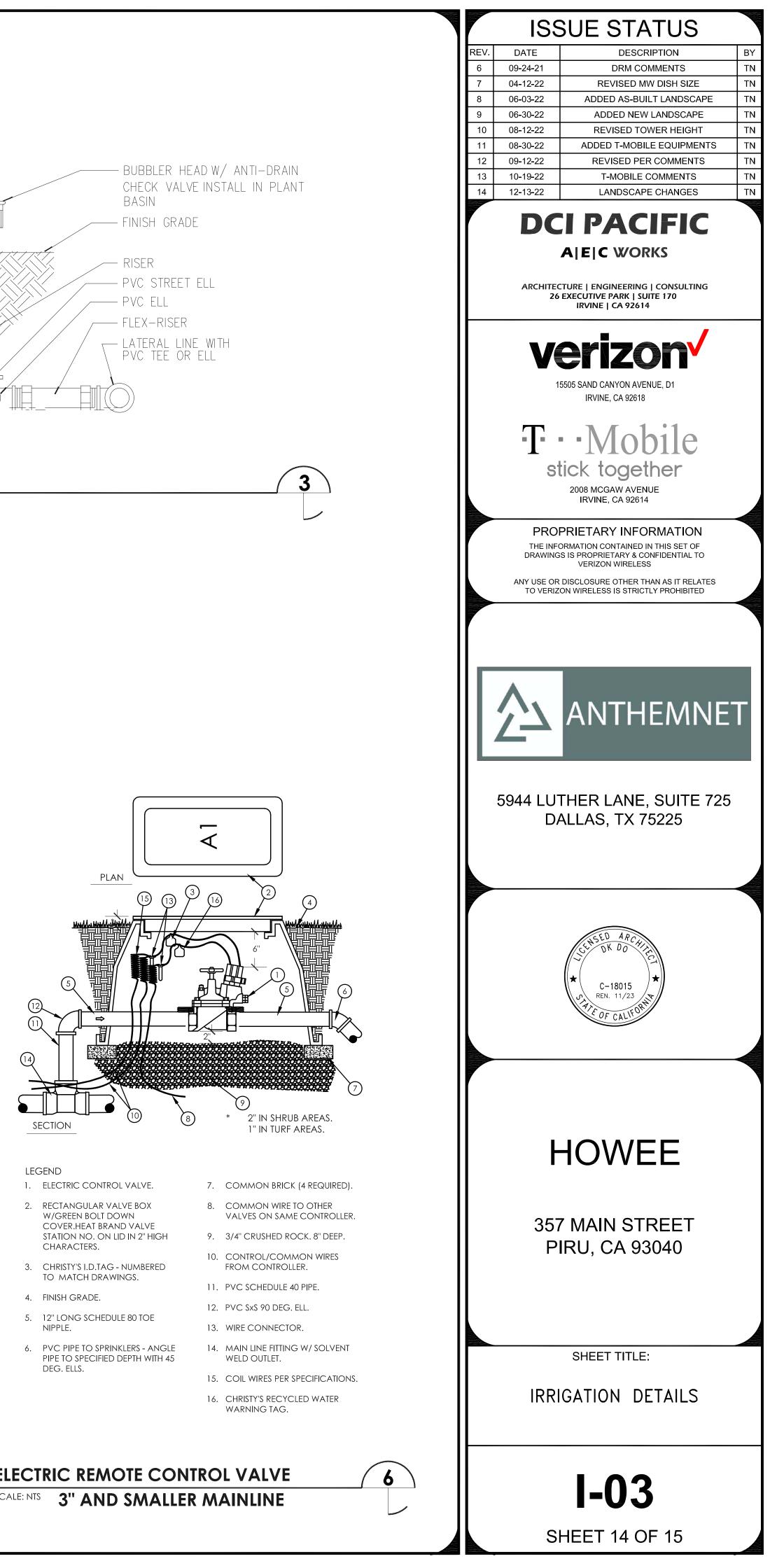
9. BRASS NIPPLE - 6" LONG.

10. QUICK COUPLING VAVLE.

12. PVC SxT SCHEDULE 40 90° ELBOW.







# NOTES:

- 1. CROWN OF ROOTBALL TO BE 1" ABOVE FINISH GRADE.
- 2. BOX TREES 36" OR LARGER SHALL BE TRIPLE GUYED OR TRIPLE STAKED. ROOTBALL STAKING OR GUYING (DUCKBILL SYSTEM FROM EARTH ANCHOR OR EQUAL)
- (1) 1/2" DIAMETER WHITE PVC, OR APPROVED EQUAL
- (2) A SHALLOW BASIN 2" DEEP SHALL BE FORMED AROUND ROOT BALL BELOW FINISH GRADE. TREES PLANTED IN TURF AREAS SHALL NOT HAVE BASINS.
- (3) APPROPRIATE METAL OR PVC ANCHOR
- (4) TURNBUCKLE, TYPICAL
- (5) GUY WIRES TO BE OF No. 9 GAUGE DURABLE
- ZINC COATED IRON, OR APPROVED EQUAL
- (6) FINISH GRADE
- 7 TREES INSTALLED WITHIN TURF AREAS SHALL BE INSTALLED WITH 'ARBOR-GARD', OR APPROVED EQUAL, AT BASE OF TRUNK
- (8) ROOT BALL
- (9) BACKFILL
- 10 2-PLY REINFORCED RUBBER OR PLASTIC GARDEN HOSE 1/2"-3/4" DIAMETER, OR APPROVED EQUAL, TO COVER WIRE AND PROTECT AGAINST GIRDLING OF TREE.

# **TREE PLANTING**

NOT TO SCALE

# LANDSCAPE NOTES

CONTRACTOR SHALL PROVIDE ALL LABOR, MATERIALS, AND EQUIPMENT NECESSARY TO FURNISH AND INSTALL PLANT MATERIAL AS SHOWN ON THE DRAWINGS AND AS DESCRIBED IN THE SPECIFICATIONS.

UNLESS DESIGNATED ON THE DRAWINGS OTHERWISE, STRUCTURAL IMPROVEMENTS AND HARDSCAPE SHALL BE INSTALLED PRIOR TO PLANTING OPERATIONS.

ALL WORK ON THE IRRIGATION SYSTEM, INCLUDING HYDROSTATIC, COVERAGE, AND OPERATIONAL TESTS AND THE BACKFILLING AND COMPACTION OF TRENCHES SHALL BE PERFORMED PRIOR TO PLANTING OPERATIONS.

PLANT LIST ON THE DRAWINGS SHALL BE USED AS A GUIDE ONLY. CONTRACTOR SHALL TAKEOFF & VERIFY SIZES & QUANTITIES BY PLAN CHECK.

SAMPLES OF FERTILIZERS, ORGANIC AMENDMENT, SOIL CONDITIONERS, AND SEED SHALL BE SUBMITTED PRIOR TO INCORPORATION. CONTRACTOR SHALL FURNISH TO THE CITY/OWNER'S AUTHORIZED REPRESENTATIVE A CERTIFICATE OF COMPLIANCE FOR SUCH FURNISHED MATERIALS.

LOCATIONS OF PLANT MATERIAL SHALL BE REVIEWED ON SITE BY THE CITY/OWNER'S AUTHORIZED REPRESENTATIVE PRIOR TO INSTALLATION.

AMENDMENTS, AS INDICATED IN THE SOILS REPORT SHOWN ON THE DRAWINGS, ARE BASED ON AGRICULTURAL SUITABILITY SOILS TESTS PERFORMED PRIOR TO GRADING AND WERE PRESENTED FOR BIDDING PURPOSES. IF NO SOILS REPORT EXISTS, CONTRACTOR SHALL PROPOSE ON AMENDMENTS AS STATED IN THE SPECIFICATIONS. CONTRACTOR SHALL OBTAIN AGRICULTURAL SOILS TESTING AND RECOMMENDATIONS AFTER GRADING OPERATIONS AND PRIOR TO PLANT INSTALLATION.

TREES SHALL BE PLANTED NO CLOSER THAN TEN FEET (10') FROM UTILITIES. TREES PLANTED WITHIN FIVE FEET (5') OF HARDSCAPE OR STRUCTURES SHALL BE INSTALLED WITH A ROOT BARRIER AS APPROVED BY THE CITY/OWNER'S AUTHORIZED REPRESENTATIVE.

IF, DURING PLANTING OPERATIONS THERE SEEMS TO BE MINIMAL OR NO PERCOLATION IN PLANTING PITS, CONTRACTOR SHALL CEASE PLANTING OPERATIONS AND IMMEDIATELY NOTIFY THE CITY/OWNER'S AUTHORIZED REPRESENTATIVE TO DISCUSS ALTERNATIVE TO MAINTAINING POSITIVE ROOTBALL DRAINAGE MEASURES.

CONTRACTOR SHALL INSPECT AND VERIFY IRRIGATION SYSTEM IS WORKING PROPERLY. CONTRACTOR SHALL REPLACE AND/OR REPAIR DAMAGED IRRIGATION COMPONENTS.

### SOIL TEST:

AFTER SOIL HAS BEEN SET IN PLACE & PRIOR TO ANY SOIL PREPARATION, THE CONTRACTOR SHALL FURNISH SOIL TESTS OF THE SITE FOR AGRICULTURAL FERTILITY AND TO DETERMINE PROPER SOIL AMENDMENTS. TEST ARE TO BE PERFORMED BY A MEMBER OF THE CALIFORNIA ASSOCIATION OF AGRICULTURAL LABORATORIES WITH COPIES SENT TO THE OWNER & LANDSCAPE ARCHITECT, PRIOR TO INSTALLATION.

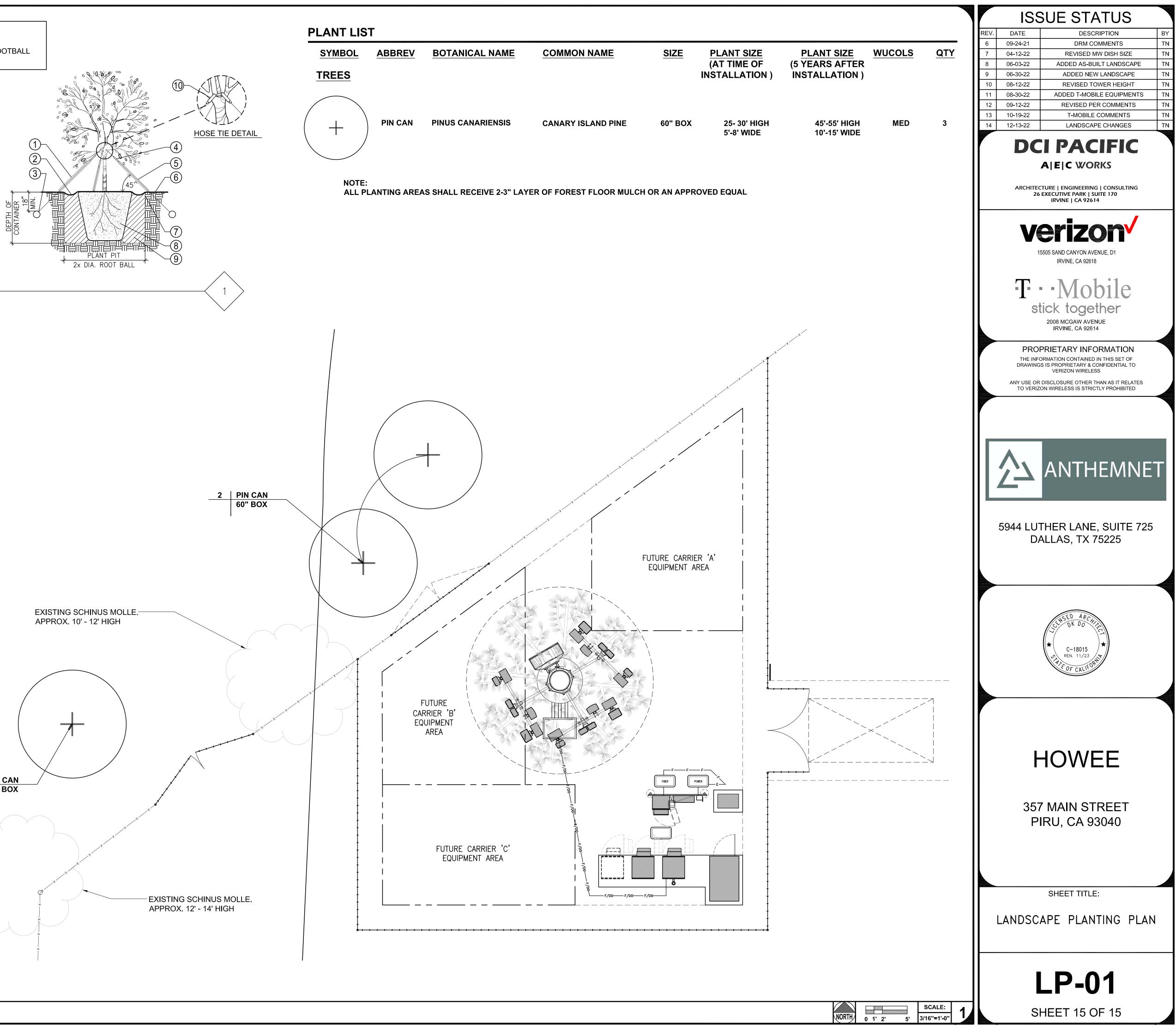
### SOIL PREPARATION:

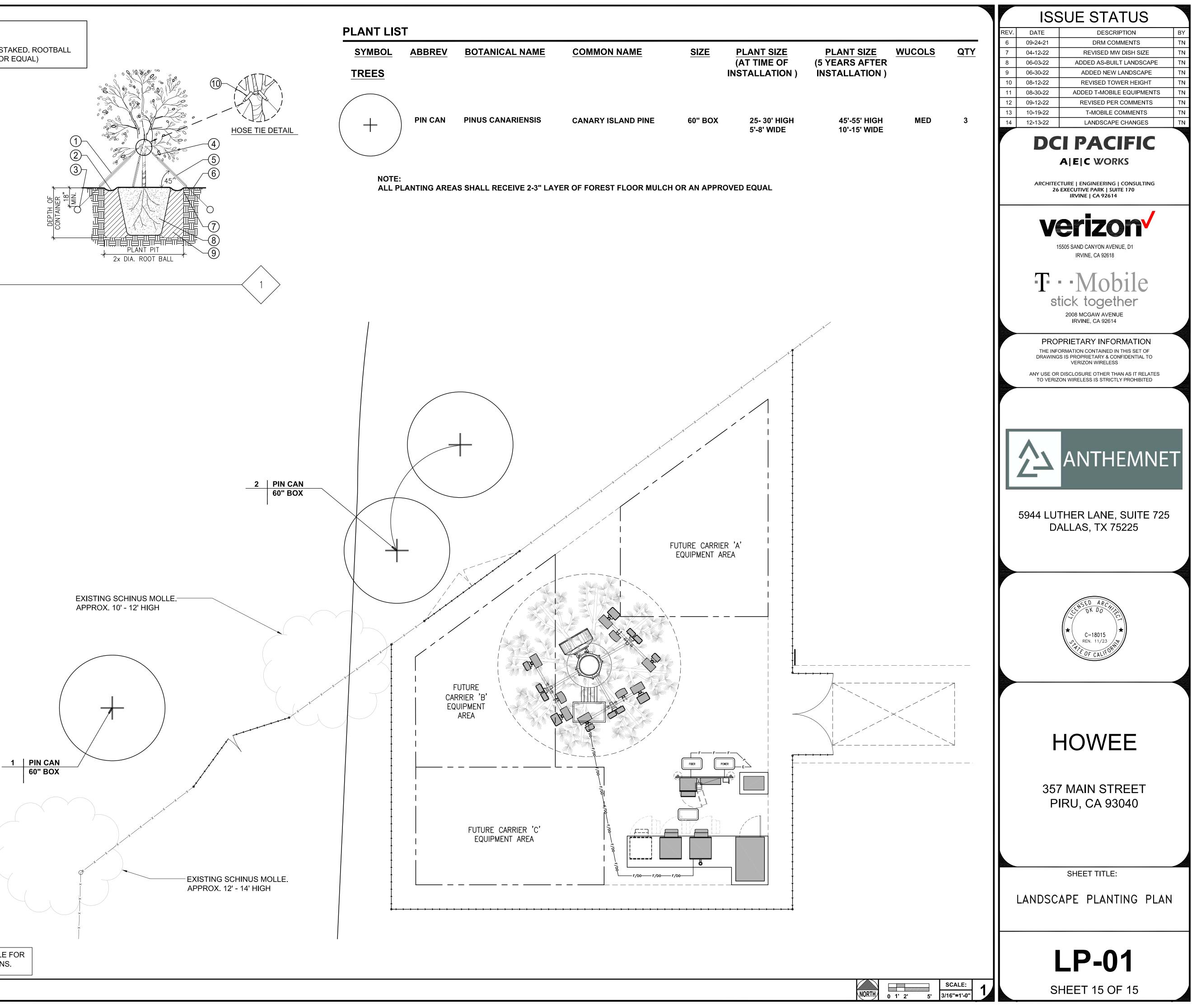
THE FOLLOWING IS PROVIDED FOR BID PURPOSES ONLY AND SHALL BE MODIFIED AS NECESSARY GIVEN THE RESULTS OF THE SOILS TEST. THE CONTRACTOR SHALL BE PREPARED TO PROVIDE DELIVERY SLIPS AND EMPTY FERTILIZER BAGS ON SITE FOR VERIFICATION OF MATERIAL.

1. BACKFILL MIX FOR USE OF PLANTING ALL SHRUBS. 6 PARTS BY VOLUME ON SITE SOIL.

- 4 PARTS BY VOLUME ORGANIC AMENDMENT 1 LB. 12-12-12 COMMERCIAL FERTILIZER PER
- CUBIC YARD.
- 1 LB. IRON SULFATE PER CU. YD. OF MIX.
- 2. PLANT TABLETS FOR ALL SHRUBS: 3-21 GRAM AGRIFORM FERTILIZER TABLET PER 5 GAL SHRUB ADJACENT TO THE ROOTBALL.
- TOP DRESSING: ALL SHRUB AREAS ARE TO BE TOP DRESSED WITH 3" THICK LAYER OF SHREDDED TREE BARK. DECORATIVE BARK MAY BE USED IN WINDY AREAS.

DRAWINGS ARE DIAGRAMMATIC. CONTRACTOR SHALL BE RESPONSIBLE FOR ADJUSTMENTS NECESSARY TO CONFORM TO ACTUAL FIELD CONDITIONS.





# LANDSCAPE PLANTING PLAN



**County of Ventura · Resource Management Agency** 800 S. Victoria Avenue, Ventura, CA 93009 • (805) 654-2478 • www.vcrma.org/divisions/planning

# Exhibit 4

# ANTHEMNET PIRU PL22-0069 CONSISTENCY WITH THE GENERAL PLAN AND PIRU AREA PLAN

The 2040 Ventura County General Plan *Goals, Policies and Programs* (2020, page 1-1) states:

All area plans, specific plans subdivision, public works projects, and zoning decisions must be consistent with the direction provided in the County's General Plan.

Furthermore, the Ventura County NCZO (Section 8111-1.2.1.1.a) states that in order to be approved, a project must be found consistent with all applicable policies of the Ventura County General Plan.

Evaluated below is the consistency of the proposed project with the applicable policies of the General Plan *Goals, Policies and Programs*.

1. LU-16.1 Community Character and Quality of Life: The County shall encourage discretionary development to be designed to maintain the distinctive character of unincorporated communities, to ensure adequate provision of public facilities and services, and to be compatible with neighboring uses.

The proposed facility is designed to have the least amount of visual impact while ensuring the adequate provision of public facilities and services. The WCF will provide radio telecommunication services to the surrounding area and is compatible with the neighboring uses.

Based on the above discussion, the proposed project is consistent with General Plan Policy LU-16.1.

2. LU-16.2 Urban Design Standards for Commercial and Industrial Development: The County shall require that discretionary commercial and industrial developments maintain high standards of urban design and environmental quality by incorporating compact form, maximizing pedestrian access and safety, and minimizing land use conflicts and traffic congestion.

The proposed WCF will be located on a stealth antenna support structure designed as a faux Pine tree and helps maintain a high standard of urban design and environmental quality. The stealth design of the facility and location minimizes land use conflicts and will have no impact on traffic congestion.

> County of Ventura Planning Director Hearing Case No. PL22-0069 Exhibit 4 - General Plan Analysis

Based on the above discussion, the proposed project is consistent with General Plan Policy LU-16.2.

**3. LU-16.10 Visual Access for Rural Development:** The County shall encourage discretionary development in rural areas to maintain views of hillsides, beaches, forests, creeks, and other distinctive natural areas through building orientation, height, and bulk.

The proposed WCF will be located on a property zoned manufacturing and developed with a citrus packing plant and related operations. The project is designed as a faux Pine tree that helps maintain a high standard of urban design and environmental quality. The stealth design of the facility and location minimizes land use conflicts and maintains the existing views of the hillsides.

Based on the above discussion, the proposed project is consistent with General Plan Policy LU-16.10.

4. PFS-7.1 Accessible Public Utilities: The County shall work with utility companies and service providers to ensure that gas, electric, broadband, cellular mobile communications, cable television, and telephone utility transmission lines are located appropriately to provide for adequate services throughout the unincorporated area.

The proposed WCF will ensure that cellular mobile communications infrastructure is provided for adequate services throughout the unincorporated area. The location of the facility is located appropriately to blend seamlessly into the surrounding environment.

Based on the above discussion, the proposed project is consistent with General Plan Policy PFS-7.1.

**5. PFS-7.5 Broadband Service Access:** The County shall encourage broadband service providers to expand service areas and provide high quality access to broadband (high-speed internet) and cellular mobile communications services to residents and businesses, including unserved and underserved areas.

The proposed WCF will provide service to the unincorporated community of Piru and Highway 126 and provides high quality access to cellular mobile communications. The construction of the facility and ability to add additional antennas ensures that the residents and businesses will maintain a high quality of service.

Based on the above discussion, the proposed project is consistent with General Plan Policy PFS-7.5.

6. COS-3.1 Scenic Roadways: The County shall protect the visual character of scenic resources visible from state of County designated scenic roadways.

The proposed WCF will not be prominently visible from any County designated scenic roadways. The design as a stealth faux Pine tree will help the facility blend seamlessly with the surrounding trees and visual character of nearby scenic resources. No new visual impacts will be generated from the implementation of the proposed project.

Based on the above discussion, the proposed project is consistent with General Plan Policy COS-3.1.

**7. HAZ-1.1 Fire Prevention Design and Practices:** The County shall continue to require development to incorporate design measures that enhance fire protection in areas of high fire risk. This shall include but is not limited to incorporation of fire-resistant structural design, use of fire-resistant landscaping, and fuel modification around the perimeter of structures.

**HAZ-1.2 Defensible Space Clear Zones:** The County shall require adherence to defensible space standards, or vegetation "clear zones," for all existing and new structures in areas that are designated as Hazardous Fire Areas by the Ventura County Fire Protection District and High Fire Hazard Severity Zones by the California Department of Forestry and Fire Protection.

The proposed WCF will meet all Ventura County Fire Protection District standards. The Fire Protection District has conditioned the project to comply with all requirements. No new conflicts will occur with the implementation of the proposed project.

Based on the above discussion, the proposed project is consistent with General Plan Policy HAZ-1.1 and HAZ-1.2.

8. LU-17.1 Providing Equitable Public Services: Within designated disadvantaged communities, the County shall consider environmental justice issues as they relate to the equitable provision of public services and infrastructure such as parks, recreational facilities, community gardens, public safety facilities, and other beneficial uses that improve the overall quality of life.

The proposed WCF will enhance public services by adding high quality wireless communication capabilities and broadband service to the surrounding community. The facility will enhance public safety in the area by providing communication infrastructure with backup generators to ensure communication in times of emergency. With the increased use of wireless communication among individuals, and the growing population in the town of Piru, the facility should enhance the quality of life in the area. The design of the facility as a stealth pine tree is of high

quality and allows the ability to upgrade technologies quickly and effectively when available.

Based on the above discussion, the proposed project is consistent with General Plan Policy LU-17.1.

**9.** LU-17.2 Siting of Uses: Within designated disadvantaged communities, the County shall consider environmental justice issues as they relate to potential health impacts associated with land use decisions to reduce the adverse health effects of hazardous materials, industrial activities, and other uses that may negatively impact health or quality of life for affected county residents.

The only hazardous materials related to the proposed project is the Diesel fuel from the emergency backup generators and the battery packs included with the proposal. The project has been reviewed and conditioned by the Ventura County Environmental Health Division to make certain that they are stored and handled according to County code. No negative health or quality of life impacts are associated with the proposed project.

Based on the above discussion, the proposed project is consistent with General Plan Policy LU-17.2.

**10.LU-17.6 Negative Impacts from Potential Hazards Within Designated Disadvantaged Communities Policy:** The County shall work to reduce or prevent negative impacts associated with environmental hazards, including industrial and roadway generated pollution, to people who are living and working in close proximity to these uses.

The proposed WCF will not add any roadway generated pollutions or negative impacts associated with environmental hazards. The facility will provide high quality wireless communication infrastructure to assure the community of Piru has coverage and capacity for making cellular phone calls. The co-location nature of the facility will allow three carriers to occupy the tower, benefiting the community by only having one, centrally located facility, as opposed to multiple facilities in different locations.

Based on the above discussion, the proposed project is consistent with General Plan Policy LU-17.6.

**11.LU-18.2 Input on Proposed Planning Activities Within Designated Disadvantaged Communities Policy:** The County shall facilitate opportunities for community members and stakeholders to provide meaningful and effective input on proposed planning activities early on and continuously throughout the public review process. The County Planning Division notified the Piru Neighborhood Council (PNC) early on in the permitting process and continuously throughout the review process. The project was taken to the PNC for review and input from community members related to the design and other elements of the proposal. After discussion and materials provided to the PNC, the council voted 5-0 to approve the project as proposed.

Based on the above discussion, the proposed project is consistent with General Plan Policy LU-18.2.

**12.LU-18.3 Time and Locations of Public Engagement Opportunities:** Within designated disadvantaged communities, the County shall aim to hold meetings, workshops, and other public engagement opportunities at times and locations that make it convenient for community members to attend, particularly stakeholders who are the most likely to be directly affected by the outcome.

All discretionary development permits to be issued in the community of Piru are required to be reviewed by the Piru Neighborhood Council (PNC). This project was distributed to the PNC for review and a presentation was given to the community of Piru for comments and recommendations. The meeting was held in a central location, outdoors at the Piru Train Depot, and at a time convenient to the community. The PNC voted 5-0 to approve the project as proposed.

Based on the above discussion, the proposed project is consistent with General Plan Policy LU-18.3.

**13.PFS-1.4 Collaboration on Infrastructure and Public Service Deficiencies Policy:** The County shall collaborate with the cities in Ventura County, neighboring jurisdictions, special districts, and regional agencies to address issues of mutual interest and concern, including infrastructure and public service deficiencies, particularly in Designated Disadvantaged Communities.

The proposed WCF will provide high quality wireless communication infrastructure to the community of Piru. The stealth nature of the facility, designed as a faux Pine tree, and the requirement to add additional screening trees to help blend the facility into the community will help address public service deficiencies.

Based on the above discussion, the proposed project is consistent with General Plan Policy PFS-1.4.

**14.P-2.1 Land Use Map Conformance:** The County shall require commercial development to be located in conformance with the Land Use Map which has been developed in accordance with the above goals and objectives.

The proposed WCF is located on a parcel zoned M2 (Light Industrial) and is located in conformance with the Land Use Map for the Piru Area Plan. The stealth design of the facility, and addition of live pine trees for screening, will help the WCF blend into the surroundings.

Based on the above discussion, the proposed project is consistent with General Plan Policy P-2.1.

**15.P-2.2 Land Use Compatibility:** The County shall subject new commercial development to either a Planned Development or Conditional Use Permit to assure compatibility with adjacent land uses. Such review shall give careful attention to landscaping, signage, access, site, and building design and size, drainage, on-site parking and circulation, operating hours, fencing, and mitigation of nuisance factors.

The proposed project is subject to a Conditional Use Permit which ensures compatibility, with the adjacent land uses. The project is located on a manufacturing zoned parcel with adjacent residentially zoned properties. The WCF will be required to include screening trees of sufficient size to properly blend the facility in with the surrounding landscape. Fencing and signage is included to keep individuals out of the leased area and the required FCC signage is required to be posted on the exterior of the fence.

Based on the above discussion, the proposed project is consistent with General Plan Policy P-2.2.

**16.P-7.5 Hazardous Materials and Waste:** The County shall require hazardous materials and wastes to be stored, handled, and disposed in a manner approved by the Environmental Health Division.

The only hazardous waste related to the proposed project is the Diesel fuel from the emergency backup generators and the battery packs included with the proposal. The project has been reviewed and conditioned by the Ventura County Environmental Health Division to make certain that they are stored and handled according to County code.

Based on the above discussion, the proposed project is consistent with General Plan Policy P-7.5.

**17.P-20.1 Piru Neighborhood Council:** The Board of Supervisors shall continue to recognize the Piru Neighborhood Council as the 'public review group for the Piru Area of Interest. The County shall require all applications for discretionary permits and all environmental documents for projects located within the Piru Area of Interest be distributed to the Piru Neighborhood Council.

The Board of Supervisors continues to recognize the Piru Neighborhood Council (PNC) as the public review group for the Piru Area of Interest. All discretionary development permits are required to be reviewed by the PNC. This project was distributed to the PNC for review and a presentation was given to the community of Piru for comments and recommendations. The PNC voted 5-0 to approve the project as proposed.

Based on the above discussion, the proposed project is consistent with General Plan Policy P-20.1.

**18. P-20.2 Notifications to the Piru Neighborhood Council:** All County departments shall make an effort to notify the Piru Neighborhood Council concerning issues and programs of importance to the Piru area prior to decisions being made regarding these matters.

As indicated above, all discretionary development permits are required to be reviewed by the PNC. This project was distributed to the PNC for review and a presentation was given to the community of Piru for comments and recommendations. The PNC voted 5-0 to approve the project as proposed.

Based on the above discussion, the proposed project is consistent with General Plan Policy P-20.2.

# EXHIBIT 5

# DRAFT CONDITIONS OF APPROVAL Conditional Use Permit No. PL22-0069

# Anthemnet Co-Location Facility-Piru T-Mobile Site Number SV13673A Verizon Site Name Howee

# **RESOURCE MANAGEMENT AGENCY CONDITIONS**

### Planning Division

### 1. Project Description

This Conditional Use Permit (CUP) is based on, and limited to, compliance with the project description stated in this condition, Exhibits 1-6 of the Planning Director hearing on August 24, 2023, and the remaining conditions of approval set forth below. Together, these conditions and documents describe the "Project."

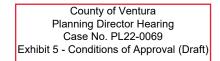
Any deviations from the Project must first be reviewed by the County to determine if they conform to the conditions of approval of CUP PL22-0069. Project deviations may require a modification of this permit and further environmental review pursuant to the California Environmental Quality Act (CEQA). Any deviation from the Project that is implemented without the required County approval constitutes a violation of this permit and applicable law.

The Project description is as follows:

This CUP authorizes the installation and operation of an unmanned wireless communication facility (WCF) owned by Anthemnet for a 10-year period.

The stealth WCF would be installed within a 2,500-square foot lease area and be comprised of a 55-foot-tall faux Pine tree (60-feet to top of concealment elements) and associated ancillary equipment. The lease area would be enclosed within a 8-foot-high chain link fence. Two emergency generators are also proposed to be maintained within the lease area. The T-Mobile and Verizon equipment mounted on the faux Pine would include:

- Twelve Verizon panel antennas mounted at 51 feet above ground level;
- Six T-Mobile panel antennas mounted at 40-feet above grade level;
- 12 Remote Radio Units (RRUs) mounted behind the panel antennas;
- One 6-foot diameter microwave dish antenna.



• Five equipment cabinets ground mounted in lease area

The WCF will be unmanned, except for occasional periodic maintenance visits, and will operate 24 hours a day, 365 days per year. Access to the facility is available from Main Street, a public, paved road and up a private paved driveway. Water service is not required to operate or maintain the proposed project, and no exterior lighting or grading is proposed.

The development, use, and maintenance of the property, the size, shape, arrangement, and location of structures, shall conform to the project description above and all approved County land use hearing exhibits in support of the Project and remaining conditions of approval below.

### 2. <u>CUP Modification Review</u>

Prior to undertaking any operational or construction-related activity which is not expressly described in these conditions, the Permittee shall first contact the Planning Director to determine if the proposed activity requires a modification of this CUP. The Planning Director may, at the Planning Director's sole discretion, require the Permittee to file a written and/or mapped description of the proposed activity in order to determine if a CUP modification is required. If a CUP modification is required, the modification shall be subject to:

- a. The modification approval standards of the Ventura County Ordinance Code in effect at the time the modification application is acted on by the Planning Director; and,
- b. Environmental review, as required pursuant to the California Environmental Quality Act (*CEQA; California Public Resources Code, §§ 21000-21178*) and the State CEQA Guidelines (*California Code of Regulations, Title 14, Chapter 3, §§ 15000-15387*), as amended from time to time.

### 3. Acceptance of Conditions and Schedule of Enforcement Responses

The Permittee's acceptance of this CUP and operations under this CUP shall be deemed to be acceptance by the Permittee of all conditions of this CUP. Failure to abide by and comply with any condition for the granting of this CUP shall constitute grounds for enforcement action provided in the *Ventura County Non-Coastal Zoning Ordinance* (Article 14), which include, but are not limited to, the following actions:

- Public reporting of violations to the Planning Commission and/or Board of Supervisors;
- Suspension of the permitted land uses (Condition of Approval No. 1);
- Modification of the CUP conditions listed herein;
- Recordation of a "Notice of Noncompliance" on the deed to the subject property;

- The imposition of civil administrative penalties; and/or,
- Revocation of this CUP.

It is the Permittee's or the Permittee's successors-in-interest's responsibility to be aware of, and to comply with, the CUP conditions and all applicable federal, state, and local laws and regulations.

### 4. Time Limits

- a. Use Inauguration:
  - (1) The decision to grant this CUP becomes effective upon the expiration of the 10-day appeal period following the date of decision, or when any appeals of the decision are finally resolved. Once the decision becomes effective, the Permittee must obtain a Zoning Clearance for use inauguration in order to initiate the land uses set forth in Condition of Approval No. 1.
  - (2) This CUP shall expire and become null and void if the Zoning Clearance for Use Inauguration has not been issued within one year from the date the CUP becomes effective (See Ventura County Non-Coastal Zoning Ordinance [2010, § 8111-4.7]). The Planning Director may grant a oneyear extension of the deadline to obtain the Zoning Clearance for Use Inauguration if the Permittee can demonstrate to the satisfaction of the Planning Director that the Permittee has made a diligent effort to inaugurate the permitted land use, and the Permittee has requested the extension in writing prior to the expiration of the one-year period.
  - (3) Prior to the issuance of the Use Inauguration Zoning Clearance, all fees and charges billed to that date by any County agency, as well as all fines, penalties, and sureties, must be paid or submitted in full. After issuance of the Use Inauguration Zoning Clearance, any final billed processing fees must be paid within 30 days of the billing date or the County may revoke this CUP.
- b. <u>Permit Expiration:</u>

This CUP will expire on XX/XX/2033.

The uses authorized by this CUP may be temporarily extended beyond the CUP expiration date when an application for permit renewal is actively under consideration. In accordance with § 8111-2.10 of the *Ventura County Non-Coastal Zoning Ordinance*, permits being processed for renewal shall remain in full force and effect until the renewal request is acted on when:

- (1) An application for a permit modification (renewal) is filed and accepted as "complete" by the Planning Division prior to expiration of the permit (§ 8111-6); and
- (2) The Permittee is in compliance with all terms and conditions of the original permit at the time the application for renewal is filed.

## 5. Documentation of Compliance with Other Agencies' Requirements

**Purpose:** To ensure compliance with and notification of federal, state, or local government regulatory agencies that have requirements that pertain to the project that is the subject of this CUP.

**Requirement:** The Permittee shall provide the Planning Division with documentation (e.g., copies of correspondence, reports, or information related to issues permits or agreements from other agencies, which are required pursuant to a condition of this CUP) to verify that the Permittee has obtained or satisfied all applicable federal, state, and local entitlements and conditions that pertain to the project.

**Documentation:** The Permittee shall provide this documentation to the County Planning Division in the form that is acceptable to the agency issuing the entitlement or clearance, to be included in the Planning Division project file.

**Timing:** Copies of all correspondence, reports, or information related to issues covered by this permit, which are received by the Permittee from, or sent by the Permittee to, other Federal, State, or local jurisdictions or agencies shall be provided to the Planning Division within 30 days of their receipt/issuance. The documentation shall be submitted to the Planning Division prior to the issuance of the Zoning Clearance for construction or as dictated by the respective agency.

**Monitoring and Reporting:** The Planning Division shall maintain the documentation provided by the Permittee in the respective project file. In the event that the federal, state, or local government regulatory agency prepares new documentation due to changes in the project or the other agency's requirements, the Permittee shall submit the new documentation within 30 days of receipt of the documentation from the other agency.

## 6. <u>Notice of CUP Requirements and Retention of CUP Conditions on the Project</u> <u>Site</u>

**Purpose:** To ensure full and proper notice of permit requirements and conditions affecting the use of the subject property.

**Requirement:** Unless otherwise required by the Planning Director, the Permittee shall notify, in writing, the Property Owner(s) of record, contractors, and all other parties

and vendors regularly dealing with the daily operation of the proposed activities, of the pertinent conditions of this CUP.

**Documentation:** The Permittee shall maintain a current set of CUP conditions and exhibits at the project site.

**Timing:** Prior to issuance of a Zoning Clearance, the documentation of notification shall be provided. Evidence of ongoing notification shall be maintained as a public record by the Permittee for the life of the permit.

**Monitoring and Reporting:** The Planning Division has the authority to conduct periodic site inspections to ensure ongoing compliance with this condition consistent with the requirements of § 8114-3 of the *Ventura County Non-Coastal Zoning Ordinance*.

## 7. <u>Recordation of Notice of Land Use Entitlement</u>

**Purpose:** To ensure compliance with applicable permit conditions and regulations pursuant to § 8111-8.3 of the *Ventura County Non-Coastal Zoning Ordinance*.

**Requirement:** The Permittee and Property Owner of record shall sign, have notarized, and record with the Office of the County Recorder, a "Notice of Land Use Entitlement" form furnished by the Planning Division, for the tax assessor's parcel that is subject to this CUP. The notice shall describe the responsibilities of the Property Owner and Permittee for compliance with all applicable permit conditions and regulations.

**Documentation:** The Permittee shall provide to the Planning Division a copy of the recorded "Notice of Land Use Entitlement".

**Timing:** Prior to the issuance of a Zoning Clearance for use inauguration, the "Notice of Land Use Entitlement" shall be recorded.

**Monitoring and Reporting:** The Permittee shall return a copy of the recorded "Notice of Land Use Entitlement" form to Planning Division staff for inclusion in the project file.

## 8. Financial Responsibility for Compliance Monitoring and Enforcement

a. <u>Cost Responsibilities</u>: The Permittee shall bear the full costs of all County staff time, materials, and County-retained consultants associated with condition compliance review and monitoring, other permit monitoring programs, and enforcement activities, actions, and processes conducted pursuant to the *Ventura County Non-Coastal Zoning Ordinance* (§ 8114-3) related to this CUP. Such condition compliance review, monitoring and enforcement activities may include (but are not limited to): periodic site inspections; preparation, review,

and approval of studies and reports; review of permit conditions and related records; enforcement hearings and processes; drafting and implementing compliance agreements; and attending to the modification, suspension, or revocation of permits. Costs will be billed at the rates set forth in the Planning Division or other applicable County Fee Schedule, and at the contract rates of County-retained consultants, in effect at the time the costs are incurred.

- b. <u>Establishment of Revolving Compliance Accounts</u>: Within 10 calendar days of the effective date of the decision on this CUP, the Permittee, or the Permittee's successors-in-interest, shall submit the following deposit and reimbursement agreement to the Planning Director:
  - (1) A payment of \$500.00 for deposit into a revolving condition compliance and enforcement account to be used by the Planning Division to cover costs associated with condition compliance review, monitoring, and enforcement activities described in Condition 8a (above), and any dulyimposed civil administrative penalties regarding this. The Permittee shall replenish such account to the above-stated amount within 10 calendar days after receiving notice of the requirement to do so from the Resource Management Agency.
  - (2) An executed reimbursement agreement, in a form provided by the Planning Division, obligating the Permittee to pay all condition compliance review, monitoring, and enforcement costs, and any civil administrative penalties, subject to the Permittee's right to challenge all such charges and penalties prior to payment.
- c. <u>Billing Process</u>: The Permittee shall pay all Planning Division invoices within 30 days of receipt thereof. Failure to pay an invoice shall subject the Permittee to late fees and charges set forth in the Planning Division Fee Schedule, and shall be grounds for suspension, modification, or revocation of this CUP. The Permittee shall have the right to challenge any charge prior to payment.

## 9. Defense and Indemnity

a. The Permittee shall defend, at the Permittee's sole expense with legal counsel acceptable to the County, against any and all claims, actions, or proceedings against the County, any other public agency with a governing body consisting of the members of the County Board of Supervisors, or any of their respective board members, officials, employees and agents (collectively, "Indemnified Parties") arising out of or in any way related to the County's issuance, administration, or enforcement of this CUP. The County shall promptly notify the Permittee of any such claim, action or proceeding and shall cooperate fully in the defense.

- b. The Permittee shall also indemnify and hold harmless the Indemnified Parties from and against any and all losses, damages, awards, fines, expenses, penalties, judgments, settlements, or liabilities of whatever nature, including but not limited to court costs and attorney fees (collectively, "Liabilities"), arising out of or in any way related to any claim, action or proceeding subject to subpart (a) above, regardless of how a court apportions any such Liabilities as between the Permittee, the County, and/or third parties.
- c. Except with respect to claims, actions, proceedings, and Liabilities resulting from an Indemnified Party's sole active negligence or intentional misconduct, the Permittee shall also indemnify, defend (at Permittee's sole expense with legal counsel acceptable to County), and hold harmless the Indemnified Parties from and against any and all claims, actions, proceedings, and Liabilities arising out of, or in any way related to, the construction, maintenance, land use, or operations conducted pursuant to this CUP, regardless of how a court apportions any such Liabilities as between the Permittee, the County, and/or third parties. The County shall promptly notify the Permittee of any such claim, action, or proceeding and shall cooperate fully in the defense.
- d. Neither the issuance of this CUP, nor compliance with the conditions hereof, shall relieve the Permittee from any responsibility otherwise imposed by law for damage to persons or property; nor shall the issuance of this CUP serve to impose any liability upon the Indemnified Parties for injury or damage to persons or property.

## 10. Invalidation of Condition(s)

If any of the conditions or limitations of this CUP are held to be invalid in whole or in part by a court of competent jurisdiction, that holding shall not invalidate any of the remaining CUP conditions or limitations. In the event that any condition imposing a fee, exaction, dedication, or other mitigation measure is challenged by the Permittee in an action filed in a court of competent jurisdiction, or threatened to be filed therein, the Permittee shall be required to fully comply with this CUP, including without limitation, by remitting the fee, exaction, dedication, and/or by otherwise performing all mitigation measures being challenged. This CUP shall continue in full force unless, until, and only to the extent invalidated by a final, binding judgment issued in such action.

If a court of competent jurisdiction invalidates any condition in whole or in part, and the invalidation would change the findings, and/or the mitigation measures associated with the approval of this CUP, at the discretion of the Planning Director, the Planning Director may review the project and impose substitute feasible conditions/mitigation measures to adequately address the subject matter of the invalidated condition. The Planning Director shall make the determination of adequacy. If the Planning Director cannot identify substitute, feasible conditions/mitigation measures to replace the invalidated condition and cannot identify overriding considerations for any significant impacts that are not mitigated to a level of insignificance as a result of the invalidation of the condition, then this CUP may be revoked.

## 11. Consultant Review and Contracting

The County and all other County permitting agencies for the Project have the option of referring any and all special studies that these conditions may require to an independent and qualified consultant for review and evaluation of issues beyond the expertise or resources of County staff.

Prior to the County engaging any independent consultants or contractors pursuant to the conditions of this CUP, the County shall confer in writing with the Permittee regarding the necessary work to be contracted, as well as the estimated costs of such work. Whenever feasible, the County will use the lowest responsible bidder or proposer. Any decisions made by County staff in reliance on consultant or contractor work may be appealed pursuant to the appeal procedures contained in the Ventura County Zoning Ordinance Code then in effect.

The Permittee may hire private consultants to conduct work required by the County, but only if the consultant and the consultant's proposed scope-of-work are first reviewed and approved by the County. The County retains the right to hire its own consultants to evaluate any work that the Permittee or a contractor of the Permittee undertakes. In such cases, the hiring of the consultant will be at the Permittee's expense.

## 12. Relationship of CUP Conditions, Laws and Other Permits

The Permittee shall implement the Project in compliance with all applicable requirements and enactments of federal, state, and local authorities. In the event of conflict between various requirements, the more restrictive requirements shall apply. In the event the Planning Director determines that any CUP condition contained herein is in conflict with any other CUP condition contained herein, when principles of law do not provide to the contrary, the CUP condition most protective of public health and safety and environmental resources shall prevail to the extent feasible.

No condition of this CUP shall be interpreted as permitting or requiring any violation of law, lawful rules, or regulations, or orders of an authorized governmental agency. Neither the approval of this CUP, nor compliance with the conditions of this CUP, shall relieve the Permittee from any responsibility otherwise imposed by law for damage to persons or property.

The Permittee shall obtain/maintain a business tax certificate for the operation of the wireless communications facility. The certificate shall be prominently displayed at the Permittees' facility's business office for the life of the permit.

## 13. Site Maintenance

**Purpose:** To ensure that the Project site is maintained in a neat and orderly manner so as not to create any hazardous or unsightly conditions which are visible from outside of the Project site.

**Requirement:** The Permittee shall maintain the Project site in a neat and orderly manner, and in compliance with the Project description set forth in Condition of Approval No. 1. Only equipment and/or materials which the Planning Director determines to substantially comply with the Project description and approved site uses shall be stored on the site during the life of this permit.

**Documentation:** The Permittee shall maintain the Project site in compliance with Condition of Approval No. 1 and the approved plans for the Project.

**Timing:** The Permittee shall maintain the Project site in a neat and orderly manner and in compliance with Condition of Approval No. 1 throughout the life of the Project.

**Monitoring and Reporting:** The County Building Inspector, Public Works Agency Grading Inspector, Fire Marshall, and/or Planning Division staff has the authority to conduct periodic site inspections to ensure the Permittee's ongoing compliance with this condition consistent with the requirements of § 8114-3 of the *Ventura County Non-Coastal Zoning Ordinance*.

### 14. Contact Person

**Purpose:** To facilitate the resolution of any complaints involving the facility or its operations under this CUP.

**Requirement:** In order to facilitate the resolution of complaints, a contact person that represents the Permittee shall be designated. The designated contact person shall be available, via telecommunication, 24 hours a day.

**Documentation:** The Permittee shall provide the Planning Director with the contact information (e.g., name and/or position title, address, business and cell phone numbers, and email addresses) of the Permittee's field agent who receives all orders, notices, and communications regarding matters of condition and code compliance at the CUP site.

**Timing:** Prior to the issuance of a Zoning Clearance for use inauguration, the Permittee shall provide the Planning Division the contact information of the Permittee's agent(s) for the project file.

**Monitoring and Reporting:** The Planning Division shall maintain the contact information provided by the Permittee in the respective project file. If the address or phone number of the Permittee's agent(s) should change, or the responsibility is assigned to another person, the Permittee shall provide the Planning Division with the

new information in writing within three calendar days of the change. The Planning Division has the authority to periodically confirm the contact information consistent with the requirements of § 8114-3 of the *Ventura County Non-Coastal Zoning Ordinance.* 

## 15. Resolution of Complaints

The following process shall be used to resolve complaints related to this project:

- a. If County staff receives a written complaint about the Project, Planning Division staff may contact the Permittee's Contact Person or the Permittee to request information regarding the alleged violation.
- b. If, following a complaint investigation by County staff, a violation of Ventura County Code or a condition of this permit is confirmed, County may initiate enforcement actions pursuant to § 8114-3 of the Non-Coastal Zoning Ordinance.

## 16. <u>Reporting of Major Incidents</u>

**Purpose:** To ensure that the **Planning** Director is notified of major incidents within the CUP area.

**Requirement:** The Permittee shall immediately notify the Planning Director by telephone, email, FAX, and/or voicemail of any incidents (e.g., fires, explosions, spills, landslides, or slope failures) that could pose a hazard to life or property within the CUP area.

**Documentation:** Upon request of any County agency, the Permittee shall provide a written report of any incident that shall include, but is not limited to: a description of the facts of the incident; the corrective measures used, if any; and, the steps taken to prevent a recurrence of the incident.

**Timing:** The Permittee shall provide the written report to the requesting County agency and Planning Division within seven days of the request.

**Monitoring and Reporting:** The Planning Division maintains any documentation provided by the Permittee related to major incidents in the CUP file.

## 17. Change of Permittee and/or Property Owner

**Purpose:** To ensure that the Planning Division is properly and promptly notified of any change of property ownership or change of Permittee affecting the CUP site.

**Requirement:** The Permittee shall file, as an initial notice with the Planning Director, the name(s), address(es), telephone number(s), and email addresses of the new owner(s), lessee(s), operator(s) of the permitted uses, and the company officer(s).

Permittee shall provide the Planning Director with a final notice once the transfer of ownership and/or operational control has occurred.

**Documentation:** The initial notice must be submitted with the new Property Owner's and/or Permittee's contact information. The final notice of transfer must include the effective date and time of the transfer, and a letter signed by the new Property Owner(s), lessee(s), and/or operator(s) acknowledging and agreeing to comply with all conditions of this CUP.

**Timing:** The Permittee shall provide written notice to the Planning Director 10 calendar days prior to the change of ownership or change of Permittee. The Permittee shall provide the final notice to the Planning Director within 15 calendar days of the effective date of the transfer.

**Monitoring and Reporting:** The Planning Division shall maintain notices submitted by the Permittee in the project file and has the authority to periodically confirm the information consistent with the requirements of § 8114-3 of the *Ventura County Non-Coastal Zoning Ordinance.* 

## 18.<u>Removal of Facility for Abandonment of Use and/or Expiration of Permit</u>

**Purpose:** In compliance with § 8111-2.8 and § 8111-6.2 of the *Ventura County Non-Coastal Zoning Ordinance* and in order to ensure that the use of the subject property remains compatible with existing and potential uses of other property within the general area, the communication facility shall be removed if this CUP expires or if the facility is abandoned. The facility shall be considered to be abandoned if it has not been in use for 12 continuous months.

**Requirement:** Upon the expiration of this permit, or abandonment of the use, the Property Owner shall:

- a. notify the County that the Permittee has discontinued the use of the facility;
- b. remove the facility and all appurtenant structures; and,
- c. restore the premises to the conditions existing prior to the issuance of the permit, to the extent feasible, as determined by the Planning Director.

**Documentation:** Photos of the site after restoration is completed shall be provided to the County Planning Division.

**Timing:** The Property Owner shall complete the notification, removal, and restoration activities within 60 days of the expiration of this permit, or abandonment of the use, unless the Planning Director grants (in writing) additional time.

**Monitoring and Reporting:** The Planning Division has the authority to conduct periodic site inspections to ensure compliance with this condition consistent with the requirements of § 8114-3 of the *Ventura County Non-Coastal Zoning Ordinance*.

## 19. Future Co-location of Wireless Communication Facilities and Equipment

**Purpose:** To minimize the potential environmental impacts associated with the development of wireless communication facilities through co-location of facilities and equipment, in compliance with § 8107-45.4 of the *Ventura County Non-Coastal Zoning Ordinance*.

**Requirement:** The Permittee shall make the facility and site available to other telecommunication carriers and, in good faith, accommodate all reasonable requests for co-location in the future, subject to the following parameters:

- a. the party seeking the co-location shall be responsible for all facility modifications, environmental review, mitigation measures, associated costs, and permit processing;
- b. the Permittee shall not be not be required to compromise the operational effectiveness of its facility or place its prior approval at risk;
- c. the Permittee shall make its facilities and site available for co-location on a non-discriminatory and equitable cost basis; and,
- d. the County retains the right to verify that the use of the Permittee's facilities and site conforms to County policies.

**Documentation:** Permittee shall demonstrate to the satisfaction of the Planning Director that the wireless communications tower associated with the subject facility is engineered in a manner that can accommodate supplementary antennas to co-locate at least one additional telecommunication carrier.

**Timing:** Prior to the issuance of a Zoning Clearance for construction, the Permittee shall submit evidence to the Planning Division that the facility is engineered to accommodate the co-location of at least one additional carrier.

**Monitoring and Reporting:** Prior to the issuance of a Certificate of Occupancy, Building and Safety inspectors and Planning Division staff have the authority to inspect the facility to confirm that it is constructed as approved.

### 20. Lighting Restrictions

Any new exterior lighting shall be hooded, and no unobstructed beam of exterior light of lighting glare shall be directed over or beyond property lines or directed toward any area along any adjoining roadway.

## 21. Faux Pine Screening Trees

**Purpose:** To ensure visual aesthetic to mask the proposed facility from being prominently visible from public viewpoints, and to adhere to the landscaping requirements of the NCZO, the faux Pine tree must be surrounded by screening trees and be maintained for the term of the CUP. At least three (3) new 36-inch box sized Pine trees must be planted to surround the facility and screen the WCF from public viewpoints.

**Requirement:** The new Pine trees must be kept and maintained for the term of this CUP. If the new trees do not survive, or are removed for any reason, the permittee shall submit a landscape plan to bring the facility back into compliance with the landscape requirements of § 8175-5.20.3(r) of the Ventura County Non-Coastal Zoning Ordinance.

**Documentation:** The permittee shall submit a landscape plan, and a signed agreement between the property owner and the applicant ensuring that the trees will not be removed and will be maintained during the CUP term.

**Timing:** The landscape plan must be approved by the Planning Director prior to issuance of the Zoning Clearance for Construction. In the event that the trees do not survive, or are removed, the permittee shall submit a new landscaping plan to the Planning Division for review and approval.

**Monitoring and Reporting:** The Planning Division maintains a stamped copy of the approved plans in the Project file. The Planning Division has the authority to conduct periodic site inspections to ensure ongoing compliance with this condition consistent with the requirements of § 8114-3 of the Ventura County Non-Coastal Zoning Ordinance.

### Environmental Health Division Conditions

### 22. Hazardous Materials/Waste Management (CUPA Permit Required)

**Purpose:** To comply with the California Code of Regulations Title 22, Division 4.5, California Health and Safety Code chapter 6.95; and Ventura County Ordinance Code, and to ensure the safe storage, handling, and disposal of any potentially hazardous material and/or waste.

**Requirement:** The Permittee shall submit a Hazardous Materials Business Plan (HMBP) to the Environmental Health Division/Certified Unified Program Agency (Ventura CUPA) for storage of hazardous materials above reporting thresholds (200 cubic feet gas, 55 gallons liquid, 500 pounds solid). If hazardous wastes are generated, an EPA ID number issued by the California Department of Toxic Substances Control must be obtained and maintained in active status. Wastes

identified as "non-hazardous" may require waste determination analysis to confirm if wastes are listed hazardous wastes, exhibits a hazardous characteristic through testing, or application of general knowledge.

**Documentation:** A completed HMBP must be submitted to the Ventura CUPA electronically through the California Environmental Reporting System (CERS). Maintain all records of hazardous waste determination testing and disposal and make available for review by this Ventura CUPA staff upon request.

**Timing:** HMBP must be submitted through CERS annually, and whenever there is a change to the type, quantity, or location of the hazardous materials. EPA ID number must be renewed annually.

**Monitoring and Reporting:** Verification of hazardous materials inventory as well as ongoing compliance with requirements shall be accomplished through field inspection by Ventura CUPA staff. Additional information on the storage and handling requirements for hazardous materials and wastes may be found on the Ventura County Environmental Health Division/Certified Unified Program Agency website: https://vcrma.org/cupa

## **Public Works Agency Conditions**

## Water Quality Section

## 23. Compliance with Stormwater Development Construction Program

**Purpose:** To ensure compliance with the Los Angeles Regional Water Quality Control Board NPDES Municipal Stormwater Permit, No. CAS004002 (Permit), the proposed project will be subject to the construction requirements for surface water quality and storm water runoff, in accordance with Part 4.F., "Development Construction Program", of the Permit.

**Requirement:** The construction of the proposed project shall meet requirements contained in Part 4.F., "Development Construction Program", of the Permit through the inclusion of an effective combination of construction best management practices (BMPs) during all ground disturbing activities.

**Documentation:** The Permittee shall submit a completed and signed SW-1 form (Best Management Practices for Construction Less Than One Acre) to the Public Works Agency - County Stormwater Program (CSP) for review and approval, a template for which can be found at https://www.onestoppermits.vcrma.org/departments/stormwater-program.

**Timing:** The above listed item shall be submitted to the CSP for review and approval prior to issuance of a zoning clearance for construction.

**Monitoring and Reporting:** The CSP will review the submitted materials for consistency with the Permit. Building permit inspectors will conduct inspections during construction to ensure effective installation of the required BMPs. (CSP-3)

## Ventura County Air Pollution Control District

## 24. Construction Dust

**Purpose:** To ensure that fugitive dust and particulate matter that may result from site preparation and construction activities are minimized to the greatest extent feasible.

**Requirement:** The Permittee shall comply with the provisions of applicable VCAPCD Rules and Regulations, which include but are not limited to, Rule 50 (Opacity), Rule 51 (Nuisance), and Rule 55 (Fugitive Dust).

**Documentation:** The project applicant shall ensure compliance with the following provisions:

- 1. The area disturbed by clearing, grading, earth moving, or excavation operations shall be minimized to prevent excessive amounts of dust;
- Pre-grading/excavation activities shall include watering the area to be graded or excavated before commencement of grading or excavation operations. Application of water should penetrate sufficiently to minimize fugitive dust during grading activities;
- 3. All trucks shall cover their loads as required by California Vehicle Code §23114.
- 4. Fugitive dust throughout the construction site shall be controlled by the use of a watering truck or equivalent means (except during and immediately after rainfall). Water shall be applied to all unpaved roads, unpaved parking areas or staging areas, and active portions of the construction site. Environmentally-safe dust control agents may be used in lieu of watering.
- 5. Graded and/or excavated inactive areas of the construction site shall be monitored at least weekly for dust stabilization.
- 6. Signs shall be posted onsite limiting traffic to 15 miles per hour or less.
- 7. All clearing, grading, earth moving, or excavation activities shall cease during periods of high winds (i.e., wind speed sufficient to cause fugitive dust to be a nuisance or hazard to adjacent properties). During periods of high winds, all

clearing, grading, earth moving, and excavation operations shall be curtailed to the degree necessary to prevent fugitive dust created by onsite activities and operations from being a nuisance or hazard, either offsite or onsite.

**Timing:** Throughout the construction phases of the project.

**Reporting and Monitoring:** Dust control is a standard condition on all Grading Permits issued by Publics Works Agency and grading inspector shall perform periodic site inspections throughout the grading period. Monitoring and Enforcement of dust-related provisions for grading operation shall also be conducted by APCD staff on a complaint-driven basis.

## 25. <u>Complaint-Driven for Pollutants</u>

**Purpose:** To ensure that discharge of air contaminants that may result from site construction or operations are minimized to the greatest extent feasible.

**Requirement:** Construction and operation shall be operated in accordance with the Rules and Regulations of the Ventura County Air Pollution Control District, with emphasis on Rule 51, Nuisance, as described below.

A person shall not discharge from any source whatsoever such quantities of air contaminants or other material which cause injury, detriment, nuisance or annoyance to any considerable number of persons or to the public or which endangers the comfort, repose, health or safety of any such persons or the public or which cause or have a natural tendency to cause injury or damage to business or property.

**Documentation:** There is no documentation required for this condition.

**Timing:** Throughout the period of the construction and CUP.

**Monitoring and Reporting:** Monitoring and Enforcement of the Nuisance Rule shall be conducted by APCD staff during compliance inspections and on a complaint-driven basis.

## 26. Permits Required for Emergency Generator

**Purpose:** To ensure that project operations, such as standby generators, shall be conducted in compliance with all applicable VCAPCD Rules and Regulations, in particular Rule 10, (Permits Required), for certain types of new and modified equipment and operations that require APCD permits prior to installation.

**Requirement:** The Permittee shall obtain an Authority to Construct prior to installation and a Permit to Operate prior to operation. All APCD Permitting requirements shall be satisfied prior to any operations commencing onsite. To contact APCD Permitting, please contact the Engineering Division at 805-303-3688 or by email at engineering@vcapcd.org. **Documentation:** An approved Authority to Construct and an approved Permit to Operate from APCD.

**Timing:** The Permittee shall submit the appropriate applications and supporting documentation to APCD for review and approval prior to beginning construction or installation or prior to beginning operation. The Permittee shall provide the Planning Division these APCD permits, or written confirmation from APCD that the permits are not needed, prior to the issuance of a Zoning Clearance for use inauguration and/or installation.

**Monitoring and Reporting:** A copy of both the approved Authority to Construct and a Permit to Operate shall be maintained as part of the project file. Ongoing compliance with the requirements of the Permit to Operate shall be accomplished through field inspection by APCD inspectors.

## Ventura County Fire Protection District

### 27. Fire Code Permits

**Requirement:** Applicant and/or tenant shall obtain all applicable International Fire Code (IFC) permits prior to occupancy or use of any system or item requiring an IFC permit.

### Other Conditions

### 28. Diesel Fuel Tank Area

**Purpose:** In accordance with the Ventura County General Plan Goals, Policies, and Programs Policies WR-2.1, WR-2.2, WR-2.3, WR-4.5, Diesel Fuel Tank Area is required.

**Requirement:** The Diesel Fuel Tank Area shall be constructed with a covered (roof or canopy), concrete pad with berm designed to prevent runoff and to collect all spilled liquids into a sump for legal disposal off site. The concrete pad shall be underlain by a cemented and lapped 80-mil HDPE liner turned up on the edges to prevent leakage.

**Documentation:** A copy of the approved Diesel Fuel Tank Area site plan.

**Timing:** Prior to the Issuance of a Zoning Clearance for use inauguration, the Permittee shall submit a Diesel Fuel Tank Area site plan to the WPD for review and approval.

**Monitoring and Reporting:** A copy of the approved Diesel Fuel Tank Area site plan will be maintained in the case file. The Permittee shall allow the WPD to inspect the Diesel Fuel Tank Area upon request. (GWQ-4).

## 29. Water Sharing Agreement

**Purpose:** To ensure new development has available water resources in accordance with the Ventura County General Plan Goals, Policies, and Programs Policies WR-1.1, WR-1.6, and WR-1.11 and the Piru Area Plan Policy P-68.1.

**Requirement:** The project proponent shall confirm a water supply for the project by obtaining documentation from the indicated water provider.

**Documentation:** Valid documentation from the water provider.

**Timing:** The Permittee shall provide documentation prior to the issuance of a Zoning Clearance for use inauguration.

**Monitoring and Reporting:** A copy of the documentation will be maintained in the case file.

# **AERIAL MAP**



COPYRIGHT: GOOGLE MAPS, 2022

## **EXISTING**



VERIZON PANEL ANTENNAS AND MICROWAVE DISH MOUNTED ON NEW ANTHEM **TELECOM 60'H MONOPINE** T-MOBILE PANEL ANTENNAS (3) NEW LIVE PINE TREES -MOUNTED ON NEW ANTHEM TELECOM 60'H MONOPINE







**PROPOSED** 

HOWEE SV13673A 357 MAIN STREE PIRU, CA 93040



	VIEW	SHEET
T	А	1/3

## **AERIAL MAP**



COPYRIGHT: GOOGLE MAPS, 2022

## **EXISTING**



**PROPOSED** 

**VERIZON PANEL ANTENNAS** AND MICROWAVE DISH MOUNTED ON NEW ANTHEM **TELECOM 60'H MONOPINE-**

VERIZON EQUIPMENT **CABINETS AND GENERATOR** INSIDE NEW ANTHEM CHAIN LINK FENCE ENCLOSURE





verizon ··· T··Mobile·

HOWEE SV13673A **357 MAIN STREE** PIRU, CA 93040

#### T-MOBILE PANEL ANTENNAS AND MICROWAVE DISH MOUNTED ON NEW ANTHEM **TELECOM 60'H MONOPINE**

#### FUTURE CARRIER ANTENNAS

(3) NEW LIVE PINE TREES

T-MOBILE EQUIPMENT **CABINETS AND GENERATOR INSIDE NEW ANTHEM CHAIN** LINK FENCE ENCLOSURE

	VIEW	SHEET
ET )	В	2/3

# **AERIAL MAP**



COPYRIGHT: GOOGLE MAPS, 2022

# **EXISTING**



PROPOSED







verizon ··· T··Mobile·

HOWEE SV13673A 357 MAIN STREET PIRU, CA 93040

T-MOBILE PANEL ANTENNAS AND MICROWAVE DISH MOUNTED ON NEW ANTHEM TELECOM 60'H MONOPINE
— (3) NEW LIVE PINE TREES
(3) New Live Fine TREES

	VIEW	SHEET
г	С	3/3