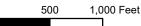




County of Ventura
Resource Management Agency
GIS Development & Mapping Services
Map created on 09-21-2022
Source: Moorpark U.S.G.S.
7.5 Minutes Quadrangle
Contour Interval = 20 ft

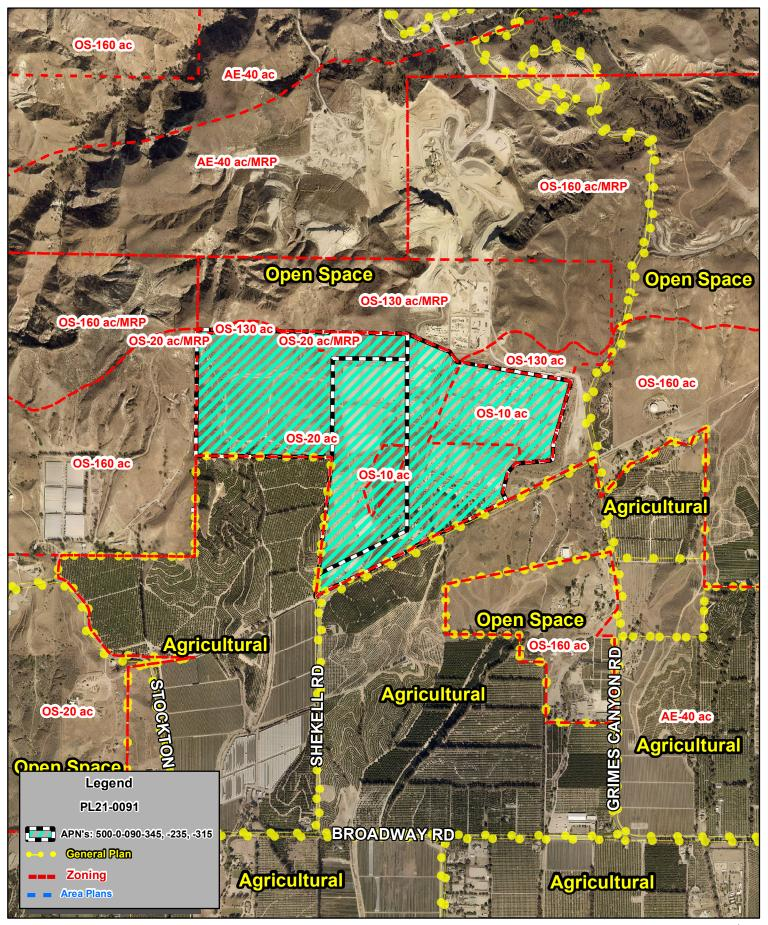


County of Ventura
Planning Director Hearing
PL21-0091
Topo Map



Disclaimer: This Map was created by the Ventura County Resource Management Agency, Mapping Services - GIS which is designed and operated solely for the convenience of the County and related public agencies. The County does no twarrant the accuracy of this mapand no decision involving a risk of economic loss or physical injury should be made in reliance thereon.







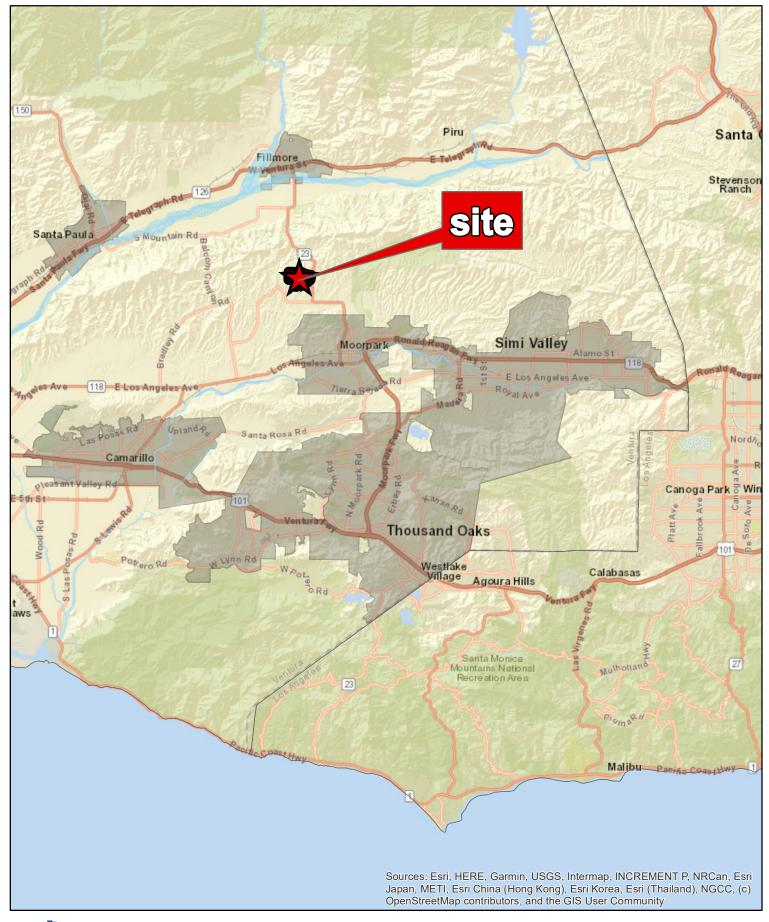


County of Ventura
Planning Director Hearing
PL21-0091
General Plan & Zoning Map



Disclaimer: This Map was created by the Ventura County Resourc Management Agency, Mapping Services - GIS which is designed and operated solely for the convenience of the County and related public agencies. The County does no twarrant the accuracy of this mapand no decision involving a risk of economic loss or physical injury should be made in reliance thereon.







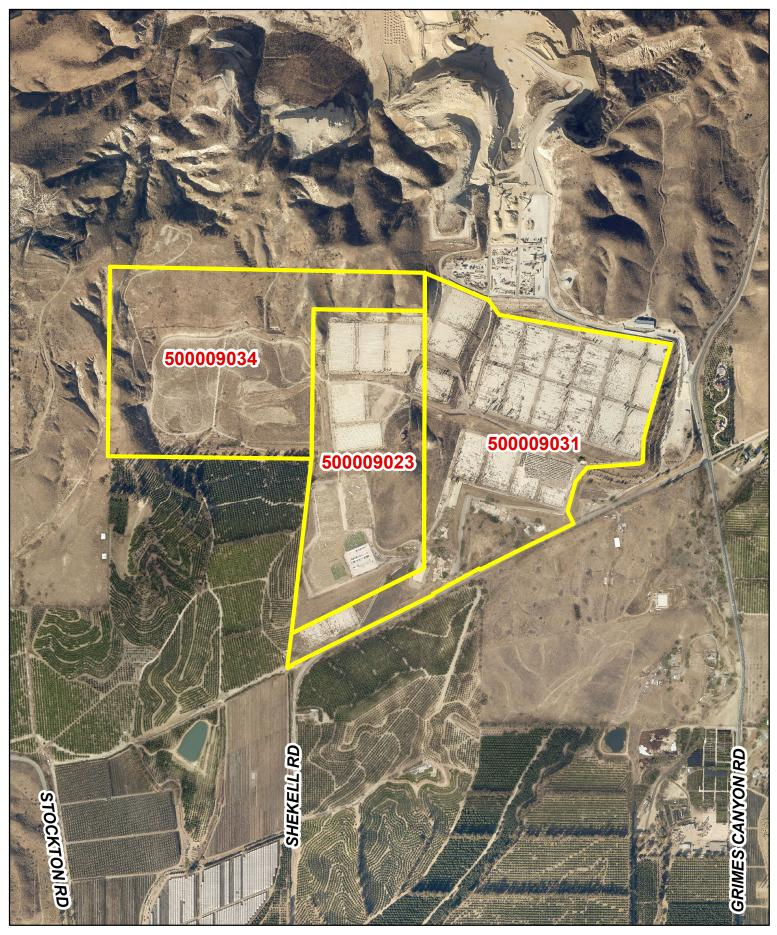


County of Ventura
Planning Director Hearing
PL21-0091
Location Map



Disclaimer: This Map was created by the Ventura County Resourcd Management Agency, Mapping Services - GIS which is designed and operated solely for the convenience of the County and related public agencies. The County does no twarrant the accuracy of this map and no decision involving a risk of economic loss or physical injury should be made in reliance thereon.









County of Ventura
Planning Director Hearing
PL21-0091

Aerial Photography



Disclaimer: This Map was created by the Ventura County Resourc Management Agency, Mapping Services - GIS which is designed and operated solely for the convenience of the County and related public agencies. The County does no twarrant the accuracy of this mapand no decision involving a risk of economic loss or physical