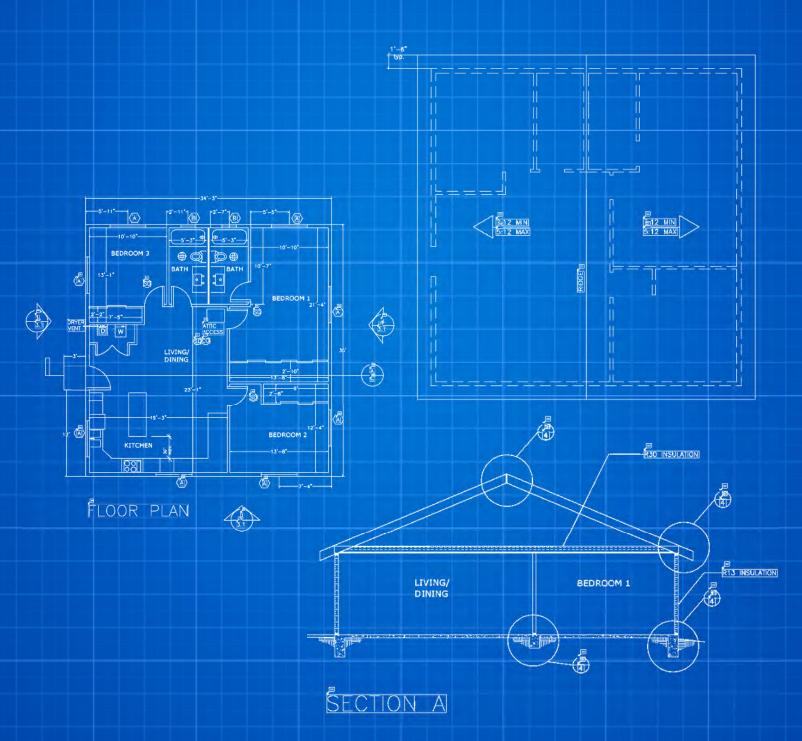
Ventura County General Plan 2018 Annual Report



Submitted to the Ventura County Board of Supervisors March 19, 2019



Prepared by the Ventura County Planning Division Long Range Planning Section



EXHIBIT 1

COUNTY OF VENTURA GENERAL PLAN 2018 ANNUAL PROGRESS REPORT

Each year the County of Ventura (County) publishes an Annual Progress Report on the status of its General Plan that provides an overview of actions taken to implement the General Plan and to meet regional housing needs, as required by California Government Code section 65400(a)(2). The County's Housing Element was certified by the California Department of Housing and Community Development (HCD) in December 2013, after demonstrating adequate sites to build enough new housing to meet projected population growth to 2021. The purpose of this Annual Progress Report is to summarize building activity and efforts to facilitate affordable housing completed in the previous calendar year.

Pursuant to state law, this report must be submitted to the State Office of Planning and Research (OPR) and to HCD in the spring of each year. The Annual Progress Report includes the following elements:

- A. An overview of the County General Plan status and consistency with State General Plan Guidelines:
- B. A review of the County's progress in meeting the regional housing needs objectives, including a summary of local efforts toward assistance, rehabilitation and preservation of housing;
- C. A summary of General Plan Housing Element programs and their implementation status; and,
- D. A summary of recently completed and active General Plan and Zoning Ordinance amendments.

In 2017, the California legislature passed 15 housing reform bills with the intent to kickstart housing production in the state. Two of these bills, AB 879 and SB 35, imposed new reporting requirements for the Annual Progress Report. The 2018 Annual Progress Report incorporates these changes. To maintain consistency with the new HCD reporting guidelines for the entire Housing Element cycle, Planning staff revisited the building activity reported previously to HCD for the 2014 to 2017 calendar years. Previously, the County reported to HCD only the number of housing units that were constructed and occupied. The new HCD guidelines require jurisdictions to report on building permits issued, certificates of occupancy issued, and planning permits issued. Furthermore, the new guidelines align the count of dwelling units for RHNA purposes with the number of building permits issued rather than homes constructed. As explained below, this resulted in an increase of 138 dwelling units counted during the first half of the 8-year Housing Element cycle, which is reflected in the tables and charts below. These numbers were resubmitted and accepted by HCD staff in February 2019.

A. Overview of General Plan Status and Consistency with State General Plan Guidelines

Government Code section 65400 requires jurisdictions to include the degree to which the approved General Plan complies with the State General Plan Guidelines (Guidelines) in the Annual Progress Report. Planning Division staff reviewed the Guidelines and determined that the County's General Plan meets the mandatory requirements described therein.

The Guidelines provide an authoritative interpretation of state statutes and case law as they relate to planning. In addition, the Guidelines outline the general framework for preparation and revision of a General Plan, Attorney General Opinions, and the relationship of the General Plan to State California Environmental Quality Act (CEQA) requirements. Finally, the Guidelines describe elements that are mandatory for all General Plans (e.g., Housing Element, Land Use Element, Circulation Element, etc.). In general, however, the Guidelines are advisory rather than prescriptive, thus preserving opportunities for local jurisdictions to address contemporary planning topics in a locally appropriate manner.

The County is currently working on a comprehensive update to its General Plan. The current General Plan has a planning horizon of 2020. The General Plan Update is proposed to include three additional elements with policies and programs related to agricultural resources, economic development, and water. State mandated topics such as complete streets, environmental justice and a climate action plan will also be covered in the new document. The updated General Plan will have a planning horizon of 2040 and will help shape the next 20 years of growth in unincorporated areas.

Additional information on the status of the County's General Plan, as well as its implementing ordinances, is provided in the following sections of this report: (1) Section D includes a description of recently completed and active amendments to the General Plan or its implementing ordinances; (2) Attachment 1 details the way in which the uniquely structured Ventura County General Plan integrates the mandatory elements into various chapters and appendices; and, (3) Attachment 2 lists adoption dates of the most recent revisions to various chapters of the General Plan and its associated Area Plans.

In addition to the General Plan, the Planning Division maintains 10 Area Plans that incorporate community-specific goals and policies. As shown in Attachment 2, dates for the most recent comprehensive updates to the County's Area Plans range from 1988 to 2015.

B. Review of Ventura County's Progress in Meeting the Regional Housing Need Allocation (RHNA) Objectives

Housing Objectives

Every eight years by law, future housing needs are determined for each region of the state based on growth over a specified period of time (projection period) through the RHNA process. The RHNA process uses projected population growth to determine housing and affordability needs relative to household incomes and provides estimates

of how many new units are needed to meet those needs. Regional governments, such as the Southern California Association of Governments (SCAG), distribute this regional housing need to local governments who must develop a plan (Housing Element) to accommodate the additional housing growth.

Ventura County completed a General Plan Housing Element in October 2013 to accommodate projected growth. This Housing Element was certified by HCD in December 2013, making the County compliant with state Housing Element requirements. The County is not required to build the dwelling units assigned through the RHNA process. Rather, each jurisdiction is required to plan for growth by zoning available land to accommodate projected housing development and to adopt housing programs that promote and facilitate housing construction at all affordability levels. As such, the County's Housing Element articulates a variety of existing or planned programs that support the development of housing affordable to lower and moderate-income households.

This Annual Progress Report provides HCD with an update on building activity during the Housing Element cycle and progress made to implement approved Housing Element programs. This year's Annual Progress Report includes housing data for the 2018 calendar year, the fifth year in the current eight-year Housing Element cycle. It also includes the status of adopted Housing Element programs.

County of Ventura's Progress in Meeting Housing Need

A summary of development activity by affordability category is provided in Table 1, below, as compared against the RHNA targets for the 2014-2021 Housing Element cycle. A total of 1,015 dwelling units were allocated to the County of Ventura. In the fifth year of the cycle (2018), 112 units were issued building permits. Fifty-four (48%) of the units issued building permits in 2018 met the criteria for placement in the lower-income household categories while the remaining dwelling units (59%) were categorized as dwellings affordable only to moderate or upper-income households.

Table 1
RHNA Targets by Income Category
(2014-2021 Housing Element Cycle)

		:80% of median) (F ss than \$6,400/mo.	Moderate	Upper		
	Extremely-Low Income (<30% of median income/up to \$2,400/mo.)	Very Low Income (30- 50% of median income/\$2,400- \$4,000/mo.)	Low Income (50-80% of median income/ \$4,000- \$6,400/mo.)	Income (80- 120% of median/ \$6,400- \$9,600/mo.)	Income (>120% of median/over \$9,600/mo.)	Total
2014-2021 Assigned RHNA Target	123	123	168	189	412	1,015
2014 - 2018 No. of Building Permits Issued	28	46	113	66	229	482
(percentage of RHNA target met)	(23%)	(37%)	(67%)	(35%)	(56%)	(47%)
Remaining Housing Need	95	77	55	123	183	533

Although current state law does not require the County to build the dwelling units assigned, recently-passed state laws have sought to encourage local jurisdictions to meet their RHNA targets. Notably Senate Bill 35 (SB 35), which went into effect on January 1, 2018. A jurisdiction is subject to SB 35 requirements if the number of dwelling units it issued building permits for is less than its RHNA share by income category for that reporting period. In February 2018, HCD released its list of jurisdictions which did not make sufficient progress towards meeting their RHNA share using data reported from 2014-2016. Ninety-seven percent of all cities and counties were identified as not having enough new housing construction to meet their RHNA targets. Over the first three years of the current eight-year Housing Element cycle, less than 3/8ths, or about 40% of the unincorporated County's required new housing was constructed for both the above-moderate and lower-income categories. The County is therefore subject to the requirements of SB 35.

SB 35 requires the County to create a streamlined, ministerial approval process for multifamily housing developments with at least 10% affordable units when they are proposed in residentially-zoned, urbanized areas, as defined by the U.S. Census Bureau. However, there are broad screening criteria that limit the applicability of SB 35. Among other site limitations, qualifying projects must be located in an infill context. Projects may not be located in the coastal zone, on important farmland, in high fire hazard areas, in the 100-year floodplain or within a variety of environmentally sensitive areas. When all of these factors are applied to exclude sites, a GIS analysis performed showed only two eligible sites remaining in the unincorporated county, both of which are located in the Saticoy community.

New Reporting Methodology for Building Activity

As discussed above, new state laws changed the reporting requirements for the Annual Progress Report by mandating the use of building permits issued to measure progress in meeting RHNA goals. These revisions resulted in an increase of 138 dwelling units during the first half of the eight-year Housing Element cycle. (Last year, the 2017 calendar year Annual Progress Report reflected a total of 232 units constructed and occupied in the first four years of the Housing Element cycle.) This increase is due in part to a 65-unit farmworker housing complex constructed by Limoneira Company on their ranch in 2014. These manufactured homes were never reported in previous Annual Progress Reports because HCD assumed regulatory authority for construction of the units since they were employee housing. Due to their location in the unincorporated area, the County is entitled to RHNA credit for the dwelling units, although the County Building & Safety Division did not issue the building permits. Additionally, it was discovered when comprehensively reviewing housing data in the County's permitting database that some dwelling units had been undercounted over the past four years due to report filtering errors. These reporting errors have now been corrected to avoid future undercounting.

Even with the additional 138 dwelling units, the County is not keeping pace with RHNA targets. Table 2, below, shows the total number of building permits issued within the unincorporated area by dwelling unit type in the first 5 years of the current Housing Element cycle (2014-2021).

Table 2
Building Permits Issued by Dwelling Unit Type

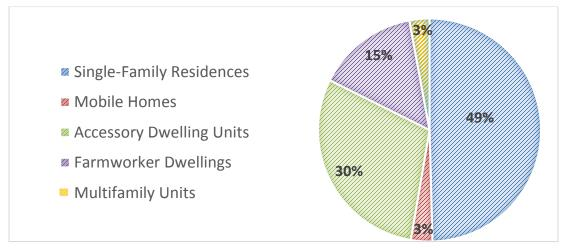
Dwelling Unit Type	2014	2015	2016	2017	2018	Total
Single-Family Conventional Dwellings	58	49	40	46	46	239
Single-Family Mobile Homes	2	6	5	0	2	15
Accessory Dwelling Units	21	20	18	35	49	143
Farmworker Dwelling Units	66¹	4	0	0	1	71
Multifamily Units	0	0	0	0	14	14
TOTAL	147	79	63	81	112	482

¹ 65 of the 66 farmworker dwelling units in 2014 were part of the Limoneira Company farmworker housing complex project.

More growth is anticipated in 2019-2021 that will boost the County's housing numbers. Currently, 175 residential units are in the housing pipeline in the community of Piru, including 62 single-family units, four duplex units, 18 triplex units and six condominium lots. It's expected that 70 of these units in the Jensen subdivision will be issued building permits in the next 1-2 years (46 single-family homes and 24 multifamily triplex units), with the remaining units to follow. Additionally, a new housing development in University Glen adjacent to the California State University Channel Islands campus expects to begin construction in 2019 and is scheduled to be completed in 2021. This project will provide for-sale and rental housing options to faculty and students, but also to seniors and members of the community. Specifically, the approved 600-unit housing project will be a hybrid community consisting of 120 for-sale residences, 310 apartments and 170 age-restricted/income-based apartments.

On average, almost half of the building permits issued in the unincorporated County during the past five years were for conventional, single-family units, as shown in Figure 1, below. Following single-family homes, accessory dwelling units were the most frequent dwelling unit type constructed, comprising 30% of the units built in the current cycle. Permitting activity for accessory dwelling units has more than doubled since state law revisions in 2017 led to Board approved revisions to the development standards for these units in February 2018. The new ordinance made it easier to obtain permits for accessory dwelling units by lowering the minimum lot size requirements, reducing parking requirements, and creating an expedited process for converting existing permitted space (e.g., in a garage or detached accessory structure) into an accessory dwelling unit. This helps the County with meeting RHNA targets, because HCD approved assigning 60% of these units to the lower income categories after the Planning Division completed a survey of property owners who constructed accessory dwelling units. 2014 saw an increase in farmworker housing development when 65 building permits were issued for the Limoneira farmworker housing complex project in Santa Paula.

Figure 1 2014-2018 Development Activity in the County by Dwelling Unit Type



Building Permit Activity and Affordability in 2018

A review of building activity in 2018 reveals that construction occurred throughout the County. As represented in Figure 2 below, of the 112 building permits issued within the unincorporated County in 2018, approximately 24% were in the Ojai Valley, 21% in Piru, 18% near Thousand Oaks, and the remaining 37% were scattered throughout the unincorporated County. Additionally, in 2018 141 units received planning permit approvals and 43 dwelling units were constructed and occupied.

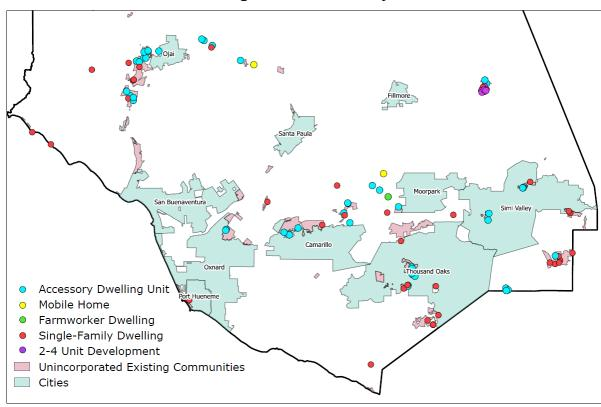


Figure 2 2018 Building Permits Issued by Location

To determine the affordability of housing units, both household income and the cost of the new housing units must be determined. First, gross income by affordability is calculated based on annual median income for a family of four. According to the U.S. Department of Housing and Urban Development (HUD), the median family income in Ventura County in 2018 was \$96,000. Utilizing the County median income, the monthly gross income for the four income categories was calculated as shown in Table 3, below.

Table 3
Estimated 2018 Income and Maximum Affordable For-Sale Unit Cost

Income Category	Estimated 2018 Monthly Gross Income for Family of Four	Maximum Monthly Affordable Housing Payment	Maximum Affordable For-Sale Unit Cost
Extremely Low (< 30% of median)	Up to \$2,400	Up to \$720	Up to \$176,795
Very Low (>30% - <50% of median)	\$2,400 to \$4,000	\$720 to \$1,200	\$176,795 to \$294,658
Low (>50% - <80% of median)	\$4,000 to \$6,400	\$1,200 to \$1,920	\$294,658 to \$471,453
Moderate (>80% - <120% of median)	\$6,400 to \$9,600	\$1,920 to \$2,880	\$471,453 to \$707,179
Upper (>120% of median)	Over \$9,600	Over \$2,880	Over \$707,179

Estimates of the ability of households to pay for housing, based on 2018 income categories, are also shown in Table 3 above. The maximum affordable monthly housing payment assumes that no more than 30 percent of a household's gross income is devoted to rent or home loan payments. Maximum affordable unit cost is the maximum cost of a for-sale residential unit, based on current interest rates. This assumes a 20 percent down payment and a fixed 4.54 percent Annual Percentage Rate (APR) for a 30-year loan period¹. Using the maximum monthly affordable housing payment (i.e., 30 percent of the household's gross income), the maximum affordable for-sale unit cost is calculated as shown in the last column of Table 3.²

As shown in Table 4, below, an average of 127 residential building permits would need to be issued annually within unincorporated Ventura County at various income levels to meet the RHNA targets (assuming equal year-to-year housing production).

¹ APR from www.freddiemac.com/pmms, average of weekly data over 2018.

² Note: The methodology for calculating maximum affordable for-sale unit cost for the five household income categories was revised for the 2017 Annual Report. The revised methodology uses formulas commonly used in calculating mortgage payments and its results are consistent with those of calculators available from several reputable lending websites.

Table 4
2014-2021 RHNA Targets for Unincorporated Ventura County
by Income Category

Income Category	RHNA Target	Annual Housing Need
Extremely Low (<30% median)	123	15
Very Low (>30%-<50% median)	123	15
Low (>50%-<80% median)	168	21
Moderate (>80%-<120% median)	189	24
Upper (>120% median)	412	52
Total Dwelling Units	1,015	127

While the County has the development capacity (based on land use and zoning) to accommodate its RHNA, actual housing activity in 2018 (112 units) made up only 88% of the annual RHNA target of 127 units. Figure 3, below, breaks down the theoretical need even further by providing a graph that compares the cumulative housing need by affordability level (distributing the 127 annual dwelling units by household affordability category) to the number of actual building permits issued 2014 through 2018.

Figure 3
Housing Need vs. Building Permits Issued 2014-2018
(2014-2021 Housing Element Cycle)

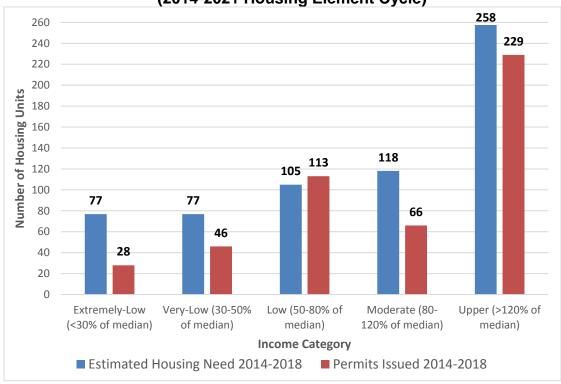


Figure 3 shows that permitting activity is not keeping pace with projected housing need for most of the household income groups. More specifically, 36% of the 2014-2018 RHNA share was met for the extremely low-income category, 59% for the very low-income category, 109% for the low-income category, 56% for the moderate-income category, and 113% for the upper income category. Generally, there are many potential explanations for the gap between projected need and the amount of housing permitted —including lack of demand due to higher housing prices, ongoing fiscal uncertainty for area families, and the lack of grant funding available to affordable housing developers — however, constraints often cited include lack of access to water and sewer services.

This year's dwelling unit count may also be affected by the devastation caused by local fires in 2017 and 2018. Due to their location in high fire hazard zones. unincorporated areas were disproportionately affected by the Thomas Fire in late 2017 and then the Woolsey and Hill Fires in late 2018. Following the Thomas Fire, a state of emergency was declared in December 2017 and was not lifted until August 2018. As shown in Table 5, below, it is estimated that 337 residential units in the unincorporated County were destroyed (245 homes in the Thomas Fire and 92 homes in the Woolsey Fire; no homes were destroyed in the Hill Fire).^{3,4} As the County's residents rebuild, replacement units do not count toward the County's RHNA because they do not result in a net increase in housing. Therefore, these rebuilds are not reflected in the new dwelling unit counts in the Annual Progress Report. Recovery efforts clearly impacted the amount of new housing constructed in 2018. Rather than building new housing, many County residents were forced to attend to damaged properties, experienced financial difficulties and needed time to get their lives back to normal. At the same time, rebuilding efforts significantly increased the demand for local housing contractors and permitting services, likely making new housing more difficult to permit and build.

Table 5
Dwelling Units Destroyed by Fire and Rebuild Permits Issued

	Dwelling Units Destroyed	Planning Permits Issued	Building Permits Issued	Units Completed
Thomas Fire	245	35	10	1
Hill Fire	0	0	0	0
Woolsey Fire	92	2	0	0

Page | 10

³ Mitchell, Carmel. "Thomas Incident Damage Inspection Report." *DocumentCloud*, California Department of Forestry and Fire Protection, December 4, 2017, www.documentcloud.org/documents/4434210-Final-Damage-Report.html.

⁴ "Woolsey Fire Damage Assessment Inspections." County of Ventura Building and Safety Division, December 4, 2018.

Methodology and Reporting Requirements for Determining Affordability

Planning Division staff categorized most of the building permits issued in 2018 by affordability category using the household income information in Table 3. Where actual sales data could not be attained, online data was used from the real estate website Zillow to determine market value estimates. The methodology for categorizing accessory dwelling units and farmworker dwelling units by affordability is standardized according to a formula described further in the General Plan Land Use Appendix (Housing Element), Section 3.3.7.1.2 and 3.3.7.1.3, respectively. Pursuant to HCD policy, any dwelling which cannot be reliably categorized by affordability ("Unknown") should be counted in the moderate or upper-income category, depending on market conditions. The County's Annual Progress Report is submitted to HCD utilizing a standardized template provided online by HCD. These forms are provided in Attachment 3 (HCD Tables A, A2, B, and D).

Housing Assistance, Rehabilitation, and Preservation Programs

The Community Development Division, which is housed in the County Executive Office (CEO), is involved in a variety of tasks that support housing, rehabilitation, and preservation programs throughout the County of Ventura. These programs include the following: managing the United States Department of Housing and Urban Development (HUD) Entitlement Area funding dedicated to community development and homeless assistance activities; overseeing County general funds and local initiatives in support of housing; advocating for and assisting with state initiatives related to housing; and providing staff to the local Continuum of Care, which is a local board dedicated to promoting a safe, desirable and thriving community by ending homelessness in Ventura County. Most of the program efforts benefit housing support for units that are located within incorporated cities and not in the unincorporated County.

Also, attached to the Annual Report is the Housing Successor Agency Annual Report (Attachment 4). Following the dissolution of redevelopment agencies in California, including the Piru Redevelopment Agency, the County was designated a "housing successor agency". This subjects the County to the provisions of Section 34176.1(f) of the California Health and Safety Code, which requires that the County include in its Annual Progress Report a number of specific informational items pertaining to housing development, assets and funding over the previous fiscal year. As this information is collected and presented in an annual report prepared by the County CEO's Office, this report is attached to satisfy state law.

HUD Entitlement Area Funding

Every five years, staff in the County CEO's office prepares a Consolidated Plan that identifies the unmet needs for affordable and supportive housing, community development programs, social service programs, and economic development opportunities for low-income residents. The County of Ventura, along with four entitlement jurisdictions (the cities of Camarillo, Simi Valley, Thousand Oaks, and San Buenaventura), with input from member jurisdictions of the Entitlement Area (Fillmore, Moorpark, Port Hueneme, Ojai and Santa Paula), and area organizations collectively prepared the Ventura County 2015-2019 Regional Consolidated Plan to address

unmet needs of low-income persons and propose a five-year strategy to meet those needs. The Consolidated Plan must be approved by HUD for the County to receive a variety of federal grants including the Community Development Block Grant (CDBG), Emergency Solutions Grant (ESG) and the HOME Investment Partnership Program (HOME) funds.

Annually the County prepares the Consolidated Annual Performance and Evaluation Report, which contains information regarding accomplishments funded by and in keeping with the intent of the CDBG, HOME, ESG and other funding sources⁵. Since the County's Entitlement Area includes five separate jurisdictions (the cities of Fillmore, Moorpark, Ojai, Port Hueneme, and Santa Paula) and the unincorporated areas of the County, not all of the resources and beneficiaries served by these funding sources are residents of unincorporated Ventura County. Additionally, some funding is provided to programs which serve residents of the County as a whole, including the five Entitlement Area cities and the five larger cities of Camarillo, Oxnard, Simi Valley, Thousand Oaks and Ventura.

The following accomplishments provide some examples of the County's progress toward meeting the housing needs for the 2017-18 fiscal year. Major programs and projects are summarized below:

- Emergency Shelter (countywide): Fifty-two persons were provided with emergency shelter services.
- Homeless Services Program (countywide): 670 households who were homeless or at-risk of becoming homeless were assisted with case management to assist them in moving from crisis situations into housing.
- Homeowner Housing Rehabilitation (countywide): five low- and very low-income families were assisted with housing rehabilitation.
- Rapid Rehousing Assistance and Homeless Prevention Funds (countywide): Fiftyfour households who were homeless or at-risk of becoming homeless were assisted.
- Additionally, annual allocations of County HOME funds in recent years have supported the development of affordable, rental housing in local incorporated cities, including two properties that were completed and leased in calendar year 2018: Citricos de Santa Paula in the City of Santa Paula (11 units for very lowincome seniors); and the Walnut Street Apartments in the City of Moorpark (23 units for low-income households).

⁵ The Consolidated Plan and Consolidated Annual Performance and Evaluation reports are available on the Ventura County website at https://www.ventura.org/county-executive-office/community-development/hud-plans-reports/.

County General Funds and Local Initiatives

The County of Ventura Board of Supervisors have utilized general fund dollars in support of housing. For example, on December 12, 2017 the Board of Supervisors approved \$500,000 in funds to the Homeless Prevention and Rapid Re-Housing Program for residents of the County of Ventura who were displaced by the Thomas Fire in December of 2017. This funding is also available to persons affected by the Woolsey/Hill Fires that broke out in November of 2018. The program is administered by the Human Services Agency and has been primarily utilized to provide funding for temporary housing for fire-affected families.

The County funds The RAIN Transitional Living Center with general funds to serve families and singles from throughout the County who are homeless and transitioning into housing. The facility also serves persons fleeing domestic violence and has respite beds for homeless persons recuperating post hospitalization.

The County has also funded affordable housing projects in the cities. On May 19, 2015 the Board of Supervisors allocated \$1,000,000 towards the construction of farmworker housing. This funding will contribute to the creation of 97 new units dedicated to the farmworker population within the cities of Oxnard and Ventura, as shown in Table 6, below. Rancho Verde is currently under construction with lease-up anticipated to start in the second quarter of 2019. The Etting Road Project and Phase 3 of the Westview Village Revitalization Project are still in pre-development.

Table 6
Farmworker Housing Fund Awardees

Project Name	Location	Farmworker Units /Total Units	Funding Allocation
Etting Road Farmworker Apartments	Oxnard	34/42	\$380,000
Rancho Verde Farmworker Apartments	Ventura	23/24	\$240,000
Westview Village Revitalization Project, Phase 3	Ventura	40/103	\$380,000

In 2018, the County also committed to matching capital and operations funding for emergency shelters established within cities. This commitment is in addition to remaining General Fund set aside funding from 2010 made available for shelter construction.

Finally, during 2018 the County participated in the Mortgage Credit Certificate program offered by the Golden State Finance Authority. Mortgage Credit Certificates are designed to assist income qualified homeowners by allowing homeowners to file for a dollar for dollar tax credit on their federal income taxes equal to a portion of the annual mortgage interest paid, thereby reducing the cost of home ownership to lower-income households. During 2018, 45 households countywide utilized the Mortgage Credit Certificate program.

As noted above, the County of Ventura funds housing programs and facilities in

incorporated cities versus unincorporated County, which is consistent with the County's Guidelines for Orderly Development. While programs located outside the County's jurisdictional boundary are not included in Annual Report summary data and may not be counted when evaluating progress towards meeting the RHNA (per state HCD rules), funds allocated by the County do address unmet needs for affordable and supportive housing, community development programs, and social service programs for low-income residents on a countywide basis.

State Housing Initiatives

In November of 2018 a ballot initiative was passed in California dedicating two billion dollars in bond proceeds for the No Place Like Home program. The No Place Like Home program is designed to finance the development of permanent supportive housing for persons who need mental health services and are experiencing homelessness. Late in 2018, the State of California issued a competitive Notice of Funding Availability for the first round of funding. In response, the County of Ventura issued a local Request for Proposals and received two responses. Based upon those responses, the County co-applied with two housing developers for No Place Like Home funding to construct affordable housing developments proposed in the Cities of Fillmore and Ventura. Additionally, the County Behavioral Health Department has committed to provide supportive services to future No Place Like Home tenants for a period of 20 years. If awarded funding through the state's competitive program, these projects will result in 125 units of affordable housing, 39 of which will be restricted for homeless/chronically homeless persons with a serious mental illness.

Ventura County Continuum of Care

As mentioned above, the Community Development Division provides staff to the Ventura County Continuum of Care Board and serves as the administrative entity for the management of state ESG contracts and California Emergency Solutions and Housing contracts, which provides services for homeless persons throughout the County.

In 2018, the Ventura County Continuum of Care applied for and received renewal awards of HUD Continuum of Care funds for 21 existing programs and housing developments providing housing and services to persons who are homeless.

The Ventura County Continuum of Care also partners with housing providers throughout the County and it matches units made available to the most vulnerable homeless individuals and families. This system serves persons throughout the County regardless of city of residence.

Additionally, in 2018, the State of California released millions of dollars to address the statewide homelessness crisis through the Homeless Emergency Aid Program (HEAP) program, including \$4.6 million to the Ventura County Continuum of Care. The Ventura County Continuum of Care solicited applications for projects and programs serving homeless persons in the County and made recommendations of funding to nine applicants. This resulted in funding programs ranging from homeless shelters, homelessness prevention, housing location, and emergency rental assistance throughout the County.

C. Summary of Housing Element Programs and Implementation Status

Each Housing Element program and its implementation status are summarized in Attachment 3 (HCD Table D). Housing Element programs are either implemented through the County's Resource Management Agency or through the Community Development Division of the County Executive Office. The Planning Division currently encourages the construction of affordable housing in the unincorporated areas of the County through implementation of programs identified in the 2014-2021 Housing Element. As described in Section D within the Annual Progress Report, the Planning Division continues to process amendments to the Coastal and Non-Coastal Zoning Ordinances that implement programs identified in the Housing Element, such as evaluating regulatory solutions for farmworker housing impediments and adopting a mobilehome park overlay zone.

D. Summary of General Plan and Zoning Ordinance Amendments

This section presents a summary of amendments to the General Plan as well as its implementing ordinances. The summary is divided into two sections: (1) projects completed within the 2018 calendar year; and, (2) projects currently in progress.

RECENTLY COMPLETED PROJECTS:

The following General Plan amendments, ordinance amendments, or implementation activities were completed during the 2018 calendar year:

1. Ordinance Amendments:

Ojai Valley Dark Sky Ordinance (Non-Coastal Zone): The Board of Supervisors directed Planning staff to prepare a dark sky overlay zone for the Ojai Valley for the purpose of improved star viewing, greater tranquility and reduced light pollution. This ordinance was presented to the Planning Commission in July 2018 and was subsequently adopted by the Board of Supervisors in September 2018.

Temporary Housing (Non-Coastal Zone): In response to the Thomas Fire, regulations related to temporary housing were revised. The Board-adopted changes to the Non-Coastal Zoning Ordinance included the following: (1) repealing and reenacting the current use matrices with reformatted matrices that more clearly identified the type of permit required for the uses allowed in each zone; (2) adding regulatory standards for the use of temporary housing during construction or during major remodeling of a principal dwelling; (3) amending regulations related to the use of temporary housing prior to reconstruction of a principal dwelling that was damaged or destroyed in a natural disaster; and, (4) clarifying the requirements to reconstruct a non-conforming structure or retain the nonconforming use of a structure damaged or destroyed in a natural disaster.

<u>Temporary Outdoor Events Ordinance (Non-Coastal Zone):</u> The Board of Supervisors twice adopted amendments to the Non-Coastal Zoning Ordinance to add new definitions, regulatory standards and permit application processing and approval standards for temporary outdoor events. The ordinances were adopted by the Board of Supervisors in February and July of 2018.

Short-Term Rental Regulations (Countywide): Zoning ordinance amendments to establish permitting requirements and regulatory standards for short-term rentals in the coastal and non-coastal zones were adopted by the Board of Supervisors in June 2018. Specifically, amendments to the non-coastal zone prohibited short-term rentals but allowed homeshares with a ministerial permit in portions of unincorporated Ojai Valley, and provided a two-year grace period for nonconforming short-term rentals and homeshares. No other portion of the non-coastal zone is subject to permitting requirements or regulatory standards for short-term rentals. On June 12, 2018, the Board of Supervisors adopted amendments to the coastal zone to allow for Temporary Rental Units (which include both short-term rentals and homeshares) with a ministerial permit for the entire coastal zone. On October 10, 2018, the California Coastal Commission certified the coastal amendments.

2. General Plan Update:

This project includes a comprehensive update to the General Plan, as identified in the scope-of-work approved by the Board of Supervisors in September 2015. During the past calendar year, the General Plan Update team conducted Planning Commission and Board of Supervisor work sessions, completed the General Plan Alternatives Report, and had the General Plan Preferred Alternative adopted by the Board of Supervisors. The General Plan Update Team also continued its outreach to the public, Municipal Advisory Committees, Piru Neighborhood Council, Focus Groups, and the Agriculture Policy Advisory Committee while drafting the 2040 General Plan. The General Plan Update is expected to be completed by mid-2020.

3. Miscellaneous Projects:

Housing Successor Agency Annual Report: In accordance with Health and Safety Code section 34276.1(f), the County submitted this report to the HCD with the Annual Progress Report in April 2018.

<u>2018 General Plan Annual Progress Report</u>: Housing data was submitted online to HCD in March 2018.

<u>Annual Capital Improvement Project Review</u>: Planning staff completed review of proposed County Public Works projects for General Plan consistency as mandated by Government Code section 65401 in April 2018.

<u>LAFCo-Related Updates:</u> Annexation of approximately 5 acres to the City of Oxnard (LAFCo 18-07) along with a related amendment to the Sphere of Influence for the City of Oxnard (LAFCo 18-07S) required updates to GIS land-use layers.

Administration of the Tree Mitigation Fund Program: Ongoing review of invoice submittals and annual tree monitoring reports from the four organizations that received funding from the Planning Division Tree Mitigation Fund in 2015. Three of four projects in this program were severely affected by the Thomas Fire in December 2017. Planning Division staff worked with each agency to revise their contracts to accommodate purchase of replacement trees destroyed by the fire, as needed.

SCAG RTP/SCS Data Analysis: In December 2017, the Southern California Association of Governments requested input from the County to complete its Regional Transportation Plan and Sustainable Communities Strategy (RTP/SCS). Information provided by County staff included a review of land use and zoning classifications, projected population, and future household and employment growth for sub-areas of the County. After reviewing the location of development projects anticipated or in progress, revisions were suggested to some of the Southern California Association of Governments' projections in a letter submitted by Planning staff in October 2018.

ACTIVE PROJECTS:

The following General Plan or Ordinance amendments are currently in progress. Estimated completion dates are shown for each active amendment.

1. General Plan Update (Countywide):

During the next calendar year, the General Plan Update team expects to complete Phase 5 of the General Plan Update. Phase 5 activities will include preparation of a draft 2040 General Plan, extensive outreach to the public, focus groups and the established advisory bodies, and presentations to the Planning Commission and Board of Supervisors at work sessions.

<u>Housing Element Update</u>: The Housing Element is a statutory element of the General Plan that requires that the County adequately plan to meet existing and projected housing needs of all economic segments of the community. Unlike other elements of the General Plan, the County must update the Housing Element on a mandated schedule, or "cycle," to ensure that the County is making incremental progress towards its housing goals and policies.

In 2013, the Housing Element for the planning cycle covering 2014 to 2021 was adopted by the Board and certified by HCD. The next planning cycle of Housing Element updates for cities and counties within the Southern California Association of Governments region will cover the planning cycle from 2021 to 2029. The first phase of this process is the development of the Regional Housing Need Allocation (RHNA). Once housing targets are established, the County will be required to identify land available to accommodate the development of a specific number of lower-, moderate-, and above moderate-income dwelling units.

The Southern California Association of Governments is scheduled to release the RHNA numbers in October 2019, prior to adoption of the updated General Plan. To more efficiently process the Housing Element and ensure that adequate sites are available for affordable housing, the General Plan Update Alternatives Report includes a recommended land use alternative to explore RHNA sites concurrent with the preparation of the draft General Plan and in preparation for the Housing Element update.

Upon receipt of the RHNA numbers, the Planning Division would prepare the 2021-2029 Housing Element, which must be adopted by the Board and certified by HCD no later than October 2021.

2. Subdivision Ordinance Update (Countywide):

This project consists of a comprehensive repeal and reenactment of the County's Subdivision Ordinance to more accurately reflect current state law and best practices involved in processing subdivision requests. Delays in the completion of this task have been ongoing due to limited staff resources. Most recently, the assigned project manager was diverted to address planning and zoning issues related to the Thomas and Hill/Woolsey Fires. However, Planning Division staff is now working with staff from the County Surveyor's office and County Counsel's office to complete this ordinance update by late summer 2019.

3. Local Coastal Program Amendments, Environmentally Sensitive Habitat Areas (Coastal Zone):

This project consists of an update to the Coastal Zoning Ordinance and Coastal Area Plan to include current legal interpretations of the Coastal Act, an updated sensitive habitat map for the Santa Monica Mountains, future programs, and overall clarification of existing environmentally sensitive habitat regulations. Planning staff conducted public outreach in May 2018 with a series of public workshops and brought the Coastal Zoning Ordinance amendments to the Planning Commission on August 23, 2018. Unfortunately, the Woolsey Fire in November 2018 significantly impacted residents in the Santa Monica Mountains. Thus, the project was pulled from the December 2018 Board of Supervisors agenda to allow the community time to focus on recovery and to provide residents with sufficient time to comment on the proposed regulations. This project has been rescheduled for a Board of Supervisors hearing on May 21, 2019.

4. Farmworker Housing Standards (Non-Coastal Zone):

Housing Element Program 3.3.3.5(8) directs Planning Division staff to evaluate development standards applicable to discretionary farmworker complexes, and adopt new or amend existing development standards, if warranted to facilitate more construction of these units. In addition, staff will amend the Non-Coastal Zoning Ordinance for consistency with state law to implement the Employee Housing Act. Any updates to the existing development standards will be conducted in consultation with farmworker housing organizations. Dependent on staff resources, it's expected the ordinance amendments will be brought to the Board of Supervisors by the end of 2019.

5. Santa Monica Mountains Dark Sky Ordinance (Coastal Zone):

In 2016, the Board of Supervisors directed staff to complete a Dark Sky Ordinance for the Malibu/Yerba Buena area in the Santa Monica Mountains. This project is anticipated to include text amendments to the Coastal Zoning Ordinance and would require final certification by the California Coastal Commission. Staff began research for this project in late 2018, but it was placed on hold due to the Woolsey Fire in November, which significantly impacted the area. Dependent on staff resources, it's expected the ordinance amendments will be brought to the Board of Supervisors by the end of 2019.

6. Supportive and Transitional Housing (Countywide):

This project consists of an update to the Non-Coastal Zoning Ordinance to comply with state legislation. Specifically, state law requires transitional and supportive housing to be permitted as a residential use subject only to restrictions that apply to other residential dwellings of the same type in the same zone. This update will also include compliance with AB 2162, which went into effect January 1, 2019. This assembly bill mandates supportive housing be a use allowed "by right" if the development meets specific criteria. Depending on staff resources, it's expected the proposed ordinance amendments will be brought to the Board of Supervisors by Fall 2019.

7. Mobilehome Park (MHP) and Senior Mobilehome Park (SMHP) Overlay Zone (Countywide):

The Board of Supervisors directed Planning Division staff to craft a new "Mobilehome Park" zone and/or General Plan designation for existing mobile home parks in the unincorporated areas. Following a study of such an ordinance amendment and based on a similar ordinance for the City of Ventura, the overlay zone would apply to both mobilehome parks in general and specifically to senior mobilehome parks. These overlay zones would preserve the continued use of mobilehome parks, and for those parks predominantly occupied by seniors, it would maintain the availability of those parks for seniors. Planning Division staff is drafting the ordinance amendments and expects to bring the overlay zones to the Board of Supervisors in Summer 2019.

8. VC Resilient Coastal Adaptation Project (Coastal Zone):

In August 2016, the California Coastal Commission and California Coastal Conservancy awarded Ventura County \$225,000 in grant funds to analyze sea level rise and to prepare preliminary sea level rise policies for Ventura County's Local Coastal Program (LCP). The scope of work for this grant includes using the best available modeling tools to map future sea level rise in unincorporated areas, to identify vulnerable local coastal resources in a Vulnerability Assessment, and then to summarize general adaptation strategies in an Adaptation Strategies Report. Finally, potential LCP policies will be developed for discussion with the Board of Supervisors based upon public input, Planning Commission input and the results of the two reports. It's anticipated that Planning staff will seek additional grant funding opportunities during or following the grant period to complete an LCP update to address sea level rise. The current grant time period extends through September 2019 and culminates with a final presentation of the report results and draft sea level rise LCP policies to the Board of Supervisors. It's expected the two sea level rise reports and preliminary LCP policies will be brought to the Board of Supervisors for input in September 2019.

9. Landscape Design Criteria Update - Water Efficient Landscaping (Non-Coastal Zone):

In July 2015, the California Water Commission adopted the Department of Water Resources Model Water Efficient Landscape Ordinance (MWELO) which mandated that local agencies adopt a local water efficient landscape ordinance that is as effective as the state model ordinance or use the state model ordinance.

For the coastal zone, a Local Water Efficient Landscape Ordinance was developed and adopted in 2016 with other Local Coastal Program amendments. In the non-coastal zone, currently there is no local water efficient landscape ordinance and, therefore, the state MWELO requirements apply.

At the same time, the County's existing 1992 Landscape Design Criteria serves as the primary guidance document for discretionary landscape review in the non-coastal zone and is used by both planners and permit applicants. This 27-year old manual is outdated and does not conform to current practices, policies, or regulations. This project would update the Non-Coastal Zoning Ordinance by replacing the Landscape Design Criteria text with relevant MWELO references. In addition, pollinator-friendly landscape design guidelines that encourage bees and butterflies will be incorporated. Finally, a staff policy and procedure document and public FAQ brochure will be developed to replace the outdated Landscape Design Criteria. Dependent on staff resources, Planning Division staff expects to complete this project by early 2020.

10. Habitat Connectivity and Wildlife Corridor (Non-Coastal Zone):

In January 2017, the Board of Supervisors directed Planning Division staff to draft a comprehensive set of policies and regulations including the creation of an overlay zone that addressed habitat connectivity and wildlife corridors. Planning staff conducted several stakeholder meetings, attended several meetings held by other groups (including the Agricultural Policy Advisory Committee), and consulted with many subject-matter experts over the course of drafting the ordinance. The proposed regulations reflect input from property owners, farmers, ranchers, conservation organizations, and natural resource agencies. The regulations aim to balance the preservation of the County's natural biodiversity with private property rights. They focus on five main regulatory approaches for development: limiting outdoor night-lighting; prohibiting invasive plants; limiting most fencing which is impermeable to wildlife; protecting surface water features and certain road crossings; and encouraging the clustering of some development within Critical Wildlife Passage Areas.

A Planning Commission hearing was held for this project on January 31, 2019 and a Board of Supervisors hearing is scheduled for March 2019.

11. Naval Base Ventura Joint Land Use Study (Countywide):

In November of 2015, the Board of Supervisors adopted a Resolution in support of the County's continued collaboration with regional partners to evaluate the Naval Base Ventura Joint Land Use Study recommended strategies. A limited number of the Joint Land Use Study recommended strategies are related directly to Planning Division work. Staff has reviewed these recommended strategies and, where appropriate, will bundle select strategies into draft policy documents (e.g., the 2040 General Plan Update). Potential regulatory documents to be amended would include the Local Coastal Program, which includes the Coastal Area Plan and Coastal Zoning Ordinance, and the Non-Coastal Zoning Ordinance. Timelines for these recommendations continue to 2022 to achieve the long-term recommended strategies identified in the Joint Land Use Study.

In 2016 the Board of Supervisors directed Planning staff to work with Naval Base Ventura County and the cities of Oxnard, Camarillo, and Port Hueneme to implement the Joint Land Use Study recommendation on dark skies through development of standard lighting conditions to protect night skies from significant increases in ambient light and glare. This project is anticipated to be initiated in 2020, as identified in the approved Joint Land Use Study timeline.

12. Inclusionary Housing Ordinance (Non-Coastal Zone):

This ordinance would require new housing projects to set aside a percentage of dwelling units for lower-income households. Although included in the adopted 2014-2021 Housing Element, this project was put on hold due to pending litigation, first at the State Supreme Court level and then at the U.S. Supreme Court level (both courts rejected the appeal). In September 2017, AB 1505 was passed which allows local jurisdictions to adopt inclusionary housing ordinances. The County's Inclusionary Housing Ordinance will apply to the non-coastal areas of Ventura County as there are no remaining sites for large scale residential development in the coastal zone. Pursuant to prior Board direction, this ordinance would only apply to developments that exceed 10 units. The ordinance would apply to both new rental and for-sale housing units. Dependent on staff resources, Planning Division staff expects to bring this project to the Board in 2020.

13. Saticoy Area Plan Implementation Programs (Non-Coastal Zone):

The Saticoy Area Plan contains implementation programs that identify the Planning Division as the lead. The following Saticoy Area Plan programs were initiated in 2018:

- Planning staff processed a National Register nomination for the Saticoy Train Depot. This nomination was approved by the State Historical Resources Commission on May 17, 2018. County staff is currently in the process of seeking grant opportunities which could be used to rehabilitate the deteriorating Train Depot.
- Planning staff assisted in the development of an inter-agency action committee which includes staff from the County CEO's office, Supervisor Bennett's office, the Planning Division, and the Public Works Agency Real Estate Services Division. The intent of this action committee is to discuss rehabilitation programs for the Saticoy Train Depot. In December 2018, the Board of Supervisors approved the expenditure of \$200,000 from the General Fund to install security equipment and clean up the Train Depot site.
- The Transportation Division and Gold Coast Transit approved construction of three new bus stops in 2017 for Saticoy residents. They are located along State Route 118 on Gold Coast Transit Route 22 – at Wells Road and Telephone Road (Southbound), and at Los Angeles Avenue and County Drive (North and Southbound). Installation of these transit stops is expected to be completed by Summer 2019.

Saticoy Area Plan programs scheduled for the 2019 calendar year include the following:

- Assist other County agencies in submitting grant applications to fund restoration and other improvements for the Saticoy Train Depot.
- Procure Historic American Buildings Survey (HABS)-like documents for at least one of four Cultural Heritage Sites re-designated from residential use to industrial use.
- Send a notification to existing off-site advertising signs and billboards that are not consistent with the development standards and identify whether we can legally apply current Non-Coastal Zoning Ordinance regulations to existing signage.
- Coordinate with the Saticoy Sanitary District to help ensure adequate waste water treatment capacity.
- Coordinate with the Transportation Division to identify and apply for potential Active Transportation grant funds available for infrastructure improvements in Saticoy, such as sidewalks, crosswalks, bike lanes and transit.
- Work with private landowners actively pursuing development projects in Saticoy. As needed, assist landowners to identify water supply solutions for these developments.

After review by your Board, this General Plan Annual Progress Report will be submitted to the Office of Planning and Research and the Department of Housing and Community Development. Copies will be maintained by the Clerk of the Board's office and the Planning Division.

ATTACHMENTS:

- Attachment 1 Ventura County General Plan Compliance with State of California General Plan Guidelines
- Attachment 2 Amendment Dates of Ventura County General Plan and Area Plans
- Attachment 3 Copy of HCD Online Submittal Tables:
 - Table A: Residential Planning Permits Issued January December 2018
 - Table A2: Residential Building Permits Entitled, Issued and Completed
 - Table B: Progress Meeting RHNA Targets
 - Table D: Housing Element Program Implementation
- Attachment 4 2017-18 County of Ventura Housing Successor Agency Annual Report

Exhibit 1: Attachment 1

Ventura County General Plan Compliance with State General Plan Guidelines

		Ventura County General Plan Chapters And Appendices										
State Requirements	Resources	Hazards	Land Use	Public Facilities								
Land Use Element:												
Housing			Х									
Business			Х									
Industry			X									
Open Space	X	X	X	Х								
Agriculture	Х		Х									
Scenic Beauty	Х											
Education				Х								
Public Buildings & Grounds				Х								
Solid & Liquid Wastes		х		х								
Population Density/Building Intensity			Х									
Flooding		х		х								
Timberland Production	Х		Х									
Circulation Element:												
Major Thoroughfares				х								
Transportation Routes				х								
Terminals				Х								
Utilities				х								
Housing Element			Х									
Conservation Element:				1								
Water	х			х								
Hydraulic Force		х		х								
Forests	Х											
Soils	Х											
Rivers	Х	Х		Х								
Harbors				х								
Fisheries	Х											
Wildlife	Х											
Minerals	Х											
Open Space Element	х		x									
Noise Element		х										
Safety Element		х		х								

Exhibit 1: Attachment 2

Last Amendment Date of Ventura County General Plan and Area Plans

Document Title	Date of Comprehensive Amendment	Date adopted or last amended
Countywide General Plan:	2005	
Goals, Policies and Programs		10-22-13
Resources Appendix		06-28-11
Hazards Appendix		10-22-13
Land Use Appendix		10-22-13
Public Facilities and Services Appendix		05-08-07
Area Plans:		
Ahmanson Ranch Area Plan ³	1998	12-15-92
Coastal Area Plan	2016	03-17-16
El Rio/Del Norte Area Plan	1996	06-28-11
Lake Sherwood/Hidden Valley Area Plan	2005*	04-06-10
North Ventura Avenue Area Plan	1988	12-11-90
Oak Park Area Plan	1988	11-15-05
Ojai Valley Area Plan	2015	3-24-15
Piru Area Plan	2008	06-28-11
Saticoy Area Plan	2015	09-22-15
Thousand Oaks Area Plan	2015	3-24-15

-

³ In 2003, the State of California purchased Ahmanson Ranch and dedicated the entire Area Plan area as the Upper Las Virgenes Canyon Open Space Preserve. As such, the General Plan Update currently in progress includes removal of this Area Plan.

Table A- Residential Planning Permits Issued January - December 2018

Exhibit 1: Attachment 3

ANNUAL ELEMENT PROGRESS REPORT

Housing Element Implementation (CCR Title 25 §6202)

Note: + Optional field

Unincorporated Cells in grey contain auto-calculation formulas

Reporting Year	2018	(Jan. 1 - Dec. 31)									Cells in grey co	ontain auto-calc	culation formula	as	J				
									Table A										
							Housi	ng Develop			Submitted								
					ı			lig Develop	лист Арр	iioationio	Oubillittou					Total	Total		
		Project Identifi	or		Unit Typ	200	Date Application		Dre	nosed Uni	its - Affordak	sility by Hou	seehold Inc	omee		Approved	Disapproved	Streamlining	Notes
		rioject identili	ei		Onit Typ	Jes	Submitted		FIC	pposeu om	ils - Allulual	onity by Hou	isenoiu inc	Jilles		Units by	Units by	Streamining	Notes
		1			2	3	4				5				6	Project 7	Project 8	9	10
						J	-									,	Ü	,	10
Prior APN*	Current APN	Street Address	Project Name*	Local Jurisdiction Tracking ID*	Unit Category (SFA,SFD,2 to 4,5+,ADU,MH)	Tenure R=Renter	Date Application Submitted	Very Low- Income Deed Restricted	Very Low- Income Non Deed	Low- Income Deed	Low-Income Non Deed Restricted	Moderate- Income Deed Restricted	Moderate- Income Non Deed	Above Moderate- Income	Total <u>PROPOSED</u> Units by Project	Total APPROVED Units by project	Total <u>DISAPPROVED</u> Units by Project (Auto-calculated	Was APPLICATION SUBMITTED Pursuant to GC 65913.4(b)?	Notes*
						O=Owner			Restricted	Restricted			Restricted				Can Be Overwritten)	(SB 35 Streamlining)	
Summary Row: Sta					000	•			21		29		23	64	150	141	9	No	
		None	OZENA RD, FRAZIER PA			O R	02/02/2018 04/10/2018		1					1	1	1		No No	
		3501 ORANGE DR,				R	08/15/2018		1						1	1		No	
		1278 ORANGE DR,				R	11/13/2018		1						1	1		No	
		None 1624 FOOTHILL RD				0	11/29/2018 06/07/2018							1	1	1		No No	
						0	02/06/2018							1	1 2	2		No No	
			SE RD, VENTURA COUN			0	01/29/2018							1	1	1		No	
	0140030220	2000 GRIDLEY RD,	OJAI, CA 93023	ZC18-0717	SFD	0	06/28/2018							1	1	1		No	
		3777 THACHER RD, 11068 ASTER ST, V		ZC18-0777 ZC18-0765		0	07/13/2018 07/11/2018						1		1	1	ļ .	No No	
						R R	07/11/2018		1						1	1	1	No No	
		462 WALNUT DR, O				R	04/20/2018		1						1	1		No	
		325 EL CONEJO AV				R	07/24/2018		1						1	1		No	
		3652 ALMOND DR,			7100	R	09/19/2018		1						1	1		No	
		937 ORANGE DR. O				R R	10/31/2018 07/03/2018		1						1	1		No No	
		3409 ORANGE DR.				R	06/04/2018		1						1	1		No	
			WBURY PARK, CA 91320			R	02/12/2018		1						1	1		No	
		None				0	11/06/2018							1	1	1		No	
		837 PARK, FILLMOF				R	06/26/2017				1				1	1		No No	
		478 CARNE RD, OJA	AI, CA 93023 A-OJAI RD, SANTA PA, (O R	02/09/2018 07/24/2018						1	1	1	1		No No	
			D, VENTURA COUNTY, O			0	05/11/2018							1	1	1		No	
	0320010040	None			SFD + ADU	0	10/09/2018							1	2	2		No	
		2591 E BONMARK D				0	05/30/2018							1	1	1		No	
		661 VILLANOVA RD 514 EL SOL AV, OJA				R R	07/19/2018 08/16/2018				1				1	1		No No	
			PAULA RD, OJAI, CA 930			0	02/08/2018							1	1	1		No	
			N RD, SANTA PAULA, CA		SFD	Ō	08/16/2018							1	1	1		No	
		None				0	06/07/2018				1				1	1		No	
			ENTURA COUNTY UNINC			0	08/28/2018								.1	1		No No	
		None 642 F GUIRERSON	RD, FILLMORE, CA 9301			0	05/16/2018 06/18/2018							1	1	1	1	No No	
			t, CAMARILLO, CA 93010			R	12/11/2018				1			'	1	'	1	No	
	0560120460	None		ZC18-0855	SFD	0	07/27/2018						1		1	1		No	
			NTURA COUNTY UNINCO			0	06/26/2018							1	2	2		No	
			NTURA COUNTY UNINCO			0	06/22/2018							1	1	1	-	No No	
			NTURA COUNTY UNINCO NTURA COUNTY UNINCO			0	06/26/2018 06/25/2018							1	1	1		No No	
			NTURA COUNTY UNINCO	CZC18-0698	SFD	0	06/25/2018							1	1	1		No	
	0560243075	176 N MAIN ST, VEN	NTURA COUNTY UNINCO	CZC18-0702		0	06/26/2018							1	1	1		No	
			NTURA COUNTY UNINCO			0	06/25/2018							1	1	1		No No	
			NTURA COUNTY UNINCO			0	06/25/2018 06/26/2018							1	1	1		No No	
			NTURA COUNTY UNINCO			0	06/26/2018							1	2	2	1	No.	
			NTURA COUNTY UNINCO			Ō	06/26/2018							1	2	2		No	
			D, VENTURA, CA 93001			0	03/15/2018		1						1	1		No	
			CH PARK DR, VENTURA,			0	08/17/2017							1	1	1		No No	
		None 347 S PADRE JUAN				O R	10/15/2018 07/31/2018				1			1	1	1	1	No No	
		4235 HITCH BL, MO				R	04/25/2018				1				1	1		No	
	0630102045	5109 FLORAL DR, V		ZC18-0841	SFD	0	07/25/2018				1				i	1		No	
						R	10/25/2018				1				1	1		No	
			, SIMI VALLEY, CA 93065 VENTURA, CA 93003			R O	08/15/2018 05/29/2018				1				1	1		No No	
			TA PAULA, CA 93060			0	05/29/2018							1	1	1		No No	
	0330030223	OIZ SHELL ND, SAN	11A 1 AULA, UA 33000	2010-0020	01.0	-	01/10/2016								'	<u>'</u>		INU	<u> </u>

Table A

										Table A										
L						1		Housi	ng Develo	ment App	lications	Submitted								
			Project Identific	er		Unit Typ	oes	Date Application Submitted		Pro	posed Uni	ts - Affordak	oility by Hou	sehold Inco	omes		Total Approved Units by Project	Total Disapproved Units by Project	Streamlining	Notes
			1			2	3	4				5				6	7	8	9	10
	Prior APN*	Current APN	Street Address	Project Name*	Local Jurisdiction Tracking ID*	Unit Category (SFA,SFD,2 to 4,5+,ADU,MH)	Tenure R=Renter O=Owner	Date Application Submitted	Very Low- Income Deed Restricted	Very Low- Income Non Deed Restricted	Low- Income Deed Restricted	Low-Income Non Deed Restricted	Moderate- Income Deed Restricted	Moderate- Income Non Deed Restricted	Above Moderate- Income	Total <u>PROPOSED</u> Units by Project	Total <u>APPROVED</u> Units by project	Total <u>DISAPPROVED</u> Units by Project (Auto-calculated Can Be Overwritten)	Was APPLICATION SUBMITTED Pursuant to GC 65913.4(b)? (SB 35 Streamlining)	Notes*
				TA PAULA, CA 93060			0	08/13/2018					·		1	1	1		No	
H				NTAIN RD, SOMIS, CA 93 E AV, OAK PARK, CA 913			O R	03/13/2018 07/25/2018							1	1	1		No No	
			235 N LA LUNA AV.				R R	10/19/2018				1				1	1		No.	
			4485 BRADLEY RD,				0	08/02/2018							1	1	1		No	
<u> </u>							R	11/24/2017				1				1	1		No No	
-				T LN, SOMIS, CA 93066 K LN, OAK PARK, CA 913			O R	02/16/2018 02/27/2018		1		1				1	1		No.	
E		1100362185	None		ZC18-0413	SFD	0	04/20/2018							1	1	1		No	
		0180170060	420 CRUZERO, OJA				R	08/10/2018				1				1	1		No No	-
\vdash							O R	04/27/2018 06/12/2018				1				1	1	1	No No	
H			None				0	06/12/2018				'		1		1	1		No	
				CAMARILLO, CA 93010			R	10/02/2018				1				1	1		No	_
\vdash			699 LARMIER AV, O. 240 FRASER LN, VE			ADU ADU	R	08/01/2018 01/08/2018				1				1	1		No No	
			5127 FAIRCREST LN			ADU	R	11/20/2018				1				1	1		No.	
		1080170065	10455 STOCKTON F	RD, MOORPARK, CA 9302		ADU	R	09/20/2018				1				1	1		No	
L			7680 BRADLEY RD, 115 FAIRVIEW RD, 0			ADU ADU	R	10/12/2018 06/11/2018				1				1	1		No No	
-), WESTLAKE VILLAGE, (R R	10/12/2018				1		1		1	1		No.	
		6350084035	422 LAGUNA TR, SII	MI VALLEY, CA 93065		ADU	R	11/15/2018						1		1	1		No	
			82 LOPACO CT, CAN				0	03/02/2018				1				1	1		No	
-			431 Alosta Dr None				O R	03/28/2018						1	1	1	1		No No	
F			None				0	07/13/2018							1	i	1		No	
			None				0	06/27/2018							1	1	1		No	
-			5456 NORTH ST, SC	DMIS, CA 93066 N. SANTA PAULA, CA 936			O R	02/01/2018							1	1	1		No No	
-				EY RD, MOORPARK, CA			0	08/23/2017							1	1	1		No	
		5030050235	None		ZC18-1226	SFD	0	10/23/2018							1	1	1		No	
_			5440 GRIMES CANY 9511 Stockton Rd	ON RD, MOORPARK, CA			0	01/26/2018 03/02/2018							1	1	1		No No	
-			1701 MC NELL RD, (R	03/02/2018						1	1	1	1		No.	
			663 CARNE RD, OJA				R	07/10/2018						1		1	1		No	
<u> </u>			NULL				0	06/27/2018							1	2	2		No	
-			1225 SHIPPEE LN. C	VESTLAKE VILLAGE, CA DJAL CA 93023			R R	10/10/2018 08/08/2018						1		1	1	1	No No	
_							0	06/27/2018				1				1	1		No	
			1047 MC ANDREW F				R	05/17/2018						1		1	1		No	
1			165 SAN MIGUEL DE None	R, CAMARILLO, CA 9301			R O	08/29/2018 07/18/2018						1		1	1		No No	
H			None				0	07/18/2018		1					1	1	1		No	
		6480123410		NTURA COUNTY UNINCO	ZC18-0127	SFD	O	02/08/2018		1						1	1		No	
\vdash			NULL 135 LARSON WY C	HATSWORTH, CA 91311			0	01/26/2018 11/27/2017							1	2	2		No No	
H			NULL				0	01/16/2018				1		1		1	1		No.	
		6490320350	777 BOX CANYON F	RD, CANOGA PARK, CA 9	ZC18-0375	SFD + ADU	0	04/13/2018		1						2	2		No	
H			None				O R	06/19/2018 12/14/2018							1	1	1	1	No No	
\vdash			None	DE DR, SOMIS, CA 93066			к 0	12/14/2018 06/23/2017						1	1	1	1		No No	
		1630010695	5985 WORTH WY, C	AMARILLO, CA 93012	ZC18-0935	ADU	R	08/14/2018						1		1	1		No	
Ē				AV, CAMARILLO, CA 93			R	05/22/2018						1		1	1		No.	
\vdash				VESTLAKE VILLAGE, CA MOORPARK, CA 93021		SFD + ADU ADU	O R	01/29/2018 09/20/2018				1		1		2	1	1	No No	
L			924 CARLISLE RD, (0	02/22/2018						'	1	1	1		No	
Е				OD DR, WESTLAKE VILL			R	12/12/2017						1		1	1		No	_
\vdash			210 Trentham Rd None				O R	01/25/2018 08/14/2018						4	1	1	1		No No	
H				WESTLAKE VILLAGE, CA			0	10/09/2018						1		1	1		No	
		6950280145	2474 NEWBERN CT	, WESTLAKE VILLAGE, C	ZC18-0967	SFD + ADU	0	08/21/2018							1	2	2		No	
H				N, THOUSAND OAKS, C			0	03/01/2018							1	1	1	1	No No	
\vdash				.N, THOUSAND OAKS, C .N, THOUSAND OAKS, C			0	03/01/2018 02/28/2018							1	1	1	1	No No	
E		6950410025	2590 CALBOURNE L	N, THOUSAND OAKS, C	ZC18-1074	SFD	0	09/18/2018							1	1	1	1	No	
		6950410045	2775 CALBOURNE L	N, THOUSAND OAKS, C	ZC18-1075	SFD	0	09/18/2018		1						1	1		No	
<u> </u>		6950410145	2591 CALBOURNE L	N, THOUSAND OAKS, C	.ZC18-1073	SFD	0	09/18/2018		1						1	1	J	No	

Table A

									Table A	ı									
							Housi	ng Develo	pment App	lications	Submitted								
		Project Identifi	er		Unit Typ	es	Date Application Submitted	cation Proposed Units - Affordability by Household Incomes						Total Approved Units by Project	Total Disapproved Units by Project	Streamlining	Notes		
		1			2	3 4 5						6	7	8	9	10			
Prior APN*	Current APN	Street Address	Project Name⁴	Local Jurisdiction Tracking ID*	Unit Category (SFA,SFD,2 to 4,5+,ADU,MH)	Tenure R=Renter O=Owner	Date Application Submitted	Very Low- Income Deed Restricted	Very Low- Income Non Deed Restricted	Low- Income Deed Restricted	Low-Income Non Deed Restricted	Moderate- Income Deed Restricted	Moderate- Income Non Deed Restricted	Above Moderate- Income	Total <u>PROPOSED</u> Units by Project	Total <u>APPROVED</u> Units by project	DISAPPROVED Units by Project	Was APPLICATION SUBMITTED Pursuant to GC 65913.4(b)? (SB 35 Streamlining)	Notes*
	6950410155	2569 CALBOURNE I	N, THOUSAND OAKS, C	ZC18-1076	SFD	0	09/18/2018		1		•				1	1		No	
	7000260055	11824 ELLICE ST, M				0	10/26/2018							1	1	1		No	
	0090121025	16044 MARICOPA H			ADO	R	05/07/2018							1	1	1		No	
	8500151125	15 STIRRUP LN, WE				0	08/10/2018				1				1	1		No	
	8500171175		WEST HILLS, CA 91307			0	08/20/2018						1		1	1		No	
	8500211345 0140100025	36 FLINTLOCK LN, V 1696 MC NELL RD, OJAI, CA 93023	WEST HILLS, CA 91307	ZC18-0497 ZC18-1108	SFD	0	05/08/2018		1						1	1		No No	
					SFD	0	09/21/2018							1	1		1		
	0140100065	None		ZC17-0693		R	07/24/2017							1	1	1		No	
	0170040160		VENTURA COUNTY, CA		ADU	R	09/12/2018							1	1	1		No	
•	0170122150	135 ARNAZ AV, OJA			ADU	R	07/11/2018							1	1	1		No	•
	1550100315	None				0	12/21/2018							1	2		2	No	
	7000270075	11682 ELLICE ST, M				0	03/01/2018							1	2		2	No	
	7010050065	10935 Pacfic View R	d	PL18-0132	SFD	0	10/18/2018							1	1		1	No	
	1																		
	1																		
	1																		
	1																		

Table A2- Residential Building Permits Entitled, Issued and Completed*

Jurisdiction	Ventura County - Unincorporated	(Jan. 1 - Dec. 31)				Note: + Optional field Cells in grey contain auto-calculati	Son formulae			ļ											<u></u>		ļ	
Reporting Year	2016	(all: 1-Dec.51)		Table A2		Cels ingrey contain ado-caccasi	ioniomuss															<u> </u>		
			Annual Building Activity Report Summary -	New Construc	ction, Entitle	ed, Permits and Completed	d Units																	
		Project Identifier		ffordability by	Household	Incomes - Completed Enti	itlement				bility by Hou	sehold Incomes - Build	ling Permits				Aff	ordability by F	Household Incomes - Certific			Streamlining Infill	Housing with Fina and/or Deed F	Restrictions Restrictions Deed Restriction
		1	2 3 4					5 6	7					8	9	10				11 12	13	14 15	16	17 18 19
Prior APN*	Current APN	Street Address Project Name* Local Jurisdiction Tracking D*	Unit Category (SFA.SFD.2) 4.5+.ADU.MH) O-Owner Tenure Very Low- Necome Deed Restricted Very Low- Deed Restricted	Low-Income Deed Restricted	Low- Income Non Deed Restricted	Moderate- Income Deed Income Non Restricted Deed Restricted	Above E Moderate- Income	Entitlement aste Approved # of Units is Entitleme	issued Income Deed Restricted	Very Low- Income Non Deed Restricted	Low- Income Deed Restricted	Low- Income Non Deed Restricted Restricted	Moderate- Income Non Deed Restricted	Above Moderate-Income Building Permits Date Issued	# of Units Issued Building Permits	Very Low- Income Deed Restricted Res	y Low- ne Non leed edd Restricte	Non Deed Restricted	ne Moderate- Income Deed Income Non I Restricted Deed Restricted	Above Moderate- Income (see instructions) Date Staund Staund Staund Staund	How many of the units were Extremely Low Income?*	Was Project APPROVED using GC 65913.4(b)? (SB 35 Streamlining) Y/N* Y/N*	Assistance Programs for Each Development (see instructions)	Deed Restriction Type (see instructions) Type (see instructions) Type (see instructions) Type (see instructions) Type Type Type Type Type Type Type Type
Summary Row: Sta	rt Data Entry Below 6760011085 0560243115	159 RIMROCK DR. WESTLAKE VILLAGE, CC16-001283 26 N MAIN ST, PIRU, CA 93015 C17-000342	ADU 8 1	1	27	8	13	01/30/2018 L 06/26/2018(2	56	11		43 2 2	20	38 05/31/201 07/24/201	112		5		8 9	21 4	3 1.	a N	ļ	Accessory Dwelling Unit- Please
	0560243155 0560241305 6460067040	98 N MAIN ST, PIRU, CA 93015 C18-000044 108 N MAIN ST, PIRU, CA 93015 C18-000044 84 N MAIN ST, PIRU, CA 93015 C18-000045 8107 KATY LN, SIMI VALLEY, CA 93063 C17-001051	Section Sect	-;	2 2 2		‡	06/26/2018/2 06/26/2018/2				2 2 2 1		0313201	2 12	(-}	4	ļ	N	<u> </u>	}
	0560190050 0560190050 0560190050	#307 FACT LIS SIM SMALEY CA 98985 CT 7-00129 1964 ALRICHA VV PRIL CA 19615 CT 7-00229 1965 ALRICHA VV PRIL CA 9015 CT 8-00200 1965 ALRICHA VV PRIL CA 9015 CT 8-00200 1965 ALRICHA VV PRIL CA 9015 CT 8-00200 1965 ALRICHA VV PRIL CA 9015 CT 8-00201 1965 ALRICHA VV PRIL CA 9015 CT 8-00201 2656 ALRICHA VV PRIL CA 9015 CT 8-00201 2656 ALRICHA VV PRIL CA 9015 CT 8-00201 2656 ALRICHA VV PRIL CA 9015 CT 8-00201	SFD 0 SFD 0 SFD 0	<u> </u>				06/26/2018 1						07/18/201 01/19/201 01/19/201	ģ				-}			N N N		
	0560243055 0560243075 0560190050	4065 AURORA WY, PIRU, CA 93015 C18-000012 4057 AURORA WY, PIRU, CA 93015 C18-000013 4053 AURORA WY, PIRU, CA 93015 C18-000025	SFD 0 SFD 0 SFD 0				1	06/25/2018/1 06/26/2018/1						07/18/201 02/02/201 02/02/201 01/19/201	i N						<u>.</u>	N N N		
	1450012060	202 CORSICANA DR, OXNARD, CA 93036 .C18-000234	ADU R 1	1				07/02/2018/1		1				10/03/201	3.1								 	Accessory Dwelling Unit- Please refer to County of Ventura Housing Element Section 3.3.7(2)
	6460034200 6110070420	SO16 PEPPER TREE LN, SIMI VALLEY, CA. C17-001118 2877 AVENIDA SIMI, SIMI VALLEY, CA. 9301 C17-000857	SED IO ADU R										1	08/28/201 01/19/201	M					<u> </u>	<u> </u>	N .	<u> </u>	for affordability assumptions. Accessory Dwelling Unit- Please
																					<u> </u>		1	refer to County of Ventura Housing Element Section 3.3.7(2) for affordability assumptions.
		139 N POLI AV, OJAI, C18-000345 CA 93023 141 N POLI AV, OJAI, CA 93023	ADU R 1	'				02/20/2018 1		1				06/07/201	34							N		Accessory Dwelling Unit- Please refer to County of Ventura Housing Element Section 3.3.7(2)
	0170202100	428 S PADRE JUAN AV, CJAI, CA 93023 C17-001390	ADU R	-						1				04/19/201	lid						<u> </u>	N .		for affordability assumptions. Accessory Dwelling Unit-Please refer to County of Ventura
	6730060650	165 aCACIA RD, NEWBURY PARK, CA 913C/17-001145 294 BURNHAM RD, C18-000907	SFD 0											12/11/201	61						ļ	ļ		Housing Element Section 3.3.7(2) for affordability assumptions.
		294 BURNHAM RD, C18-000607 OAK VIEW, CA 93022 296 BURNHAM RD, GAK VIEW, CA 93022	SFD O										1	12/1/201 11/08/201	311							N		
		1 1	seo la	<u></u>				04/14/2019/84		<u> </u>	<u></u>			05/24/201 04/12/201	N		}		<u> </u>	<u> </u>	<u> </u>	i.		
	0180061175	S460 NORTH ST. SOMIS. CA 30066 C16-001343 166 N ENCRNAL AV, CJAI, CA 30223 C18-000001 879 S LA LUNA AV, CJAI, CA 30223 C17-000524	aru (U A.60 R	;·····}				1717/2018 נרו, דט			}			04/12/201 02/01/201							ļ	N .	1	Accessory Dwelling Unit- Please refer to County of Ventura
	6730080675	258 ACAGIA LN, NEWBURY PARK, CA 913/C18-000197 3603 SOMIS RD, SOMIS, CA 93066 (C17-00127	t significant significant participation of the significant signifi	<u> </u>				02/12/2018 1						11/15/201					<u> </u>			N	<u> </u>	refer to County of Ventura Housing Element Section 3.3.7(2) for alfordability assumptions. Accessory University Univ. Please age for County of Montenan.
	1610030060	авиз SOMIS RD, SOMIS, CA 93066 С17-001127	ALIU R											05/23/201	en .		1					I N		Accessory Dwelling Unit- Please refer to County of Ventura Housing Element Section 3.3.7(2)
	0170122150	135 ARNAZ AV, OJAI, CA 93023 C18-000874	ADU - R 1	<u> </u>			 	08/03/2018 1						09/05/201	in .				1		 	N	 	for affordability assumptions. Accessory Dwelling Unit- Please refer to County of Ventura
	7000150490	9549 COTHARIN RD, MALIBU, CA 90265 . C13-001252	SPD 0 SPD 0	<u> </u>			ļ <u>.</u>							1 10/01/201 1 06/15/201	<u> </u>		}				ļ	<u>N</u>	ļ	Housing Element Section 3.3.7(2) for affordability assumptions.
	2060315355 0180102375 8000280065	\$649 COTHARIN RD MALIBU, CA \$0285 (C13-001-25) 300 HIGH-LAND DR, CONARD, CA \$0035 (C17-001-24) 314 HIGH-LAND DR, CONARD, CA \$0035 (C17-001-24) 320 S LA LUNA AV, CUAI, CA \$0023 (C18-000042) 446 N MEDEA CREEK LN, OAK	SFD 0 SFD 0 SFD 0 MDU R 1		::::::::		<u> </u>	02/05/2018/1					1	1 06/15/201 1 06/15/201 1 05/16/201 06/15/201						i	<u> </u>	N	j	
		CREEK LN, OAK PARK, CA 91377 144 N MEDEA CREEK LN, OAK									į													Accessory Dwelling Unit- Please refer to County of Ventura Housing Element Socion 3.3.7(2) for affordability assumptions.
	1530130235 0170250170	BADE CS 91577 431 ALOSTA DR. CAMARILLO, CA 93010 C18-000333 516 EL SOL AV, CJAL, CA 93023 C18-000785	SFD O ADU R					03/28/2018 1 08/16/2018 1		 	-		<u> </u>	1 11/16/201 12/17/201	ķ				 		<u> </u>	N N	}	Accepton Dunillos Link, Planto
																		<u>. j</u>			<u> </u>			refer to Country of Ventura Housing Element Section 3.3.7(2) for affordability assumptions.
		11586 N OAKCREST C16-000919 AV, OJAL, CA 93023 11583 OAKCREST AV, OJAL, CA	seu (O											1 01/25/201	s-1							2N		
	0320221275 5940020285 0610090230	AV. O/AL/CA. 1156 N O AKKREST AV. O/AL/CA 98223 . C17/001203 16616 LAPEYKE RD, MOORPARK, CA 9302 C16/000402 405 PROSPECT ST, OAK VIEW, CA 9302 C-C17/001040 12135 CHUMASH RD, VENTURA COUNTY (C18/000203	(\$FD 0 SFD 10 SFD 10					06/11/2018/1					}	1 02/23/201 1 08/23/201 1 02/13/201	(i) (d)					,	<u>}</u>	N N N	}	
	0300230105	12135 CHUMASH RD, VENTURA COUNTY, C18-000828	ADU R		1			05/11/2018/1				1		11/20/201	3.1							"		Accessory Dwelling Unit- Please refer to County of Ventura Housing Element Section 3.3.7(2)
	5050030080	4235 HTCH BL, C18-000802 MOORPARK, CA	ADU R	 				04/25/2018 1						10/11/201	dr						<u></u>	<u></u>		for affordability assumptions. Accessory Dwelling Unit-Please refer to County of Ventura
	1100370225	4237 HITCH BL, CA 6867 LA CUMBRE RD, SOMIS, CA 93066 C17-001142	ADU R	ļ									ļ	03/22/201	19				ļ		<u> </u>	N		Housing Element Section 3.3.7(2) for affordability assumptions. Accessory Dwelling Unit- Please
											j										<u> </u>			refer to Country of Ventura Housing Element Section 3.3.7(2) for affordability assumptions.
	6350062015	1162 GADIZ DR, SIMI VALLEY, CA 93065 C18-000738	ADU R		1			06/29/2018/1				1		11/13/201	311							N		Accessory Dwelling Unit- Please refer to County of Ventura Housing Element Section 3.3.7(2)
	1630210180 6730160300	3056 VENTAVO RD, MOORPARK, CA 9302 C17-000989 1094 KATHLEEN DR, CA C17-000890	SFD 0 SFD 0	- 			<u> </u>							1 03/26/201 1 09/11/201	Q.		}		-} -	}		N.	<u>.</u>	for affordability assumptions.
	6950110445 8500171175 8500052055	HIS BELL CANYON RD, WEST HILLS, CA SCIE-00089 2100 TRENTHAM, THOUSAND CARS, CA 9C18-00028 26 APPALOSA IN, WEST HILLS, CA 95C18-00028 208 BELL CANYON RD, WEST HILLS, CA 95C18-000781 HISS NORTHRIDGE RS, SOMIS, CA. CTIE-000246	SFD 0 SFD 0 SFD 0 SFD 0					03/09/2018 1						1 08/27/201 1 08/27/201 1 10/22/201 1 04/09/201	i i				· ·		ļ	N		
	E20000012E	11100 POCKY HIGH CA 1016-001364	ern o	-;					i					1 04/11/201	(;;		}			}		&	<	
	6950130430 8500071455 8500111385	TST RIMROCK DR. WESTLAKE VILLAGE. GCT6-001-26. 42 UPPER LAKE RD. CA. (C16-001-24. 20 STAGE COACH RD. WEST HILLS, CA 9-01-7-00017. 136 BELL CANYON RD. WEST HILLS, CA 9-01-7-001-194. 3425 DTCH RD. SIMI VALLEY, CA 90063. 1C17-001-589. 2509 CALBOURNE IN, THOUSAND CARS, C18-000-60.	SFD 0 SFD 0 SFD 0												1		}		}			N N		
	6950400045	2931 CALBOURNE LN, THOUSAND OAKS, C18-000461	SFD 0	.ii			ļ	03/01/2018 1 02/28/2018 1 03/01/2018 1					4	1 07/31/201 1 08/06/201 1 08/06/201 1 08/06/201							ļ	% 		
	8500032155 6630184035	283 BELL CANYON RD, WEST HILLS, CA 9'C17-000BS3 1082 CAMINO FLORES, THOUSAND OAKS C17-000789	SFD (O ADU R	<u> </u>				04/06/2018/1						1 08/28/201 08/31/201	9							N		Accessory Dwelling Unit- Please
	0560243125	50 N.MAN/ST. PIRU, CA 95015 C-17-000264 007-1-18-40-5T, PIRU, CA 95015 C-18-000-US	24	. <u></u>				06/26/2018/3					ļ	08/01/201	63						ļ	N		refer to County of Ventura Housing Element Section 3.3.7(z) for affordability assumptions.
	1320131043	CAMARILLO, CA	24 0 ADU R		3			06/26/2018/3						05/21/201 10/24/201	13 1-1							N N		Accessory Dwelling Unit- Please refer to County of Ventura
		83010 39 RAMONA PL, CAMARILLO, CA		<u> </u>							<u> </u>		<u> </u>								<u>.</u>	<u> </u>		Housing Element Section 3.3.7(2) for affordability assumptions.
	uszuzz2105 0290070120 1100040360 0400030055	291 BOMMARK DR, CJAL CA C16-00183 4749 GRAND AV. CJAL CA 93023 (C16-001243 625 BRADLEY RD, SOMIS, CA 93065 (C16-001-07 11990 KOEMISTEIN RD, SARTA PAULA, VETG-9403984 32 LOCUST AV, OAK PARK, CA 91377 (C18-000145	SFD					09/04/2018/1 01/29/2018/1		<u> </u>		i,	<u> </u>	1 01/25/201 1 05/17/201 1 02/07/201 10/25/201	id id		}		}		·	IN IN IN IN		
	8000101165	32 LOCUST AV, OAK PARK, CA 91377 C18-000145	ADU R		1			01/29/2018 1						12/28/201	8.1	1						N		Accessory Dwelling Unit- Please refer to County of Ventura Housing Element Section 3.3.7(2)
	6630031205	962 CAMINO FLORES, THOUSAND OAKS, C17-000505	ADU R							†		1		05/24/201	i9				1		 	N I	 	for affordability assumptions. Accessory Dwelling Unit-Please refer to County of Ventura
	6730070170	189 HEAVENLY C18-000651 VALLEY RD,	ADU R	ļļ	1		ļ	05/30/2018 1		ļi			ļ	10/10/201	i9				ļ		ļ	N		Housing Element Section 3.3.7(2) for affordability assumptions.
		VALLEY RD, NEWBURY PARK, CA 91320 183 HEAVENLY																			:			Accessory Dwelling Unit- Please refer to County of Ventura Housing Element Socion 3.3.7(2) for affordability assumptions.
	0600440115 0600082610	MAIJ FY RD, CA 5498 RINCON BEACH PARK DR, VENTURAC17-000914 6698 BREAKER WY, VENTURA, CA 93001 C08-000575	srb (6 srb (6											1 06/11/201	ä		- 1					N N	i	
	0110250365 6630111055	12784 BLUE HERON CL QJAJ, CA 93023 C18-000325 843 CALLE YUCCA, THOUSAND GAKS, CAC16-001423 432 LAGUNA TR, SIMI VALLEY, CA 93065 C17-000844	SFD O					usun/2018(1						04/19/201	ii	}			+			N N		ACCESSORY LIMITED CITIES PRESSED refer to County of Montess Acceptancy Display Lief. Blooms
	663003433E	762 CAMINO LAS CONCHAS, THOUSAND (C17-000560	Panu Se	<u> </u>									ļ	01/22/201					<u> </u>		ļ	N		refer to Courty of Ventura Housing Element Section 3.3.7(2) for affordability assumptions.
	1220													U1;22/201										Accessory Dwelling Unit- Please refer to County of Ventura Housing Element Section 3.3.7(2) for affordability assumptions.
	5030010210 0080120175 1100370175	9952 STOCKTON RD. MOORPARK, CA 939C17-001255 12000 SANTA ANA RD. VENTURA COUNTY-CO9-000556 5975 LA CUMBRE RD, SOMIS, CA 93066 C17-000532	MH 70 SFD 30 ADU R			·	ļ 			<u> </u>	i		ļ	04/19/201 1 10/04/201 06/05/201	iri iri			·			<u> </u>	N N N	ļ	Accessory Dwelling Unit- Please
																					•			Accessory Dwelling Unit-Please refer to County of Ventura Housing Element Section 3.3.7(2) for affordability assumptions.
	5030060165 5030040195	6436 GRIMES CANYON RD, MOORPARK, (C18-000472 8868 STOCKTON, CA C16-000788	MH IO 1 ADU R					02/21/2018 1			;			05/15/201 08/23/201								N N		Accessory Dwelling Unit- Please refer to County of Ventura
	0140090665	1729 LADERA RD. C18-000468 35 RANCHERO RD, WEST HILLS, CA 9130/C17-000916	ADO iR	<u> </u>				04/27/2018/1		ļ		1		11/29/201	į.		}		ļļ		ļ	N .	ļ	Housing Element Section 3.3.7(2) for affordability assumptions.
	8500071085	35 RANCHERO RD, WEST HILLS, CA 91307C17-000918	AGU R									1		02/14/201	19						· · · · · · · · · · · · · · · · · · ·	N		Accessory Dwelling Unit- Please refer to County of Ventura Housing Element Section 3.3.7(2)
	0290070050	1046 MC ANDREW RD, OJAJ, CA 99023 C18-000846	A00 R	 	1		 	05/17/2018/1		 		·····		12/10/201	in .				 		ļ	N	<u> </u>	Housing Element Section 3.3.7(2) for affordability assumptions. Accessory Dwelling Unit- Please refer to County of Ventura
	0190061090	W75 RANCHO DR, C18-000550	ADU P	ļļ		ļļ	ļļ	04/05/2018 (1		ļļ			ļ	08/22/201	111				 		ļ	ļ	 	Housing Element Section 3.3.7(2) for affordability assumptions. Accessory Dwelling Unit- Please
		OJAI, CA 93023 879 RANCHO DR, OJAI, CA 93023		<u>i.</u> i							_				<u> </u>						<u> </u>			refer to County of Ventura Housing Element Section 3.3.7(2) for affordability assumptions.
of LIC	'D tob	les has been pre	dotorminad on	مالم	اده ما	Lb., LICE	`			•	-		•						······································	~	*	······	***************************************	*

^{*}The formatting of HCD tables has been predetermined and locked by HCD

					Annual Buildin	g Activity Report Su		able A2	n, Entitled, P	ermits and Con	npleted Ur	its								<u> </u>													1	1					
•		Project Identifier			Unit Types		Affo	rdability by Ho	usehold Inco	omes - Complet	ed Entitle					Afforda	ability by Ho	usehold Inco	mes - Building Permits						Affo	rdability by F	lousehold In	comes - Certifi	cates of Occup				Streamlining	Infill	and/	or Deed Rest		Housing without Financi Assistance or Deed Restrictions	Affordability of Deed Restriction
		1			2 3						1	5		6	7		:				8	9	10							11 Certificates of	# of Units	13	14	15	16	•	17	For units affordable without	19
Prior APN*	Current APN	Street Address	Project Name* Loc	cal Jurisdiction Tracking ID*	Unit Category (SFA,SFD,2 to 4,5+,ADU,MH) R=Rer O=Ow	Nerry Low- Income Deed Restricted	Very Low- icome Non Deed Restricted	ow-Income Deed No Restricted Re	Income Mo n Deed Inco stricted Re	derate- me Deed Incom stricted Deed Re	e Non estricted	Above Entitlen Moderate- Income Entitlen Date App		of Units issued Entitlements	Very Low- Income Deed Restricted	Very Low- Income Non Deed Restricted	Low- Income Deed Restricted	Low- Income Non Deed Restricted	Moderate- Income Deed Income No Restricted Deed Restric	n Moderate ted Income	Building Permit Date Issued		very Lo Income I Restric	Deed Deed Restric	Non Deed Restricted	Non Deed Restricted	Moderate- Income Deed Restricted	Moderate- Income Non Deed Restricted	Above Moderate- Income	Occupancy or other forms of readines (see instructions)	issued Certificates of Occupancy or other forms of readiness	How many of the units were Extremely Low Income?*	Was Project <u>APPROVED</u> using GC 65913.4(b)? (SB 35 Streamlinin Y/N	Infill Units? Y/N°	Assistance i for Each Dev (see instru	Programs E velopment uctions) (s	Deed Restriction Type (see instructions)	financial assistance or deed restrictions, explain how the locality determined the units were affordable (see instructions)	Term of Affordabilit Deed Restriction (yr (if affordable in perpi
6630	30091035	772 CAMINO SANTOS REYES, THOUSAND OAKS, CA 91360	C18-C	000281	ADU R						1	01/	/09/2018.1							1	03/12/2	018.1											N					Accessory Dwelling Unit- Pleas refer to County of Ventura	
6630	30093135	774 CAMINO SANTOS REYES, CA 437 CALLE YUCCA, T	HOUSAND OAKS, CAC18-0	000615	ADU R							05/	/29/2018 1				<u>.</u>			1	11/28/2	018.1						<u> </u>					N	ļ				Housing Element Section 3.3.7(for affordability assumptions. Accessory Dwelling Unit- Pleas	
1630	30010560	5990 WORTH WY, CAMARILLO, CA	C183	000734	.00 R												: : :	<u> </u>		1	06/29/2	518.1	-					<u> </u>					N .					refer to County of Ventura Housing Element Section 3.3.7(for affordability assumptions. Accessory Dwelling Unit- Pleas	in .
66.0	30122065	93012 5998 WORTH WY, CAMARILLO, CA 93012 751 Camino Durango.	Proposant Clairs SV18	8-0005	.no							01/	naman				<u>.</u>				01/16/2	na -						<u> </u>					- Sv					refer to County of Ventura Housing Element Section 3.3.7(for affordability assumptions.	2)
			IAI, CA 93023 SV18		ini e																08/31/2								ļ				<u></u>					Accessory Dwelling Unit- Pleas refer to County of Ventura Housing Element Section 3.3.7(for affordability assumptions.	
			IEW, CA 93022 SV18										/15/2018/1				; ; ;				03/15/2							<u>.</u>	ļ			<u>.</u>	<u></u>	ļ				Accessory Dwelling Unit- Pleas refer to County of Ventura Housing Element Section 3.3.7(for affordability assumptions.	(2)
			N, CA 93023 SV18		1							031									03/09/2					<u>.</u>			ļ			<u>.</u>	<u>[</u>	ļ				Accessory Dwelling Unit- Pleas refer to County of Ventura Housing Element Section 3.3.7(for affordability assumptions. Accessory Dwelling Unit- Pleas	(2)
	30091035		CAMARILLO, CA 9301C16-C		in in	_										ļ	<u>.</u>				1031/2	118.1				ļ						<u> </u>	<u></u>	ļ	ļ			refer to County of Ventura Housing Element Section 3.3.7(for affordability assumptions.	(2)
	70083110	265 LOMITA AV, OJAI		000382	ino #												; ; ;				02/20/2	1184					ļ	<u>.</u>										Accessory Dwelling Unit- Pleas refer to County of Ventura Housing Element Section 3.3.7(for affordability assumptions.	(2)
					ini a												 				i							<u>.</u>		 								Accessory Dwelling Unit- Pleas refer to County of Ventura Housing Element Section 3.3.7(for affordability assumptions. Accessory Dwelling Cris. Pleas	
0340 1100 1520 0310	40132065 30072050 20160195 10092075	175 PARK AV, CAK V 8267 STOCKTON RD, 100 ENCINO AV, CAN 285 RIVERSIDE RD, C	EW, CA 93022 C17-0 MOORPARK, CA C17-0 ARILLO, CA 93010 C17-0 AK VIEW, CA 93022 C17-0	001038 001074 001217 001341	100 R 100 R 100 R						1	08/	/31/2018/1				((1	09/14/2 10/17/2 09/20/2 03/22/2	018 1	***********							(N N N					Accessory Dwelling Unit - Piess Accessory Dwelling Unit - Piess Accessory Dwelling Unit - Piess	
0170	70084100		DJAI, CA 93023 C17-0		ūu e								}				<u>.</u>				04/17/2							<u>.</u>				<u>.</u>		ļ 				refer to County of Ventura Housing Element Section 3.3.7(for affordability assumptions.	
6110	10090245		, SIMI VALLEY, CA 93C184		iou k							1 03/	/21/2018/1				ļ 				1 03/28/2	018.1						ļ					,					Accessory Dwelling Unit- Pleas refer to County of Ventura Housing Element Section 3.3.7(for affordability assumptions. Accessory Dwelling Unit- Pleas	
0341	40101145	260 HIGH ST, OAK VII	EW, ČA 93022 Č18-0	000107	iou r							1 01/	i04/2018/1								1 10/17/2	018,1						ļ				ļ						refer to County of Ventura Housing Element Section 3.3.7(for affordability assumptions.	(2)
0560	50030150	837 PARK, FILLMORE		000115	NDÚ R							1 07/	/16/2018/1			ļ	; ; ;	<u>.</u>			1 09/17/2	518.5					ļ	<u> </u>	ļ			ļ	en .					refer to County of Ventura Housing Element Section 3.3.7(for affordability assumptions. Accessory Dwelling Unit- Pleas	(2)
8000	00133125		LN, OAK PARK, CA 9 C18 C		NDU R							1 05/	/15/2018 1								1 06/20/2							<u> </u>					N .					refer to County of Ventura Housing Element Section 3.3.7(for affordability assumptions.	(2)
0560	50114160	475 RIVER ST, FILLMI	DRE, CA 93015477 RPC18-0	000355	NDU R											ļ	ļ	ļ			1 09/18/2	018 1						ļ	ļ			ļ	N.					refer to County of Ventura Housing Element Section 3.3.7(for affordability assumptions. Accessory Dwelling Unit- Pleas	(2)
010	00140035	1213 Fairview Ct	C17-0	000040	iDU R	_										ļ	ļ				_	4			J		,			03/05/2	01831	ļ	<u> </u>	ļ	ļ			refer to County of Ventura Housing Element Section 3.3.7(for affordability assumptions. Accessory Dwelling Unit- Pleas	(2)
0110	10220225 10250015	12109 LINDA FLORA I	JR, OJAI, CA 93023 C15-0 C16-0	001428	SFD O	_										ļ	ļ				_						ļ			04/24/2 06/12/2	01831	ļ	<u> </u>	ļ	ļ			refer to County of Ventura Housing Element Section 3.3.7(for affordability assumptions.	(2)
0110					ADU R												<u>.</u>									<u>.</u>				06/12/2								Accessory Dwelling Unit- Pleas refer to County of Ventura Housing Element Section 3.3.7(for affordability assumptions.	
0140 0180 0180	40030290 90102355 90170225	2325 GRIDLEY RD, O. 1234 S LA LUNA RD, 1 276 CRUZERO ST, O.	IAI, CA 93023 C16-0 DJAI, CA 93023 C17-0 IAI, CA 93023 C17-0	001383 000898 001023	SFD D MH O NDU R								}			<u> </u>											1			07/17/2 07/27/2 12/13/2	018 1 018 1 018 1		en N					Accessory Dwelling Unit- Pleas refer to County of Ventura Housing Element Section 3.3.7(for affordability assumptions.	0
0300 0460 0460	00020200 00080120 00214060	10220 REEVES RD, Q 14 S ATMORE RD, FIL 1416 BARDSDALE	UAL CA 93023 C16-0 LMORE, CA 93015 C15-0 C16-0	000415 000758 000179	iFD 0 iFD 0											ļ ļ														05/02/2 05/02/2 05/11/2	018 1 018 1 018 1		N.						~
		AV, FILLMORE, CA 93015 1420 BARDSDALE AV, FILLMORE, CA																																				Accessory Dwelling Unit- Pleas refer to County of Ventura Housing Element Section 3.3.7(for affordability assumptions.	(2)
0560 0600 0610	30200105 30440125 10041050	3543 TELEGRAPH RD 5496 RINCON BEACH 155 OLIVE ST, OAK V		000990 000350 000191	SFD O SFD O NDU R		f					02/	/13/2018/1												1				1	09/10/2 05/02/2 09/28/2	018 1 018 1 018 1		N N 1N					Accessory Dwelling Unit- Pleas refer to County of Ventura	ie
0610 0610	10041240 10181350	138 MOUNTAIN VIEW 8771 NYE RD, VENTU	ST, OAK VIEW, CA 9C15-6 RA, CA 93001 C17-0	001075 000213	iro o lbu k								}-			<u> </u>	 								1					07/30/2 05/02/2	018 1 018 1		N 1N					Housing Element Section 3.3.7(for affordability assumptions. Accessory Dwelling Unit- Pleas	
1070	70080110	15902 SOUTH MOUN	TAIN RD, VENTURA (CO9-C	000265	ūu k												ļ 											ļ		08/27/2	018 1							refer to County of Ventura Housing Element Section 3.3.7(for affordability assumptions. Accessory Dwelling Unit- Pleas	
	30140375	6953 SOLANO VERDE	DR, SOMIS, CA 9300 C144 SATICOY, CA 9300 C154 NARD, CA 93036 C154	000035	SFD 0								}-			} 												<u> </u>		09/17/2 03/22/2	0184 018 <i>0</i>		N N					refer to County of Ventura Housing Element Section 3.3.7(for affordability assumptions.	9
1440 1490	90340090 40103075 90062105	1040 HELSAM AV, OX 3468 ORANGE DR, OXNARD, CA 93036 3470 ORANGE DR, OXNARD, CA 93036	NARD, CA 93036 C15-C C18-C	000799 000368	SFD IO NDU R																									03/05/2 09/19/2	018.1 018.1		30 1)N			-		Accessory Dwelling Unit- Pleas refer to County of Ventura Housing Element Section 3.3.7(2)
1630 2060 5000	90020650 50162265 00370685	5901 WORTH WY, CA 144 TUJUNGA AV, OX 1448 TIERRA REJADI	MARILLO, CA 93012 C10-0 NARD, CA C15-0 RD, CA C16-0	000129 000949 001280	SFD O SFD O NDU R								}-			ļ !										<u> </u>	,			08/10/2 10/09/2 01/17/2		-	-65	<u> </u>				for affordability assumptions.	
5020	20032055	8306 FRUITVALE AV,	MOORPARK, CA 930 C17-0	000015	ADU R								}-			 		ļ					-					<u> </u>		08/16/2	018.9	<u></u>	N					Accessory Dwelling Unit- Pleas refer to County of Ventura Housing Element Section 3.3.7(for affordability assumptions. Accessory Dwelling Unit- Pleas	
5160	30010055	3386 CHESTNUT CT,	CAMARILLO, CA 930 C14-C	000235	ibu k																							<u>.</u>		03/07/2	018.1		100					refer to County of Ventura Housing Element Section 3.3.7(for affordability assumptions. Accessory Dwelling Unit- Pleas	
5160	30070035	11767 Presilla Rd	C174	000061	iDU R																									01/29/2	018 1							Housing Element Section 3.3.7(for affordability assumptions. Accessory Dwelling Unit- Pleas	
	s0150785	11270 E LAS POSAS I	RD, CAMARILLO, CA (C164	001344	SFD O								}				 											ļ		08/16/2			N					refer to County of Ventura Housing Element Section 3.3.7(for affordability assumptions.	0
5190 5200	30082145 30340090	2002 MARVELLA CT. 11668 SANTA ROSA I	CAMARILLO, CA 9301C17-0 RD, CAMARILLO, CA 1C17-0	000072	70 P								7				<u> </u>					1		1				<u> </u>		06/11/2 08/16/2	018.1	<u> </u>		İ	<u> </u>			Accessory Dwelling Unit- Pleas refer to County of Ventura Housing Element Section 3.3.7(for affordability assumptions.	
594 6450	40020205 50072190	RD. SIMI VALLEY, CA	C144 C174	001199 001158	SFD O SFD O				:::::			1 02/	/12/2018/1				<u> </u>	<u></u>						::: ::::		::::::	1		ļ	03/14/2 08/16/2	018 1 018 1	<u> </u>	N N	ļ				for attordacility assumptions.	+
646 648	90055010 90121650	93063 5944 OAK KNOLLS RD, VENTURA CTUINTY, CA 90090 617 KATHERINE RD, 7885 MESA DR, SIMI	SIMI VALLEY, CA 930/C14-0 VALLEY, CA 93063 C17-0	001102 000210	iFD O												<u> </u>	<u> </u>									<u> </u>	<u> </u>		10/03/2 08/16/2	018 d 018 1	<u>.</u>	Ş.						<u> </u>
6730 6940 6950	30060860 40210720 50101030	115 ACACIA RD, NEW 14729 YERBA BUENA 844 Lake Sherwood Dr	VALLEY, CA 93063 C17-6 IBURY PARK, CA 913 C15-6 RD, MALIBU, CA 902 C17-6 C15-6	000443 000408 000015	SPD G SPD G NDU R											-														08/16/2 05/08/2 08/10/2 08/16/2			N N					Accessory Dwelling Unit- Pleas refer to County of Ventura Housing Element Section 3.3.7(
695i 695i	50120030 50400055	2443 S STAFFORD RI 2953 CALBOURNE LIN	D, WESTLAKE VILLACCISO I, THOUSAND CAKS, C174	000231 000223	iFD 0																				4					09/13/2 08/16/2	018 1 018 1							for affordability assumptions.	
6950 6950	50400065 50400075 50410195 50410205 50600150	2991 CALBOURNE LN 2991 CALBOURNE LN 2439 CALBOURNE CT 2413 CALBOURNE CT 10715 YERBA BUFNA	, THOUSAND CARS, C17-C , THOUSAND CARS, C17-C	000179 000678 000677 000991	9FU 0 3FD 0 3FD 0 3FD 0 3FD 0																					.			:	08/16/2	018 1 018 1 018 1 018 1 018 1		- N				;		
8500	00141115	47 DAPPLEGRAY RD.	WEST HILLS, CA 917C15-0	000430	SFD Ö	<u>i</u>							3	·		1	·	·					····				1			09/24/2	018.1	·	N.	7		·····			1

Table B- Progress Meeting RHNA Targets

ANNUAL ELEMENT PROGRESS REPORT Housing Element Implementation

(CCR Title 25 §6202)

| Ventura County - | Unincorporated | Reporting Year | 2018 | (Jan. 1 - Dec. 31)

This table is auto-populated once you enter your jurisdiction name and current year data. Past year information comes from previous APRs.

Please contact HCD if your data is different than the material supplied here

													-			
						Table E	3									
	Regional Housing Needs Allocation Progress															
							by Affordabi									
		1			1 0111111100	· Omic locace	2					3	4			
Inc	come Level	RHNA Allocation by Income Level	2013	2014	2015	2016	2017	2018	2019	2020	2021	Total Units to Date (all years)	Total Remaining RHNA by Income Level			
	Deed Restricted	246	246	246	246										37	209
Very Low	Non-Deed Restricted	240		7	4	7	8	11				31	209			
	Deed Restricted	168										82	86			
Low	Non-Deed Restricted	100		9	12	13	5	43				02	00			
	Deed Restricted	189										67	122			
Moderate	Non-Deed Restricted	109		9	20	7	11	20				67	122			
Above Moderate		412		30	29	30	28	38				155	257			
Total RHNA		1015														
Total Units 44	•			55	65	57	52	112				341	674			

Note: units serving extremely low-income households are included in the very low-income permitted units totals

Cells in grey contain auto-calculation formulas

ANNUAL ELEMENT PROGRESS REPORT Housing Element Implementation

(CCR Title 25 §6202)

Jurisdiction	Ventura County - Unincorporated	
Reporting Year	2018	(Jan. 1 - Dec. 31)

Table D **Program Implementation Status pursuant to GC Section 65583 Housing Programs Progress Report** Describe progress of all programs including local efforts to remove governmental constraints to the maintenance, improvement, and development of housing as identified in the housing element. 1 2 3 **Status of Program** Timeframe in H.E Name of Program Objective Implementation Enforcement The Resource Management Agency (Planning, Building and Ongoing) Ongoing GPP 3.3.3-3(1) Safety, Environmental Health Divisions) will continue the enforcement of zoning, building and safety, and public health codes on a complaint or voluntary request basis. Administer Grant/Loan To the extent that Federal and State grants and local Ongoing Discontinued. This program **Programs** housing funds are available, the County Executive Office, has been phased out as the GPP 3.3.3-3(2) with the assistance of the Resource Management Agency, priority for the County will continue to administer grant/loan programs to assist Executive Office shifted to households with resolving housing health and safety code address housing for the violations (i.e., building and safety, fire, or public health). homeless. Mobile Home Park The Planning Division will continue the Mobile Home Park Ongoing Ongoing Rent Control Program Rent Control Program to ensure that the amount of space GPP 3.3.3-3(3) rent for mobile home owners does not increase more than set forth in the Mobile Home Park Rent Control Ordinance. Monitor Housing The Planning Division, with the help of other public and Ongoing Ongoing Trends private organizations, will continue to monitor Countywide GPP 3.3.3-7(1) construction and demolitions and estimate population trends. The Planning Division will also periodically assess the progress made in attaining the County's housing goals, policies, and programs. Housing figures that should be monitored and estimated include: - Housing construction and demolition by dwelling unit type and affordability category. - Housing tenure and vacancy rates. - Population increases and distribution. - Employment generation and housing demand of proposed - Number of homeless persons and their distribution. - Land available for the construction of lower- and moderateincome housing and farmworker housing. - Evaluation of General Plan housing goals, policies and programs annually as required by the Government Code.

Program Implementation Status pursuant to GC Section 65583

Housing Programs Progress Report

1	2	3	4
Name of Program	Objective	Timeframe in H.E	Status of Program Implementation
Housing Element Update GPP 3.3.3-7(2)	The Planning Division will periodically prepare an update to the Population and Housing Section of the General Plan as required by State law, to reflect the results of the periodic reassessment of the County's housing needs, objectives, and implementation programs.	Ongoing	Ongoing. The Population and Housing Section was last updated as part of the 2014-2021 Housing Element Update process. Planning Division staff will update the section again in 2021 in preparation for the 2021-2029 Housing Element Cycle.
Update Population and Dwelling Unit Forecasts GPP 3.3.3-7(3)	The County Planning Division will continue to update the population and dwelling unit forecasts of the County General Plan, in consultation with the cities, and subject to the approval of the Board of Supervisors. The County General Plan will be periodically updated to incorporate the updated forecasts and to revise County goals, policies, and programs as necessary.	Ongoing	Ongoing
Monitor Population and Dwelling Unit Growth GPP 3.3.3-2	The County Planning Division will monitor population and dwelling unit growth to evaluate consistency of actual development patterns with adopted forecasts. In cases where it appears that discretionary development would individually or cumulatively exceed the forecasts in a given subarea of the County, the Planning Division will bring the information to the attention of the decision-making body.	Ongoing	Ongoing. As part of the state mandated Annual Progress Report requirements, Planning Division staff monitors development activity throughout the unincorporated County.
Grants/Loans to resolve health and safety code violations GPP 3.3.3-4(1)	The Resource Management Agency (Planning, Building and Safety, Code Compliance, and Environmental Health Divisions) will continue to notify and direct affected code violation property owners to the County Executive Office regarding possible grants/loans to resolve health and safety code violations involving housing. To the extent that Federal and State grants and local housing funds are available, the County Executive Office will continue to provide grant assistance to lower-income households for the rehabilitation of housing units that have health and safety code violations.	Ongoing	Ongoing

Program Implementation Status pursuant to GC Section 65583

Housing Programs Progress Report

1	2	3	4
Name of Program	Objective	Timeframe in H.E	Status of Program Implementation
Build it Smart GPP 3.3.3-4(2)	The Planning Division will continue to maintain the existing "Build It Smart" information and web site to encourage energy- and resource-efficient building practices.	Ongoing	Discontinued. The "Build It Smart" program was phased out and a similar program is now being maintained by a joint powers agency called the Ventura County Regional Energy Alliance. Their website can be found here: https://www.vcenergy.org/about-us/who-we-are/
Informational Brochures for Home Rehab GPP 3.3.3-4(3)	Assemble and/or update informational brochures for the Planning and Building and Safety public counters to inform the public about the availability of financial assistance and application procedures for home rehabilitation.	Ongoing	Discontinued. Funding resources for the financial assistance program are not available, so there is no longer a need to inform the public.
	The County Executive Office will continue to administer available Federal and State grants and local housing funds in order to facilitate the development of affordable owner-occupied and rental housing for lower-income households (including extremely-low, very-low, and low-income housing), and for those households with identified special needs (e.g. farmworkers, senior citizens, mentally ill, and homeless). The County Executive Office will continue to notify other interested housing agencies and non-profit organizations annually as funding becomes available for lower-income and special needs housing.	Ongoing	Ongoing. Details of this program can be found in the 2018 County of Ventura General Plan Annual Progress Report.
funding low income housing and	The County will seek opportunities and consider applying for State and Federal monies that support extremely-low, very-low, and low-income housing construction and rehabilitation. Funding opportunities will be promoted to the development community by regularly updating and maintaining information on the County's web page. The County will prioritize funding considerations for projects that serve extremely-low income housing construction.	Ongoing	Ongoing. The County Executive Office administers funding opportunities. However, funding opportunities are promoted through stakeholder email lists rather than posted on a web page.
Support Area Housing Authority GPP 3.3.3-5(3)	The County will encourage and continue to support the Area Housing Authority with administering subsidies to eligible lower income households for renting affordable housing.	Ongoing	Ongoing. The County Executive Office works with the Area Housing Authority, but does not administer subsidies.

Program Implementation Status pursuant to GC Section 65583

Housing Programs Progress Report

1	2	3	4
Name of Program	Objective	Timeframe in H.E	Status of Program Implementation
Encourage organizations to provide loans to lower-income families GPP 3.3.3-5(4)	The County will encourage and continue to support appropriate non-profit organizations (e.g., Community Action of Ventura County and Project Understanding) in their efforts to provide loans and/or grants to lower-income individuals and families who are either homeless or at risk of becoming homeless.	Ongoing	Ongoing
Continuum of Care GPP 3.3.3-5(5)	The County will continue to support the Continuum of Care efforts to prevent and end homelessness by the following efforts: - Annually survey the number of homeless persons in the County; - Seek feasible and effective strategies to prevent homelessness and house homeless persons and families; - Research the funding sources available to deal with homelessness; - Participate on the Interagency Council on Homelessness to implement the 10-Year Strategy to End Homelessness for Ventura County.	Ongoing	Ongoing. Details of this program can be found in the 2018 County of Ventura General Plan Annual Progress Report.
Interagency Council on Homelessness GPP 3.3.3-5(6)	The County Executive Office will continue to actively participate in the Ventura County Interagency Council on Homelessness and collaborate with each of the cities within Ventura County to facilitate the implementation of the 10-Year Strategy to End Homelessness for Ventura County.	Ongoing	Ongoing. The County Executive Office is part of the Ventura County Continuum of Care. Details of this program can be found in the 2019 County of Ventura General Plan Annual Progress Report.
Residential High Density GPP 3.3.3-5(7)	The Planning Division will encourage and support the development of lower income housing for extremely low-income, very low income and low-income households on the Residential High Density (RHD) zoned parcels by continuing to facilitate the expedited, non-discretionary processing of residential development applications.	Ongoing	Ongoing.
Farmworker Housing Complexes GPP 3.3.3-5(8)	The Planning Division, in consultation with farmworker housing organizations, will evaluate development standards applicable to discretionary farmworker complexes and, if warranted to facilitate farmworker complexes, will adopt new or amend existing development standards.	2015-2016	Ongoing. Scheduled for completion at the end of 2019.

Program Implementation Status pursuant to GC Section 65583

Housing Programs Progress Report

1	2	3	4
Name of Program	Objective	Timeframe in H.E	Status of Program Implementation
Accessory Dwelling Units GPP 3.3.3-5(9)	The Planning Division will pursue the following action to promote the construction of accessory dwelling units for lower-income households: - Seek funding for a program that would solicit, assemble and distribute preapproved building plans for accessory dwelling units.	2014-2015	Completed. Standardized plans were developed by the County Building and Safety Division for 700 sq. ft., 900 sq. ft. and 1,200 sq. ft. dwelling units and made available to the public in 2018.
Accessory Dwelling Units GPP 3.3.3-5(9)	As regulations change, update informational brochures and/or website information that describe the process for obtaining permits for accessory dwelling units.	Ongoing	Completed. The Accessory Dwelling Unit ordinance was updated for both the Non- Coastal and Coastal Zoning Ordinance in 2018 pursuant to new state laws. All associated webpages and brochures were updated as a result of the ordinance updates.
Inclusionary Housing GPP 3.3.3-5(10)	The Planning Division will prepare and bring forward for the Board of Supervisor's consideration amendments to the Non-Coastal and Coastal Zoning Ordinances that would require residential development projects of 10 or more dwelling units to provide lower income residential units.	2015-2016	Ongoing. This program was pending resolution of a court case. With the passage of AB1505 in 2018, this program is scheduled for completion in 2020.
Senior Citizen Housing GPP 3.3.3-5(11)	The Planning Division will evaluate senior citizen housing needs and potential ordinance revisions that promote the preservation and expansion of senior citizen housing countywide.	2015-2016	Ongoing. Preservation of senior citizen housing is being addressed through the proposal of a Senior Mobilehome Park Overlay Zone, which is scheduled to be considered by the Board of Supervisors in 2019.
Consistency with State Law GPP 3.3.3-5(12)	The Planning Division will continue to monitor State legislation regarding housing, and will submit budgetary proposals to the Board of Supervisors as necessary to amend the County General Plan and Zoning Ordinance to ensure consistency with State law.	Ongoing	Ongoing

Program Implementation Status pursuant to GC Section 65583

Housing Programs Progress Report

1	2	3	4
Name of Program	Objective	Timeframe in H.E	Status of Program Implementation
Fair Housing Program GPP 3.3.3-6	The County will continue to fund, along with the cities, the Fair Housing Program to provide counseling and referral, affirmative action, and publications relative to fair housing laws, and tenant-landlord rights.	Ongoing	Ongoing
Performance Standards GPP 3.4.1-1	As necessary, the County Planning Division shall review, amend and enforce performance standards contained within zoning regulations.	n/a	Ongoing
Monitor Commercial and Industrial Development GPP 3.4.1-2	The Planning Division will initiate a program to monitor commercial and industrial development and to estimate current employment levels.	n/a	The 2020 General Plan Update will include an Economic Vitality Element and it is anticipated that programs will be developed to monitor commercial and industrial development as well as employment levels.
Housing Impact Mitigation Fee Ordinance GPP 3.4.1-3	The Planning Division will develop and process a Housing Impact Mitigation Fee ordinance for the consideration of the Board of Supervisors. Any fees collected from agricultural-related development should be set aside for only farmworker housing.	2014-15	Ongoing. No scheduled completion date at this time. There have been no projects submitted in the past five years that would have benefited from this fee.
Loan/Technical Assistance to small businesses GPP 3.4.1-4	To the extent that Federal and State grants are available, the County Executive Office will continue to administer loan and technical assistance programs to small businesses and micro-enterprise to develop new and strengthen existing economic opportunities in the County, with a focus on job creation and retention.	n/a	Ongoing

Exhibit 1: Attachment 4

HOUSING SUCCESSOR AGENCY ANNUAL REPORT REGARDING THE LOW AND MODERATE INCOME HOUSING FUND FOR FISCAL YEAR 2017-18 PURSUANT TO CALIFORNIA HEALTH AND SAFETY CODE SECTION 34176.1(f) FOR THE VENTURA COUNTY HOUSING SUCCESSOR AGENCY

This Housing Successor Agency Annual Report (Report) regarding the Low and Moderate Income Housing Funds (LMIHF) has been prepared pursuant to California Health and Safety Code Section 34176.1(f) and is dated as of December 17, 2018. This Report sets forth certain details of the Ventura County Housing Successor Agency (Housing Successor Agency) activities during Fiscal Year 2017-18 (Fiscal Year). The purpose of this Report is to provide the governing body of the Housing Successor Agency an annual report on the housing assets and activities of the Housing Successor Agency under Part 1.85, Division 24 of the California Health and Safety Code, in particular sections 34176 and 34176.1 (Dissolution Law).

The following Report is based upon information prepared by Housing Successor Agency staff and information contained within the financial records of the Low and Moderate Income Housing Fund for Fiscal Year 2017-18. This Report is prepared using the cash basis of accounting and it conforms with and is organized into sections I through XIII, inclusive, pursuant to subdivision (f) of Section 34176.1 of the Dissolution Law:

- I. Amount Received Pursuant to Section 34191.4(b)(3)(A): This section provides a total amount of funds received pursuant to Section 34191.4(b)(3)(A).
- II. Amount Deposited into LMIHF: This section provides the total amount of funds deposited into the LMIHF during the Fiscal Year. Any amounts deposited for items listed on the Recognized Obligation Payment Schedule (ROPS) must be distinguished from the other amounts deposited.
- **III. Ending Balance of LMIHF:** This section provides a statement of the balance in the LMIHF as of the close of the Fiscal Year. Any amounts deposited for items listed on the ROPS must be distinguished from the other amounts deposited.
- **IV. Description of Expenditures from LMIHF:** This section provides a description of the expenditures made from the LMIHF during the Fiscal Year. The expenditures are categorized as required by subdivision (f)(4) of Section 34176.1.
- V. Statutory Value of Assets Owned By Housing Successor Agency in LMIHF: Under the Dissolution Law (Health & Saf. Code, § 34176.1, subd. (a)(1)) and for purposes of this Report, the "statutory value of real property" means the value of properties held by the former redevelopment agency as listed on the housing asset transfer schedule approved by the Department of Finance pursuant to subdivision (a)(2) of Section 34176, the value of the properties transferred to the Housing Successor Agency pursuant to subdivision (f) of Health and Safety Code Section 34181, and the purchase price of any properties purchased by the

- Housing Successor Agency. Further, the value of loans and grants receivable is included in these reported assets held in the LMIHF.
- VI. Description of Transfers: This section describes transfers, if any, to another successor housing agency made in previous fiscal years, including whether the funds are unencumbered and the status of projects, if any, for which the transferred LMIHF will be used. The sole purpose of the transfers must be for the development of transit priority projects, permanent supportive housing, housing for agricultural employees or special needs housing.
- **VII. Project Descriptions:** This section describes any project for which the Housing Successor Agency receives or holds property tax revenue pursuant to the ROPS and the status of that project.
- VIII. Status of Compliance with Section 33334.16: This section provides a status update on compliance with Health and Safety Code Section 33334.16 for interests in real property acquired by the former redevelopment agency prior to February 1, 2012. For interests in real property acquired on or after February 1, 2012, if any, this section provides a status update on such projects.
- IX. Description of Outstanding Obligations under Section 33413: This section describes the outstanding inclusionary and replacement housing transfer obligations, if any, under Section 33413 that were outstanding at dissolution of the former redevelopment agency on February 1, 2012, along with the Housing Successor Agency's progress in meeting those prior obligations, if any, and how the Housing Successor Agency's plans to meet unmet obligations, if any.
- X. Income Test: This section provides the information required by subdivision (a)(3)(B) of Section 34176.1, or a description of expenditures by income restriction for five year period, with the time period beginning January 1, 2014, and whether the statutory thresholds have been met. However, reporting of the Income Test is not required until 2019.
- XI. Senior Housing Test: This section provides the percentage of units of deed-restricted rental housing restricted to seniors and assisted individually or jointly by the Housing Successor Agency, its former redevelopment Agency, and its host jurisdiction within the previous 10 years in relation to the aggregate number of units of deed-restricted rental housing assisted individually or jointly by the Housing Successor Agency, its former Redevelopment Agency and its host jurisdiction within the same time period. For this Report, the ten-year period reviewed is July 1, 2008 June 30, 2018.
- **XII. Excess Surplus Test:** This section states the amount of excess surplus in the LMIHF (if any), the length of time that the Housing Successor Agency has had excess surplus, and the Housing Successor Agency's plan for eliminating the excess surplus.
- XIII. Inventory of Home Ownership Units: This section provides an inventory of homeownership units assisted by the former Housing Agency or the Housing Successor Agency that are subject to covenants or restrictions or to an adopted program that protects the former Housing Agency's

investment of moneys from the Low and Moderate Income Fund pursuant to subdivision (f) of Section 33334.3 of the Health and Safety Code. The inventory includes:

- A. The number of units assisted by the former Housing Agency
- B. The number of units lost and the reason for those losses
 - C. Any funds returned to the Housing Successor Agency as part of an adopted program that protects the former agency's investment
 - D. Whether the Housing Successor Agency has contracted with any outside entity for the management of the units and, if so, their identity

This Report is to be provided to the Housing Successor Agency's governing body by December 31, 2018. In addition, this Report and the former redevelopment agency's predissolution Implementation Plans are to be made available to the public on the County's website at:

https://www.ventura.org/county-executive-office/community-development/housing-successor-agency/

I. AMOUNT RECEIVED PURSUANT TO SECTION 34191.4(b)(3)(A):

This section provides a total amount of funds received pursuant to Section 34191.4(b)(3)(A).

There were no funds received pursuant to Section 34191.4(b)(3)(A) during the Fiscal Year.

II. AMOUNT DEPOSITED INTO LMIHF DURING FISCAL YEAR 2017-18

Source	Amount
Loan Repayment: 432 Camulos Pl.	\$ 48,000.00
Loan Repayment: 961 N. Main St.	\$ 53,662.50
Interest	\$ 205.28
Total from all sources deposited in Fiscal Year	\$ 101,867.78

A total of \$101,867.78 was deposited into the LMIHF during the Fiscal Year. Of the total funds deposited into the LMIHF, a total of \$0 was held for items listed on the ROPS.

III. ENDING BALANCE OF LMIHF

Balance of LMIHF as of 6/30/18						
Subject	Balance					
Beginning Balance (As of 7/1/17)	\$ 8.27					
Add: Current Deposits (Loan Repayments)	\$ 101,662.50					
Add: Current Deposits (Interest)	\$ 205.28					
Less: Expenditures	\$ 101,685.95					
Ending Balance	\$ 190.10					

At the close of the Fiscal Year, the ending balance in the LMIHF was \$190.10, of which \$0 is held for items listed on the ROPS. The beginning balance represents prior year earned interest.

IV. DESCRIPTION OF EXPENDITURES FROM LMIHF

During fiscal year 2017-18 \$101,685.95 was returned to the County of Ventura's Auditor-Controller for disbursement back to the taxing entities. This amount reflects the \$48,000.00 loan repayment for 432 Camulos Place, \$53,662.50 loan repayment for 961 North Main Street and \$23.45 of earned interest.

V. STATUTORY VALUE OF ASSETS OWNED BY HOUSING SUCCESSOR AGENCY IN LMIHF

Under the Dissolution Law and for purposes of this Report, the "statutory value of real property" means the value of properties held by the former redevelopment agency as listed on the housing asset transfer schedule approved by the Department of Finance pursuant to subdivision (a)(2) of Section 34176, the value of the properties transferred to the Housing Successor Agency pursuant to subdivision (f) of Section 34181 of the Health and Safety Code, and the purchase

price of any properties purchased by the Housing Successor Agency. The value of any loans and grants receivable is also included in the calculation of these reported assets held in the LMIHF.

The following summarizes the statutory value of assets owned by the Housing Successor Agency on July 1, 2018 (the LMIHF currently includes no real property assets):

Asset Category Loans	Statutory Value
Home Loans (14 Loans)	\$652,513.85
Less: Home Loans Forgiven	<65,833.03>
Less: Home Loans Repaid	<101,662.50>
Total Statutory Value of Assets Owned by Housing Successor Agency (12 Loans)	\$485,018.32

VI. DESCRIPTION OF TRANSFERS

This section describes transfers, if any, to another successor housing agency made in the previous fiscal year(s).

No LMIHF transfers were made during the fiscal year.

VII. PROJECT DESCRIPTIONS

This section describes any project for which the Housing Successor Agency receives or holds property tax revenue pursuant to the ROPS and the status of that project.

The Housing Successor Agency does not receive or hold property tax revenue pursuant to the ROPS.

VIII. STATUS OF COMPLIANCE WITH SECTION 33334.16

Section 34176.1 provides that Section 33334.16 does not apply to interests in real property acquired by the Housing Successor Agency on or after February 1, 2012; however, this Report presents a status update on any projects related to such real property.

With respect to interests in real property acquired by the former Housing Agency prior to February 1, 2012, the time periods described in Section 33334.16 shall be deemed to have commenced on the date that the Department of Finance approved the property as a housing asset in the LMIHAF; thus, as to real property acquired by the former Housing Agency and now held by the Housing Successor Agency in the LMIHAF, the Housing Successor Agency must initiate activities consistent with the development of the real property for the purpose for which it was acquired within five years of the date the DOF approved such property as a housing asset.

No property was acquired by the Housing Agency using LMIHF prior to February 1, 2012.

The following provides a status update on properties acquired by the Housing Successor Agency using LMIHF on or after February 1, 2012:

No property was acquired by the Housing Successor Agency using LMIHF on or after February 1, 2012.

IX. DESCRIPTION OF OUTSTANDING OBLIGATIONS PURSUANT TO SECTION 33413

Replacement Housing: According to the Redevelopment Implementation Plan adopted by the County of Ventura Redevelopment Agency on August 7, 2007, no Section 33413(a) replacement housing obligations were transferred to the Housing Successor Agency. The former redevelopment agency's Implementation Plans are posted on the County's website at http://www.ventura.org/county-of-ventura-rda-in-piru/housing-successor-agency-to-the-former-redevelopment-agency.

There are no replacement housing obligations.

Inclusionary/Production Housing. According to the Redevelopment Implementation Plan adopted by the County of Ventura Redevelopment Agency on August 7, 2007, no Section 33413(b) inclusionary/production housing obligations were transferred to the Housing Successor Agency. The former redevelopment agency's Implementation Plans are posted on the County's website at http://www.ventura.org/county-of-ventura-rda-in-piru/housing-successor-agency-to-the-former-redevelopment-agency.

There are no inclusionary/production obligations.

X. EXTREMELY-LOW INCOME TEST

Subdivision (a) of Section 34176.1 provides that the Housing Successor Agency must require at least 30% of the LMIHF to be expended for development of rental housing affordable to and occupied by households earning 30% or less of the area median income (AMI). If the Housing Successor Agency fails to comply with the Extremely-Low Income requirement in any five-year report, then the Housing Successor Agency must ensure that at least 50% of the funds remaining in the LMIHF be expended in each fiscal year following the latest fiscal year following the report on households earning 30% or less of the AMI until the Housing Successor Agency demonstrates compliance with the Extremely-Low Income requirement. This information is not required to be reported until 2019 for the 2014 – 2019 period.

The Housing Successor Agency has not expended any funds.

XI. SENIOR HOUSING TEST

The Housing Successor Agency is to calculate and report the percentage of units of deed-restricted rental housing restricted to seniors and assisted by the Housing Successor Agency, the former redevelopment agency and/or the County of Ventura within the previous 10 years in relation to the aggregate number of units of deed-restricted rental housing assisted by the Housing Successor Agency, the former redevelopment agency and/or County of Ventura within the same time period. If this percentage exceeds 50%, then the Housing Successor Agency cannot expend future funds in the LMIHF to assist additional senior housing units until the Housing Successor Agency or City assists and construction has commenced on a number of restricted rental units that is equal to 50% of the total amount of deed-restricted rental units.

The following table provides the information required for this report on the Housing Successor Agency's Senior Housing Test for the 10-year period of July 1, 2008 – June 30, 2018.

10	r Housing Test I-Year Test 08 – June 30, 2018
# of Assisted Senior Rental Units	0
# of Total Assisted Rental Units	0
Senior Housing Percentage	0%

XII. EXCESS SURPLUS TEST

Excess Surplus is defined in subdivision (d) of Section 34176.1 as "an unencumbered amount in the account that exceeds the greater of one million dollars (\$1,000,000) or the aggregate amount deposited into the account during the [Housing Successor Agency's] preceding four fiscal years, whichever is greater."

Year	FY 2	013-14	FY	2014-15	FY 2	015-16	FY	2016-17	gate of or FY's	FY 2017-18
Beginning Balance	\$ 13	3,536.86	\$	13,584.52	\$	8.17	\$	8.24		\$ 8.27
Add: Deposits	\$	47.66	\$	30.13	\$	0.04	\$	0.06	\$ 77.89	\$ 101,867.78
Less: Expenditures	\$	<0.00>	\$ <	13,606.48>	\$	<0.00>	\$	<0.00>		\$ <101,685.95>
Ending Balance	\$ 13	3,584.52	\$	8.17	\$	8.21	\$	8.27		\$ 190.10

As provided in subdivision (d) of Section 34176.1, the greater of \$1,000,000.00 or the aggregate of deposits during the preceding four fiscal years is used to calculate excess surplus. Since the aggregate of deposits during the preceding four fiscal years is \$77.89, \$1,000,000 will be used to calculate excess surplus.

The current unencumbered amount in the account is \$190.10 as of June 30, 2018, which is below the Housing Successor Agency's basis of \$1,000,000. Therefore, there is no excess surplus.

XIII. Inventory of Home Ownership Units

This section provides and inventory of homeownership units assisted by the former Housing Agency or the Housing Successor Agency that are subject to covenants or restrictions or to an adopted program that protects the form Housing Agency's investment of moneys from the Low and Moderate Income Fund pursuant to subdivision (f) of Section 33334.3 of the Health and Safety Code.

The inventory includes:

- A. The total number of units assisted by the former Housing Agency or the Housing Successor Agency 12 units
- B. The total number of homeownership units lost to the Housing Successor Agency's portfolio between July 1, 2017, and June 30, 2018, along with the reasons for those losses:

Current Year Losses (July 1, 2017, through June 30, 2018)

Number of Units	Reason for Loss	Amount Returned	Loss Date
1	Unit Sold	\$ 48,000.00	11/29/17
1	Unit Sold	\$ 53,662.50	1/11/18
Total Units Lost: 2		\$ 101,662.50	Total

- C. No funds returned to the Housing Successor Agency during the fiscal year are part of an adopted program that protects the former agency's investment.
- D. The Housing Successor Agency has not contracted with any outside entity for the management of the units.

ACTIONS NEEDED

This report and an independent financial audit of the Low and Moderate Income Housing Fund must be presented to the Housing Successor Agency's governing body within six months of the end of the previous fiscal year. The independent financial audit is included as part of the County of Ventura's Comprehensive Annual Financial Report.

This report and the former redevelopment agency's Implementation Plans are posted on the County's website at:

https://www.ventura.org/county-executive-office/community-development/housing-successor-agency/