



Ventura County, California Resource Management Agency GIS Development & Mapping Services Map created on 03-11-2019



County of Ventura
Notice of Preparation of an EIR
PL17-0154
Attachment 1 - Maps



Disclaimer: This Map was created by the Ventura County Resource Management Agency, Mapping Services - GIS which is designed and operated solely for the convenience of the County and related public agencies. The County does no twarrant the accuracy of this mapand no decision involving a risk of economic loss or physical injury should be made in reliance thereon.








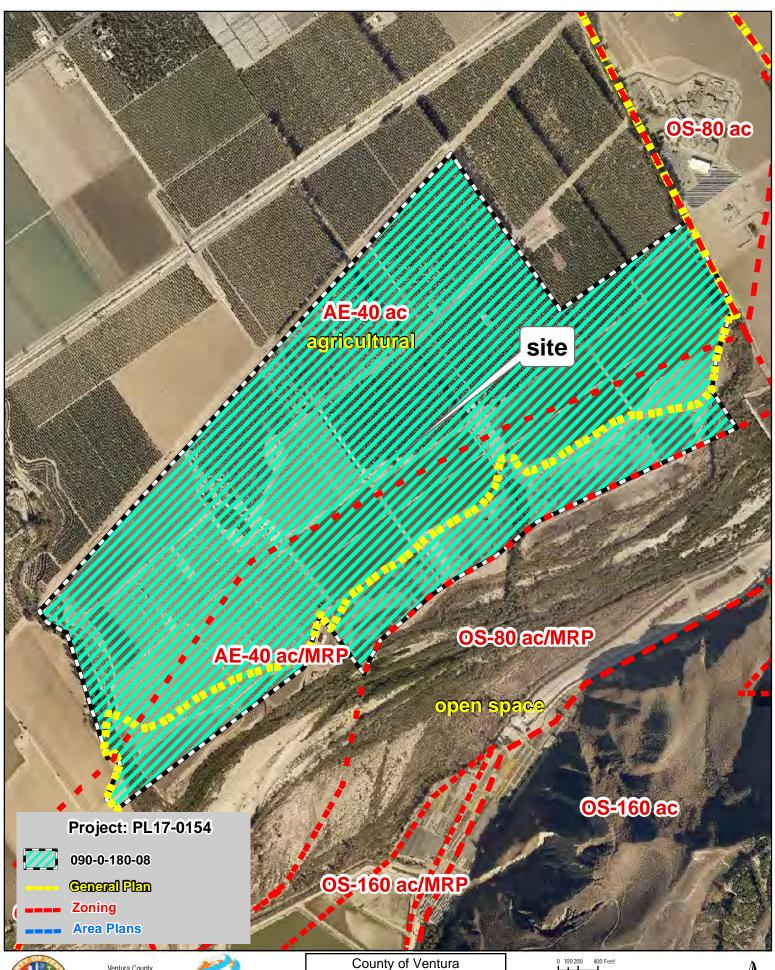
Ventura County Resource Management Agency Information Systems GIS Services Map created on 03-11-2019 Source: Pictometry: 2018



County of Ventura
Notice of Preparation of an EIR
PL17-0154
Maps



Disclaimer: this map was created by the Ventura County Resource Management Agency Information Systems GIS, which is designed and operated solely for the convenience of the County and related public agencies. The County does not warrant the accuracy of this map and no decision involving a risk of economic loss or physical injury should be made in reliance therein





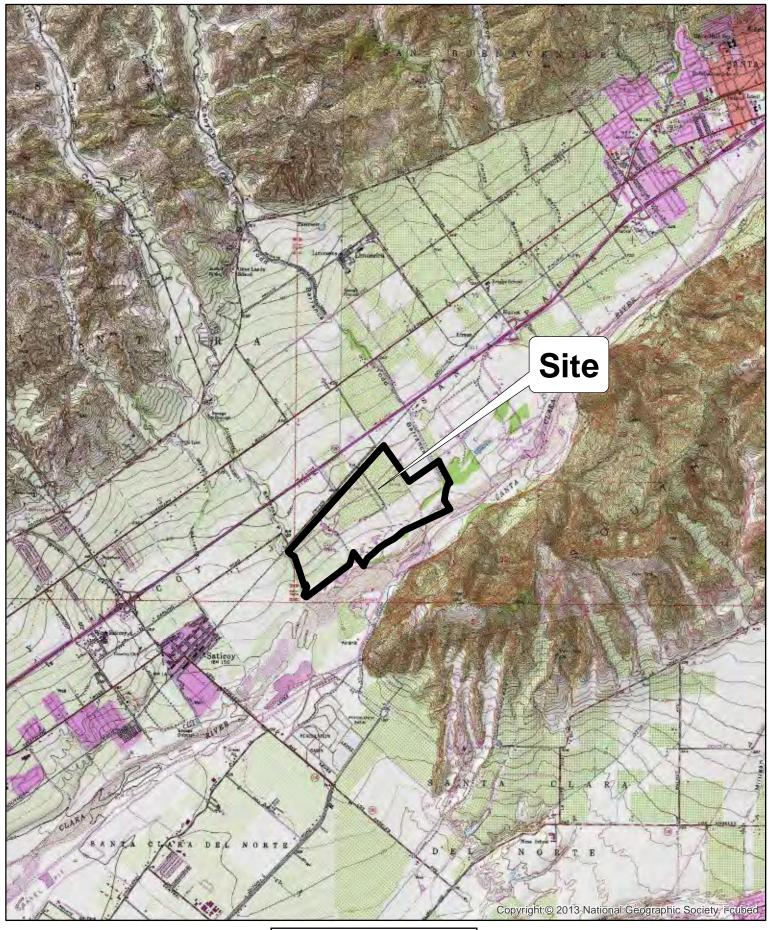
Ventura County
Resource Management Agency
Information Systems GIS Services
Map created on 03-11-2019 Source: Pictometry: 2018



County of Ventura Notice of Preparation of an EIR PL17-0154 Maps



Disclaimer: this map was created by the Ventura County Resource Management Agency Information Systems GIS, which is designed and operated solely for the convenience of the County and related public agencies. The County does not warrant the accuracy of this map and no decision involving a risk of economic loss or physical injury should be made in reliance therein





County of Ventura
Resource Management Agency
GIS Development & Mapping Services
Map created on 09-11-2018
Source: Santa Paula, Saticoy U.S.G.S.
7.5 Minutes Quadrangle
Contour Interval = 20 ft



County of Ventura Notice of Preparation of an EIR PL17-0154 Maps 0 1,0002,000 Feet



Disclaimer: This Map was created by the Ventura County Resource Management Agency, Mapping Services - GIS which is designed and operated solely for the convenience of the County and related public agencies. The County does no twarrant the accuracy of this mapand no decision involving a risk of economic loss or physical injury should be made in reliance thereon.

