# Phase II Historic Resources Report Agromin Commercial Organics Processing Operation, Edwards Ranch Road, Santa Paula

19 May 2017

## **Prepared for:**

Sespe Consulting, Inc. 374 Poli Street, Suite 200 Ventura, California 93001

### **Prepared by:**



■ 1328 WOODLAND DRIVE ■ SANTA PAUL

County of Ventura
Notice of Preparation of an EIR
PL17-0154
Attachment 13 - Phase II Historic
Resources Report

#### **Executive Summary**

This report was prepared for the purpose of assisting the County of Ventura in their compliance with the California Environmental Quality Act (CEQA) as it relates to historic resources, in connection with the construction of a new Commercial Organics Processing Operation facility in an unincorporated area of Ventura County, near the City of Santa Paula. [Figure 1]

This property was determined to be a contributor to two, NRHP eligible historic districts on the basis of a survey completed by the County of Ventura in 1996. An adjacent property is a designated Ventura County Historic Landmark. This Phase II report assesses whether the proposed project will have a significant adverse impact on these districts and the designated landmark.

This report was prepared by San Buenaventura Research Associates of Santa Paula, California, Judy Triem, Historian; and Mitch Stone, Preservation Planner, for Sespe Consulting, Inc., and is based on a field investigation and research conducted in March 2017. The conclusions contained herein represent the professional opinions of San Buenaventura Research Associates, and are based on the factual data available at the time of its preparation, the application of the appropriate local, state and federal regulations, and best professional practices.

#### Summary of Findings

The project was found to have the potential to produce significant averse impacts to two NRHP-eligible historic districts and a designed Ventura County Landmark. Measures proposed to mitigate these impacts are recommended.

#### Report Contents

1.	Impact Thresholds and Mitigation	1
2.	Historic Resources	1
	Ventura County Landmark Designation	
3.	Project Description	4
4.	Project Impact Analysis	4
	Cumulative Impacts	
5.	Mitigation Measures and Residual Impacts	5
	Discussion	

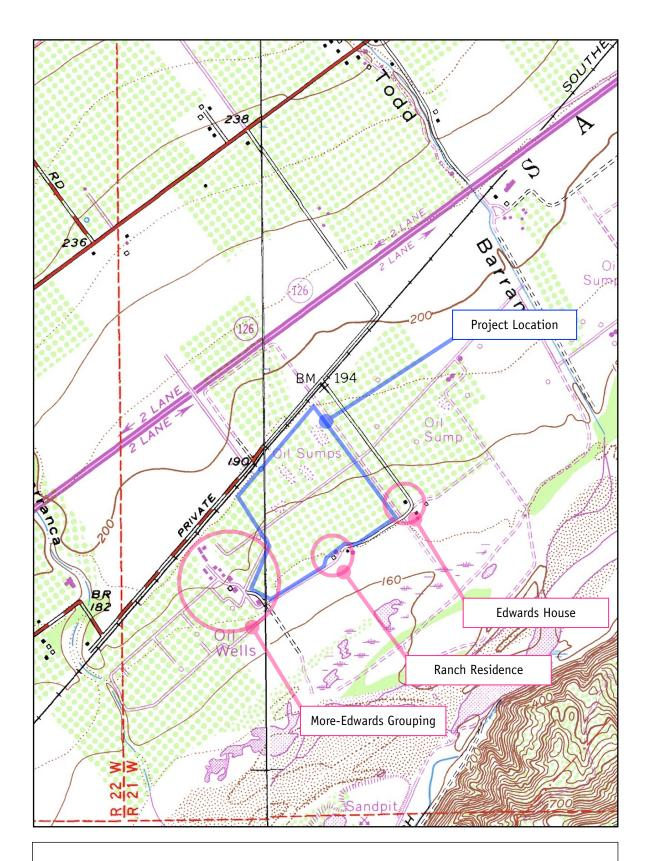


Figure 1. Site Location [USGS 7.5' Quadrangle, Saticoy CA 1951 rev 1967; Santa Paula 1951 rev 1967]

#### 1. Impact Thresholds and Mitigation

According to the Public Resources Code, "a project that may cause a substantial change in the significance of an historical resource is a project that may have a significant effect on the environment." The Public Resources Code broadly defines a threshold for determining if the impacts of a project on an historic property will be significant and adverse. By definition, a substantial adverse change means, "demolition, destruction, relocation, or alterations," such that the significance of an historical resource would be impaired. For purposes of NRHP eligibility, reductions in a property's integrity (the ability of the property to convey its significance) should be regarded as potentially adverse impacts. (PRC §21084.1, §5020.1(6))

Further, according to the CEQA Guidelines, "an historical resource is materially impaired when a project... [d]emolishes or materially alters in an adverse manner those physical characteristics of an historical resource that convey its historical significance and that justify its inclusion in, or eligibility for, inclusion in the California Register of Historical Resources [or] that account for its inclusion in a local register of historical resources pursuant to section 5020.1(k) of the Public Resources Code or its identification in an historical resources survey meeting the requirements of section 5024.1(g) of the Public Resources Code, unless the public agency reviewing the effects of the project establishes by a preponderance of evidence that the resource is not historically or culturally significant."

The lead agency is responsible for the identification of "potentially feasible measures to mitigate significant adverse changes in the significance of an historical resource." The specified methodology for determining if impacts are mitigated to less than significant levels are the Secretary of the Interior's Standards for the Treatment of Historic Properties with Guidelines for Preserving, Rehabilitating, Restoring, and Reconstructing Historic Buildings and the Secretary of the Interior's Standards for Rehabilitation and Guidelines for Rehabilitating Historic Buildings (1995), publications of the National Park Service. (CCR §15064.5(b)(3))

#### 2. Historic Resources

The entire unincorporated western Santa Clara Valley between Santa Paula on the east and Saticoy on the west was determined eligible for listing on the NRHP under Criterion A and Criterion C as a rural historic landscape district. This evaluation was made in connection with a comprehensive survey of this portion of the valley conducted in 1996. In this survey, buildings constructed during the period of significance as well as agricultural land with or without buildings was found to contribute to the significance, integrity and eligibility of the district. The significance statement for this survey states,

The western Santa Clara Valley is significant under NRHP Criterion A (events) for its reflection of the growth and development of agriculture during its period of significance (1860-1946). The district illustrates the historical development of agricultural products and farming techniques, and documents the progression of this land use from the dry farming of grains and row crops, to irrigated tree crops and citrus ranching. The district also illustrates the historic use of the land within the adjacent canyons for stock raising and tree crops.

The district is also significant under Criterion C (design) as one of the best preserved examples of a mature Southern California citriculture landscape. The district possesses a significant concentration of buildings, structures, objects and sites related to this land use. The district is important for its representation of the human designed landscape of agriculture in the specific historical form, pattern and arrangement of buildings, structures and objects. Together, these physical elements contribute to the interpretation of citriculture in California. A wide variety of architectural styles and building types from

the period of significance also serve to illustrate the development of agriculture as both family farming and agribusiness enterprises. <sup>1</sup>

The project site is also located within a sub-district of this survey documenting Edwards Ranch-Orchard Farm. This area was determined to be separately eligible for the NRHP under Criterion A and Criterion C. The district is bounded on the north by Telegraph Road on the southeast boundary of the ranches facing onto Telegraph Road, on the south by the Santa Clara River, on the east by Todd Barranca and on the west by Ellsworth Barranca. The significance statement states,

Orchard Farm is significant today as the oldest continuously operating ranch in the western Santa Clara Valley. The 1,043 acre Orchard Farm was originally part of the 17,773 acre Rancho Santa Paula y Saticoy granted to Manuel Jimeno Casarin in 1843. It was purchased during the late 1850s by Thomas Wallace More and his brothers, Andrew and Henry, for sheep and cattle raising. Thomas Wallace More was born in 1826 in Akron, Ohio of Scotch-Irish parents. More and another brother, Alexander, came to California during the Gold Rush of 1849 and worked in the gold fields near Marysville. Unsuccessful at mining, they began purchasing cattle and shipping them from Southern to Northern California realizing large profits.

These profits enabled them to purchase Rancho Santa Paula y Saticoy, Rancho Sespe, Rancho Lompoc and the Island of Santa Rosa, making them among the largest landholders in the state during this period. In 1859 and between 1862 and 1864, California had severe droughts, and the More Brothers suffered serious financial losses when thousands of their sheep and cattle perished. The brothers dissolved their partnership and divided their ranchos. The Rancho Santa Paula y Saticoy was sold to George G. Briggs in 1861.

During the time More was managing the ranchos in the Santa Clara Valley, he had William D. Hobson build some ranch houses for him. Hobson built the two-story adobe for More on Rancho Santa Paula y Saticoy in 1860. Hobson had come to the Ventura area from Sacramento in the late 1850s and spent some time living in the Sespe area while building other residences for More. Among Hobson's most significant buildings are the first County Courthouse and the Hill School in Ventura, both no longer in existence.

When Jefferson Crane, nephew of George Briggs, visited the adobe in 1861, he recalled Thomas More was living in the adobe residence. All three men had known each other in Ohio where they had previously lived. Briggs had been a horticulturist in Marysville and upon visiting the More ranch, he believed he could successfully raise fruit on the land. He purchased approximately 15,000 acres of Rancho Santa Paula y Saticoy from More in 1861 and moved his family to the Santa Paula area where he built a house. His wife died in 1862 and Briggs, heartbroken over her death, moved his family to Oakland. Before he left, he planted a 160 acre orchard near the adobe. In 1867 George Briggs authorized E.B. Higgins to subdivide the Rancho and a map was prepared by surveyor W. H. Norway.

In 1883 Samuel Edwards purchased approximately 1,043 acres, including the Briggs orchard and More adobe, and called the ranch Orchard Farm. It was Edwards who built most all of the buildings except the adobe. Two of the residences and some of the sheds and a barn appear to date from the 1880s. The school, built about 1869-70, may have been moved onto the ranch when the Edwards purchased the old school parcel about 1902. Samuel Edwards, a native of England, came to California with his brother John

<sup>&</sup>lt;sup>1</sup> San Buenaventura Research Associates. *Ventura County Cultural Heritage Survey Phase V: Western Santa Clara Valley*. Ventura County General Services Agency, 1996.

during the Gold Rush of 1849. The brothers were successful in selling mining equipment, and in 1869 they moved to Santa Barbara and established a hardware business. Samuel Edwards continued to live in Santa Barbara while operating the Orchard Farm. His son Roger Edwards moved to the ranch about 1906 and managed it for many years, building a house east of ranch headquarters about 1910. Another son, Hubert, lived on the ranch, and eventually built a house for himself west of the ranch on Darling Road in 1924. A third son, Carl Francis, lived for awhile in the adobe residence.

The first crops raised on the ranch were lima beans, followed by sugar beets, walnuts, and eventually in the 1930s, lemons were planted. <sup>2</sup>

The buildings contributing to this eligibility determination are located in three clusters near the western, southern, and southeastern perimeter of the project site. These buildings are documented in detail as they existed at the time of the Santa Clara Valley Survey in 1995-96 in the forms attached to this report as Appendix A. Changes to these conditions found today will be described in this narrative. For purposes of discussion in this report, these clusters will be defined as:

1. More-Edwards Adobe. This largest cluster of buildings centered on the More-Edwards Adobe constructed by W.D. Hobson for Thomas Wallace More in 1860 also includes five secondary residences constructed circa 1885 to circa 1920 to serve the use and development of Orchard Farm by the Edwards family. Also included in this grouping are an office building, two barns, equipment sheds, and a row of sheds and buildings that includes the circa 1870 schoolhouse thought to have been moved to this location by Samuel Edwards after 1902. (See pages 4-16, Appendix A; Photos 1-3; 6-13).

The most notable change to take place in this cluster since the completion of the survey in 1996 is the severe structural damage to the More-Edwards Adobe, a building that has been deteriorating at a previously more gradual rate since the time is was last inhabited in 1956. Over the last few years, a substantial portion of the building's eastern wall and a portion of the southern wall have collapsed. The two-story porch on the southern elevation is now almost entirely missing. Wood lap siding covering the adobe wall on the western elevation is bowed in places, suggesting the presence of structural trauma in the wall underneath. The wood shingle roof appears to not be watertight.

The other buildings in this grouping are largely unchanged from the date of the survey. A minor exception is the removal of a lean-to wing from the southern elevation of the office building (See page 9, Appendix A, Photo 4). This lean-to wing was likely a later addition to this building. The row of buildings including the schoolhouse are in a somewhat more deteriorated condition than they appeared in the survey, with the loss of some siding and roofing materials. (See pages 7-8, Appendix A, Photo 5).

- 2. Ranch Residence. This small cluster consists of two buildings, a single-story residence and barn constructed circa 1920 for the Edwards Ranch. These building appear to be unchanged from the date of the survey. (See page 19-20, Appendix A, Photo 14, 15)
- 3. Edwards House. This cluster is represented by the two-story residence constructed circa 1910 for Roger Edwards, and surrounding grounds, which feature a lawn, specimen trees and a tennis court. Related

<sup>&</sup>lt;sup>2</sup> San Buenaventura Research Associates, 1996.

Samuel Edwards Associates merged with Limoneira Associates in 1985. At that time the Edwards Ranch-Orchard Farm property was incorporated into the company's new joint holdings and has since been operated as the Orchard Farm unit of Limoneira.

outbuildings existed as recently as the late 1960s, but apparently were no longer remaining by the time of the 1995-96 survey as no outbuildings associated with this residence were recorded in the survey. The only apparent change since the survey evaluation is the removal of an attached pergola at the main entry on the northern elevation. (See pages 21-22, Appendix A, photo x)

Ventura County Landmark Designation

The More-Edwards Adobe is designated as Ventura County Landmark #2. It was one in the first grouping of properties designated as landmarks by the Ventura County Cultural Heritage Board when this program began in 1968. The adobe was later de-designated due to concerns about its condition, but was re-designated in 1990.

#### 3. Project Description

The proposed project will expand the current 15-acre roughly 60,000 ton per year agricultural composting operation to an approximately 70-acre, 295,000 ton per year Commercial Organics Processing Operation with an energy production component. This project will involve the following activities:

- Construction of two, 80,925 square foot buildings for the unloading, processing, screening, and sorting of green and food materials.
- Construction of a 40,000 ton per year anaerobic digestion system to produce compost, methane rich biogas, compressed natural gas, and liquefied natural gas from green and food material.
- Construction of a 75,000 ton per year positive pressure covered aerated static pile system to aerobically decompose green and food organic materials into useable compost.
- Construction of a 23,107 square foot production/packaging building and loading dock for bagging operations.
- Construction of a 25,000 square foot maintenance building for storage and maintenance of on-site mobile equipment, processing equipment and delivery vehicles.
- Construction of a two-story 13,516 square foot administration building and parking lot.
- Construction of a scale house with two scales located just south of the facility administration building.
- Construction of a 50,000 gallon domestic water tank and three 120,000 gallon fire water storage tanks.
- Construction of two water drainage retention ponds on 5.6 acres.
- Improve the intersection of Telegraph Road and Edwards Ranch Road, lengthen or construct turn pockets on Telegraph Road, widen lanes on Edwards Ranch Road, relocate power poles, etc.
- Construction of an 8-foot chain link perimeter fence and a landscape buffer along the project site boundaries.

#### 4. Project Impact Analysis

<u>Impact 1</u>. The proposed project will result in the removal from agricultural use of approximately 55 acres of agricultural land that currently contributes to the significance and eligibility of the NRHP-eligible Western

Santa Clara Valley and the Edwards Ranch-Orchard Farm historic districts and a Ventura County Landmark. This activity will result in a reduction of design and setting integrity to the district and landmark, and should be regarded as having a significant adverse impact on these districts.

<u>Impact 2</u>. The proposed project will result in the introduction of land uses, activities and buildings in close proximity to buildings that contribute to the significance and eligibility of the NRHP-eligible Western Santa Clara Valley and the Edwards Ranch-Orchard Farm historic districts, and a Ventura County Landmark, that are out of character with the district and landmark. This activity will result in a substantial loss of integrity of setting for these features.

<u>Impact 3</u>. The proposed project will result in the introduction of land uses, activities and buildings in close proximity to fragile buildings that contribute to the significance and eligibility of the NRHP-eligible Western Santa Clara Valley and the Edwards Ranch-Orchard Farm historic districts, and a Ventura County Landmark. These resources currently exhibit signs of deterioration that this activity may promote further, leading to a greater degradation of these features.

#### **Cumulative Impacts**

A number of projects, both proposed and recent, have contributed to a reduction in integrity for the Western Santa Clara Valley Historic District. The construction of the Santa Paula Wastewater Recycling plant by the City of Santa Paula removed approximately fifty acres from the eastern edge of this district in 2005. The proposed Mission Rock Energy Center on ten acres located at 1025 Mission Rock Road, east of the project site, would introduce an additional use of an industrial character into the district. These changes constitute a significant cumulative impact to the integrity of setting and design for the district.

#### 5. Mitigation Measures and Residual Impacts

A principle of environmental impact mitigation is that some measure or combination of measures may, if incorporated into a project, serve to avoid or reduce significant and adverse impacts to a historic resource.

The demolition of a historic property cannot be seen as conforming with the *Secretary of the Interior's Standards*. Therefore, the absolute loss of a historic property should generally be regarded as an adverse environmental impact which cannot be mitigated to a less than significant and adverse level. Further, the usefulness of documentation of a historic resource, through photographs and measured drawings, as mitigation for its demolition, is limited by the CEQA Guidelines, which state:

In some circumstances, documentation of an historical resource, by way of historic narrative, photographs or architectural drawings, as mitigation for the effects of demolition of the resource will not mitigate the effects to a point where clearly no significant effect on the environment would occur. (CEQA Guidelines §15126.4 (b)(2))

Implied by this language is the existence of circumstances whereby documentation may mitigate the impact of demolition to a less than significant level. However, the conditions under which this might be said to have occurred are not described in the Guidelines. It is also noteworthy that the existing CEQA case law does not appear to support the concept that the loss of a historic resource can be mitigated to less than adverse impact levels by means of documentation or commemoration. (League for Protection of Oakland's Architectural and Historic Resources v. City of Oakland [1997] 52 Cal. App. 4th 896; Architectural Heritage Association v. County of Monterey [2004] 19 Cal. Rptr. 3d 469)

## Phase II Historic Resources Report Agromin Commercial Organics Processing Operation, Edwards Ranch Road, Santa Paula

Taken in their totality, the CEQA Guidelines require a project which will have potentially adverse impacts on historic resources to conform to the *Secretary of the Interior's Standards*, in order for the impacts to be mitigated to below significant and adverse levels. However, CEQA also mandates the adoption of feasible mitigation measures which will reduce adverse impacts, even if the residual impacts after mitigation remain significant. Means other than the application of the Standards would necessarily be required to achieve this level of mitigation. In determining what type of additional mitigation measures would reduce impacts to the greatest extent feasible, best professional practice dictates considering the level of eligibility of the property, as well as by what means it derives its significance.

Mitigation programs for impacts on historic resources tend to fall into three broad categories: documentation, design and interpretation. Documentation techniques involve the recordation of the site according to accepted professional standards, such that the data will be available to future researchers, or for future restoration efforts. Design measures could potentially include direct or indirect architectural references to a lost historic property, e.g., the incorporation of historic artifacts, into the new development, or the relocation of the historic property to another suitable site. Interpretative measures could include commemorating a significant historic event or the property's connection to historically significant themes.

#### Discussion

The significant adverse impacts on the two NRHP-eligible historic districts and the designated Ventura County Landmark are to the integrity of design and setting for these properties, and reasonably foreseeable impacts to the future preservation of these properties. Therefore, a mitigation program should emphasize measures that minimize these adverse impacts though appropriate design and planning measures. The following measures should be incorporated into the CEQA analysis and county decision-making process for this project:

The project shall be screened from the historic district and landmark in such a manner as to minimize its visual impact upon the district and landmark. Screening methods may include historic landscape materials (e.g., citrus trees) planted along perimeter fences or walls, and/or tall skyline trees planted within the site to simulate wind rows, or other such materials as may be effective and appropriate for the purposes of integrating the new construction into the agricultural landscape to the greatest extent feasible.

Advisory Item: Although not a part of the project site or under the control of Agromin, the stabilization and protection of historic buildings currently exhibiting signs of deterioration and structural trauma should be addressed through the development of a comprehensive historic preservation to provide for the future maintenance and continued historically appropriate use of buildings within the historic district, and arresting the deterioration process in the immediate term. The plan should also address longer-term issues of maintenance and use in a historically-appropriate manner.



Photo 1. More-Edwards Adobe, southern and western elevations. [3-31-17]



Photo 2. More-Edwards Adobe, eastern elevation. [3-31-17]



Photo 3. More-Edwards Adobe, northern elevation [3-31-17].



Photo 4. Office Building, western elevation. [3-31-17]



Photo 5. Barns and schoolhouse, western elevation. [3-31-17]



Photo 6. Residence, northern and eastern elevations. [3-31-17]



Photo 7. Residence, western elevation. [3-31-17]



Photo 8. Residence, Eastern and southern elevations. [3-31-17]



Photo 9. Residence, western and southern elevations. [3-31-17]



Photo 10. Equipment sheds, southern and western elevations. [3-31-17]



Photo 11. Barn, southern and western elevations. [3-31-17]



Photo 12. Barn, northern elevation. [3-31-17]



Photo 13. Equipment Shed, southern and eastern elevations. [3-31-17]



Photo 14. Ranch Residence, northern and western elevations. [3-31-17]



Photo 15. Barn, northern and western elevations. [3-31-17]



Photo 16. Edwards House, eastern and northern elevations. [3-31-17]

# Appendix A

Orchard Farm DPR 523 Forms Santa Clara Valley Survey

State of California — The Resources Agency	Primary #
DEPARTMENT OF PARKS AND RECREATION	HRI #
DISTRICT RECORD	Trinomial

Page 1 of 27 NRHP Status Code 3D

**Resource Name or #:** (Assigned by recorder) Orchard Farm

D1. Historic Name: Edwards Ranch-Orchard Farm D2. Common Name: Limoneira Ranch

**D3. Detailed Description** (Discuss overall coherence of the district, its setting, visual characteristics, and minor features. List all elements of district.):

The original Edwards Ranch was comprised of 1,023 acres and bounded roughly by Telegraph Road on the north, the Santa Clara River on the south, Ellsworth barranca on the west and Todd Barranca on the east. Edwards gradually acquired a number of other parcels, including the Beckwith Ranch on Telegraph Road, eventually reaching a total area of 1,872 acres. The Edwards Ranch headquarters grouping is located in the southwestern corner of the property, on a bench on the north side of the Santa Clara River. A large number of buildings are clustered together on the east and west sides of Edwards Ranch Road, a private road with access from Telegraph Road. The buildings are bounded by the Southern Pacific Railroad right-of-way on the north and lemon orchards on east, west and south. This grouping of buildings includes the More adobe constructed circa 1860, and a number of secondary residences built between circa 1880 and 1920; barns built between 1883 and 1930, an office and a number of sheds attached to a schoolhouse built probably during the 1860s. The district has a high degree of integrity.

In addition to the ranch headquarters, a few other smaller groupings of buildings are located on the ranch. East of the headquarters, along a private dirt road (Roger Road), is a small employee's residence and barn. To the east of this grouping is the Roger Edwards residence, garage and shed. This house is surrounded by well landscaped grounds with many mature ornamental trees and a tennis court. Northeast of this area is a small employee's house and a walnut dehydrator building along Orchard Ranch road. This district also includes the Beckwith Ranch and residence, located on the south side of Telegraph Road west of Todd Road.

D4. Boundary Description (Describe limits of district and attach map showing boundary and district elements.):

The district is bounded on the north by Telegraph Road or the southeast boundary of the ranches facing onto Telegraph Road, on the south by the Santa Clara River, on the east by Todd Barranca and on the west by Ellsworth Barranca.

#### **D5. Boundary Justification:**

These boundaries include the original 1,023 acres of ranch property plus additional parcels added for a total of 1,872 acres.

D6. Significance: Theme Agriculture Area West Santa Clara Valley

Period of Significance 1860 - 1930 Applicable Criteria A & C Discuss district's importance in terms of its

historical context as defined by theme, period of significance, and geographic scope. Also address the integrity of the district as a whole.)

Orchard Farm is significant today as the oldest continuously operating ranch in the western Santa Clara Valley. The 1,043 acre

Orchard Farm was originally part of the 17,773 acre Rancho Santa Paula y Saticoy granted to Manuel Jimeno Casarin in 1843. It was

purchased during the late 1850s by Thomas Wallace More and his brothers, Andrew and Henry, for sheep and cattle raising. Thomas

Wallace More was born in 1826 in Akron, Ohio of Scotch-Irish parents. More and another brother, Alexander, came to California

during the Gold Rush of 1849 and worked in the gold fields near Marysville. Unsuccessful at mining, they began purchasing cattle and
shipping them from Southern to Northern California realizing large profits. [continued]

D7. References (Give full citations including the names and addresses of any informants, where possible.):

Alexander, W.E. *Historical Atlas of Ventura County,* 1912; Cleland, Robert B. *A Place Called Sespe.* Los Angeles: Cleland, 1953. Gidney, C.M., Brooks, Benjamin, Sheridan, E.M. *History of Santa Barbara, San Luis Obispo and Ventura Counties, CA.* 2 vols., Chicago: Lewis Pub. Co., 1917; Guinn, J.M. *Historical & Biographical Record of Southern California.* Chicago: Chapman Pub. Co., 1902. [continued]

D8. Evaluator: Judy Triem Date: 11/15/1995

**Affiliation and Address:** 

State of California — The Resources Agency	Primary #	
DEPARTMENT OF PARKS AND RECREATION	HRI#	
CONTINUATION SHEET	Trinomial	
	Trinomiai	

Page 2 of 27 Resource Name or #: (Assigned by recorder) Orchard Farm

**Recorded by:** Judy Triem/San Buenaventura Research Assoc. **Date** 12/5/1995 

☐ Continuation ☐ Update

D6. Significance [continued]

These profits enabled them to purchase Rancho Santa Paula y Saticoy, Rancho Sespe, Rancho Lompoc and the Island of Santa Rosa, making them among the largest landholders in the state during this period (Guinn: 225). In 1859 and between 1862 and 1864, California had severe droughts, and the More Brothers suffered serious financial losses when thousands of their sheep and cattle perished. The brothers dissolved their partnership and divided their ranchos (Cleland: 89). The Rancho Santa Paula y Saticoy was sold to George G. Briggs in 1861.

During the time More was managing the ranchos in the Santa Clara Valley, he had William D. Hobson build some ranch houses for him. Hobson built the two-story adobe for More on Rancho Santa Paula y Saticoy in 1860. Hobson had come to the Ventura area from Sacramento in the late 1850s and spent some time living in the Sespe area while building other residences for More. Among Hobson's most significant buildings are the first County Courthouse and the Hill School in Ventura, both no longer in existence.

When Jefferson Crane, nephew of George Briggs, visited the adobe in 1861, he recalled Thomas More was living in the adobe residence. All three men had known each other in Ohio where they had previously lived. Briggs had been a horticulturist in Marysville and upon visiting the More ranch, he believed he could successfully raise fruit on the land. He purchased approximately 15,000 acres of Rancho Santa Paula y Saticoy from More in 1861 and moved his family to the Santa Paula area where he built a house. His wife died in 1862 and Briggs, heartbroken over her death, moved his family to Oakland. Before he left, he planted a 160 acre orchard near the adobe (Narrative of Jefferson Crane: 4). In 1867 George Briggs authorized E.B. Higgins to subdivide the Rancho and a map was prepared by surveyor W. H. Norway.

In 1883 Samuel Edwards purchased approximately 1,043 acres, including the Briggs orchard and More adobe, and called the ranch Orchard Farm. It was Edwards who built most all of the buildings except the adobe. Two of the residences and some of the sheds and a barn appear to date from the 1880s. The school, built about 1869-70, may have been moved onto the ranch when the Edwards purchased the old school parcel about 1902. Samuel Edwards, a native of England, came to California with his brother John during the Gold Rush of 1849. The brothers were successful in selling mining equipment, and in 1869 they moved to Santa Barbara and established a hardware business. Samuel Edwards continued to live in Santa Barbara while operating the Orchard Farm. His son Roger Edwards moved to the ranch about 1906 and managed it for many years, building a house east of ranch headquarters about 1910. Another son, Hubert, lived on the ranch, and eventually built a house for himself west of the ranch on Darling Road in 1924. A third son, Carl Francis, lived for awhile in the adobe residence.

The first crops raised on the ranch were lima beans, followed by sugar beets, walnuts, and eventually in the 1930s, lemons were planted.

State of Californ	nia — The Bess	ources Agency		Drimory	ш				
DEPARTMENT	OF PARKS AN	ID RECREATION		Primary : HRI #	#				
PRIMARY	RECORD			Trinomia	al				
		<b>.</b>		NRHP St	atus Code		3B		
		Other L Review	₋istings / Code	Reviewer			г	ate	
Page 4 of	27	Resour	ce Name or #:		recorder)	Orchard			
P1. Other Ide	entifier:	Edwards Adobe		, , ,	,				
P2. Location	<b>1</b> :	☐ Not for Publication	n 🔀 Unrestric	ted	a. County	Ventura			
•		P2d. Attach a Location	•		_	4/4 - 6	4/4 - 6 0		D 14
	7.5' Quad	Saticoy	<b>Date</b> 195		R ;	1/4 of	1/4 of Sec	,	B.M
c. Addres			ds Ranch Road		City Sa.	nta Paula	•	93060	
	•	an one for large and/li ta (Enter Parcel #, leg		,	esource, elev	vation, etc.,	mE/ as appropriate)	mN	
south Ranci		ay and Southern Paci	fic Railroad trad	cks on east sid	de at end of	Edwards	Parcel No.	90-180-08	
P3. Descripti	ion (Describe r	esource and its major ele	ements. Include	design, materia	ls, condition, a	alterations, si	ze, setting, and b		
with a st large do with a tra six inch and wes concrete The build	eep shed root ublehung wind ansom windov wide horizont tern elevation e floor. ding has retain	oof extends from the r f is located across the dows containing six ov v above. A chimney po al redwood siding on a s and a stone-mud fou ned its integrity, but is e been removed from	north side of the ver six panes we unctuates the reall sides except undation on the very deteriorat	ne house. The ith wood moul offine at the ithe north side east elevation	windows and Idings. The firear of the two The buildings. The buildings. The one s	d doors are ront door, bo ro-story root g has a contory portion	symmetrically a oth upstairs and f. The adobe wand rete foundation at the rear of the	rranged with the down, is pane lls are covered on the southe building has	he eled d with ern a
P4. Resource	es Present	: (List attributes and co	ıcture 🗌 Objec		District X E	lement of D	HP33 - Farm/ra istrict ☐ Other ription of Photo: (\ thwest elevation, s	(Isolates, etc.) /iew, date, acce	
			The Stewart	-			Constructed/Aç ehistoric 🛛 Hist	£	<b>:</b> s:
1				-		1860-E ; Tri Adobe, 198	iem,Preliminary In 19	vestigation Edw	ard's
400						P7. Owne	r and Address		
						Limoneira C 1141 Cumn Santa Paula			
1						Judy Triem/ Ventura Co 800 S. Victo Ventura, CA		a Research Ass	
				Samuel Sales	Section of the last of the las		ey Type: (Desc		
	yi <sup>†</sup> / N					Intensive	ey Type. (Desc	ilide)	
•	•	rvey report and other sou	•	,					
		Associates, 1996, West S							
Attachments	<ul><li>NONE</li><li>Location Ma</li><li>X Sketch Map</li></ul>	☐ Continuation Shee  Ap X Building, Structure  ☐ Archaeological Re	, and Object Rec		Record Feature Recor Station Record	d 🗌 Artifact	Art Record	Other: (List)	

State of California — The Resources Agency	Dulan and #
DEPARTMENT OF PARKS AND RECREATION  BUILDING, STRUCTURE, AND OBJECT RECORD	Primary #
Page 5 of 27 NRHP Sta	atus Code 3B
Resource Name or #: (Assigned by recorder)	Orchard Farm
B1. Historic Name: More adobe B2. Common Name: Edwards adobe B3. Original Use: residence B4. Present Use: B5. Architectural Style: Monterey Style	vacant
<b>B6. Construction History:</b> (Construction date, alterations, and date of alterations) 1860-E	
B7. Moved? ⊠ No ☐ Yes ☐ Unknown Date : Original Location B8. Related Features: office, barns, residences	n:
B9a. Architect: none b. Builder: W.D. H	lobson
	West Santa Clara Valley
Period of Significance: 1860-1946 Property Type: ranch buildings	Applicable Criteria: A, C
(Discuss importance in terms of historical or architectural context as defined by theme, period The More adobe is the oldest building within the west Santa Clara Valley survey are Clara Valley after Rancho Camulos, built in 1852. It is the only adobe within Ventura purchased the rancho land from the original grantee, Manuel Jimeno Casarin in the Ventura County pioneer, W.D. Hobson, known as the "Father of Ventura County" be from Santa Barbara County in 1873. Hobson also built the first main school house who purchased the land from More, is also significant for his role as the first major of 1867, thus paving the way for the agricultural development of the valley. He also plut the first effort of its kind in the survey area, and only the second orchard to be set out.  The adobe is a rare example of a Monterey style adobe clad in wood siding. It is area and imported materials and for its two-story Monterey style. The only other example is the Olivas adobe, built circa 1853 for Raimundo Olivas. This building is built entired.	and geographic scope. Also address integrity.) ea, and the second oldest building in the Santa County built for a Yankee, Thomas More, who e late 1850s. It was also built by an important ecause of his work in splitting Ventura County e and court house in Ventura. George Briggs, subdivider of Rancho Santa Paula y Saticoy in lanted 160 acres of fruit trees near the adobe, et in the Santa Clara Valley.  chitecturally significant for its use of indigenous e of a Monterey style adobe in Ventura County
B11. Additional Resource Attributes: (List attributes and codes) HP2 - Single Family F	Property HP33 - Farm/ranch
### B12. References:  "Narrative of Jefferson Crane. Pt. 1" Ventura County Historical Society Quarterly. 1 (Nov., 1955) 2-8.  Plat Map of Rancho Santa Paula y Saticoy, 1860.	(Sketch Map with north arrow required.)
B13. Remarks:	
P14 Evaluators Indu Trians	
B14. Evaluator: Judy Triem	
Date of Evaluation: 11/15/1995	
(This space reserved for official comments.)	

State of California — The Resources Agency	Primary #	
DEPARTMENT OF PARKS AND RECREATION	HRI#	
CONTINUATION SHEET	Trinomial	
	· · · · · · · · · · · · · · · · · · ·	

Page 6 of 27 Resource Name or #: (Assigned by recorder) Orchard Farm

References [continued]

"Narrative of Jefferson Crane. Pt. 1" Ventura County Historical Society Quarterly. 1(Nov., 1955) 2-8.

Triem, Judith. Preliminary Investigation of Edward's Adobe. 1989.

Plat Map of Rancho Santa Paula y Saticoy, 1860.

U.S.G.S Maps of Santa Paula and Saticoy, 1951.

DEPARTMENT	nia — The Reso Γ OF PARKS AN <b>Γ RECORD</b>	ID RECREATION	Primary # HRI # Trinomial		
		Other Listings	NRHP Status Cod	<b>e</b> 31	ס
D		Review Code	Reviewer	0 / /5	Date
Page 7 of P1. Other ld P2. Location and (P2I	lentifier: n:	Hesource Name or  Edwards Ranch- row of connected  □ Not for Publication ⊠ Unrestor  P2d. Attach a Location Map as no	ricted a. County		
•	3 7.5' Quad	•	951 T ;R ;	1/4 of 1/4 of S	sec ; B.M.
c. Addre	SS:	Edwards Ranch Ro	ad City of	Santa Paula Z	Zip <i>93060</i>
d. UTM:	(Give more that	an one for large and/linear resourc	es) 11 ;	mE/	mN
e. Other	Locational Da	ta (Enter Parcel #, legal description	n, directions to resource, e	elevation, etc., as appropriate	e)
south	n of 126 Freew	ay and SP Railroad tracks on east	side at end of Edwards R		o. 90-180-08
P3. Descript	tion (Describe r	esource and its major elements. Includ	le design, materials, condition	n, alterations, size, setting, and	bı
moved of used as boarded house is Between square of North of	on the site. From the site. From the sidence. If the up. The only is covered with the house are the school and	nnected buildings is presently used om south to north, the first building thas a medium gable roof covered remaining door is a five paneled do wide horizontal wood siding and had the school building is a low gable are roof is corrugated metal. The gable roofed storage sheds with and equipment storage. All the build	on the south is a two-story of with corrugated metal side or with an outside staircates no foundation.  e roofed equipment shed, corrugated metal roofs. Po	y wood frame building that w ling and a square plan. Wind se leading up to it on the sou partially open on both sides ortions of the sheds have wo	vas probably originally dows have been uthern elevation. The and supported by
		: (List attributes and codes)	HP33 - Farm/ranch		
P4. Resourc	es Present	⊠ Building	ject ☐ Site ☐ District 🔀		
P5a. Photogra	aph or Drawing	(Photograph required for buildings, str	uctures, and objects)	P5b. Description of Photo Sheds, southeast elevation	
				P6. Date Constructed/A	•
				1870 and later	
				P7. Owner and Addres	iS
	In the			Limoneira Company 1141 Cummings Road Santa Paula, CA 93060	
	51			P8. Recorded by: (Nam Judy Triem/San Buenavent Ventura County Cultural He 800 S. Victoria Ave. Ventura, CA 93009	tura Research Assoc.
				P9. Date Recorded:	9/6/1995
				P10. Survey Type: (Des	scribe)
P11. Report C	itation: (Cite su	rvey report and other sources, or enter	"none")		
•	•	Associates, 1996, West Santa Clara Va	•	Phase V. General Services Ad	ministration
Attachments	<ul><li>NONE</li><li>Location Ma</li><li>X Sketch Map</li></ul>	, ,		cord Artifact Record	Other: (List)

State of California — The Resources Agency
DEPARTMENT OF PARKS AND RECREATION

#### **CONTINUATION SHEET**

Primary #	
HRI#	
Trinomial	

Page 8 of 27 Resource Name or #: (Assigned by recorder)


Recorded by: Judy Triem/San Buenaventura Research Assoc. Date 9/6/1995

#### P3. Description [continued]

North of the equipment shed is a small rectangular plan building with a medium gable roof. It is believed to be the old Live Oak School, originally located at the corner of Olive and Telegraph roads. It is symmetrical in design with a centered front door flanked by two windows on the western elevation. The windows have six panes in the upper sash and a single pane in the lower sash. This windows treatment is repeated on the eastern elevation. Many of the panes are broken, and this building, like the rest in this grouping, is badly deteriorated. This building is architecturally interesting because it is built with wide horizontal siding single-wall construction, but with the studs on the outside. The building rests on a wood foundation.

Orchard Farm

The school was established in 1869-70 and was at one time a part of the Briggs School District, located midway between Briggs Road and Saticoy. By 1902 the attendance had fallen to four students, and the district was suspended. The property was sold to H.M. Edwards. The schoolhouse was located at the southwest corner of Olive Road and Telegraph Road. It is believed that Edwards moved the school to the present location at some later date.



Description of Photo: (View, date, accessio Schoolhouse, east elevation, 5/03/95, #0615

DPR 523L (1/95)

San Buenaventura Research Associates

State of California — Tr	ne Resources Agency			Prin	nary #								
PRIMARY REC	NC	HRI #											
Philliant nec				omial									
		Other Listings	<b>3</b>	NRH	HP Stat	tus Co	ode			3D			
		Review Code		Review	/er _					Da	te		
<b>Page</b> 9 <b>of</b> 27		Resource Nan	ne or #: (	Assign	ed by r	ecorde	er)	Orchard	l Farm				
P1. Other Identifier	•	•											
P2. Location:		ıblication ⊠ Ur				. Cour	nty	Ventura					
b. USGS 7.5' Q	2c or P2d. Attach a uad Satio	-	1951	ssary.) T	; F	2		1/4 of	1/4	of Sec			B.M.
c. Address:	uau Salic	Edwards Rand		•	, •		, Sai	nta Paula	1/-1		93060	,	D
	nore than one for lar			11		Oity	Jai	na i auia	_,	Ζip	30000		
•	nal Data (Enter Pard	•	,		, s to res	source	elev	ation etc.	mE/ as appro	oriate)		mN	
south of 126	Freeway and South	, ,	•						ls	. ,		_	
Ranch Rd.				•		121		D C		el No. 9	0-180-0	18	
P3. Description (Des	scribe resource and its two-story adobe res	•		•		•	•	•	, ,	•			
has a single fro	sion on the south si nt door with four gla the office. The build	ss panes and a	six-paned	d wood	windo	w to th	e sol	ith. The wi	ndow has	wood sh	nutters. i	A gara	ge is
P3b. Resource Attri P4. Resources Pres	sent 🛮 🔀 Building	g   Structure [	Object		e 🗆 D	istrict	ΧE			•		,	_:
P5a. Photograph or D	rawing (Photograph re	equired for building	gs, structu	res, and	l objects	s)	and the same		cription of I st elevation	•	, ,	, acces	SIOI
			ni di				7		Construction of the Constr	_			<b>:</b> :
		J	7 36 A					1920-E					
						. <b>.</b> 1913		_	er and Ad	ldress			
									Company mings Roa la, CA 930				
4.1.4				Aca			3	D0 D		<b>(5.1</b>	·		
								Judy Trien		aventura	Researc	h Asso	
		AC		K.F.			7						
TARREST TRANSPORT		And the Lot of the Lot	<u> خاران</u>		MIL ATE			P9. Date	Recorde	d:	9/8/19	995	
								P10. Surv	vey Type	(Describ	oe)		
THE STATE OF THE S		Service and the state of the service	The second second	A STATE OF THE PARTY OF THE PAR									
P11. Report Citation: (	• •	•		,									
San Buenaventura Res	·	•	ara Valley		Ū		ey, Pł			_			
Attachments NON Loca	ition Map 🔲 Building,	ation Sheet Structure, and Ob logical Record	oject Reco	rd 🗌 Li	istrict R inear Fe Iilling St	eature F		d 🗌 Artifad	Art Record ot Record graph Rec		her: (List	t)	

State of California — The Resources Ager DEPARTMENT OF PARKS AND RECREA PRIMARY RECORD		ND RECREATION		Primar HRI # Trinon	nial _						
			er Listings iew Code		Status C	Code			3D		
Page 10 of	27		ource Name or #	Reviewer	by recor	dar)	Orchard	Farm	Date	•	
P1. Other Id		Edward's Ranch re		, •	by record	uer)	Orcharu	ганн			
P2. Location		□ Not for Publicat	•		a. Cou	unty	Ventura				
•		P2d. Attach a Loca	•		_						
	7.5' Quad	Saticoy	Date 198		; R	;	1/4 of	1/4 of		;	B.M.
c. Addres			vards Ranch Roa		Cit	ty San	ta Paula		Zip 9	3060	
	•	nan one for large and ata (Enter Parcel #, I		,	; n resourc	e elev	ation etc	mE/	ate)	ml	N
		vay and Southern P		,		•			aic)		
Ranc		•						Parcel N	No. <i>90</i> -	-180-08	
P3. Descript	ion (Describe	resource and its major	r elements. Include	e design, mate	rials, cond	dition, al	terations, si	ze, setting, aı	nd b		
windows and wide	s with plain we	rafter tails and knee ood casings. At the l rop siding. An open ondition.	rear of the house	e is a small w	ood shin	gle cla	d hip roofe	d shed with	multi-pa	aned wind	lows
P4. Resource	es Present		Structure   Obje		District	t ⊠ Ele	ement of D	HP2 - Singli istrict □ Ot ription of Pho	ther (Iso	olates, etc	:.)
F3a. Filologia	apii oi brawiii	g (Photograph required	tioi buildings, stru	ctures, and ob	gecis)		Residence	#7, northeast	elevatio	n, 5/03/95,	#0606
¥	40							ehistoric 🛚	•		
							1915-E				
	A						P7. Owne	r and Addr	ess		
			***				Limoneira (				
· ·	*******	T TO THE REAL PROPERTY.	1	Total Property of				nings Road a, CA 93060			
					Se . 18	34.5					
							Judy Triem		entura Re	esearch A	
		THE RESERVE OF THE PARTY OF THE	and the particular par				P9. Date I	Recorded:	,	9/8/1995	
							P10. Surv	ey Type: (D	escribe	·)	
			The state of the s	•			Intensive				
100000											
P11, Report Ci	itation: (Cite e	urvey report and other	sources or enter "	'none")							
•	•	Associates, 1996, <i>We</i> s	•	•	ritage Sur	vey, Ph	ase V. Gene	eral Services	Administ	ration	
Attachments	<ul><li>NONE</li><li>Location M</li><li>X Sketch Map</li></ul>	. — 5	ure, and Object Re	ecord 🗌 Linea	ict Record ar Feature ng Station	Record	l 🗌 Artifac	Art Record t Record graph Record	_	er: (List)	

State of Californ	nia — The Res	ources Agency			Prim	nary #								
DEPARTMENT			HRI	•										
PRIMARY RECORD						omial								
		0	ther Listings		NRH	IP Stat	tus Co	ode			3D			
			eview Code		Review	er					D	ate _		
Page 11 of	27	Re	esource Nam	e or #: (	Assigne	ed by re	ecorde	er)	Orchard	l Farm				
P1. Other Id	entifier:	Edward's Ranch	n residence #8	<b>:</b>										
P2. Location		☐ Not for Publi	_				. Coun	ıty	Ventura					
•		P2d. Attach a Lo					_							
b. USGS	7.5' Quad	Saticoy		1951	Т	; R		;	1/4 of	٦	/4 of Sec		;	B.M.
c. Addres			dwards Rancl				City	Sar	nta Paula		Zip	93060		
	•	nan one for large		,		;				mE/			mN	
		ata (Enter Parcel	, ,	•						• • •	propriate)			
Ranc	h Rd.	vay and Southerr								Pa	rcel No.	90-180-	08	
P3. Descript	ion (Describe	resource and its ma	ajor elements. I	nclude de	esign, ma	aterials,	, condit	ion, a	Iterations, s	ize, sett	ing, and b			
conditio	1.													
P3b. Resource		s: (List attributes :  ☑ Building ☐	and codes)		<i>IP2 - Si</i> . □ Site	Ū	,	•	•		- <i>Farm/ral</i> ☐ Other		s, etc.)	
P5a. Photogra	ph or Drawin	g (Photograph requ	ired for building	s, structu	res, and	objects	5)	0 - 2	P5b. Desc Residence	•	of Photo: (\ theast elev		,	
						· / / / /		er de			ructed/Ag ic ⊠ Hist	•		<b>s</b> :
									1885-E					
									P7. Own					
	h- n-1		411				erit et		Limoneira 1141 Cum Santa Pau	mings R	oad			
				\ ••••						n/San Bu ounty Cu toria Ave A 93009 Record	uenaventura ultural Herit e. o	a Researd age Boar 9/11/	ch Asso d	
	1	- 1							anonsive					
•	•	urvey report and oth	· · · · · · · · · · · · · · · · · · ·		,									
		Associates, 1996, I		ra Valley (		·		ey, Ph				nistration		
Attachments	<ul><li>NONE</li><li>Location M</li><li>X Sketch Ma</li></ul>		ructure, and Obj	ect Recor	d 🗌 Li	istrict Re near Fe lilling Sta	eature F			Art Record ot Record graph R	d	Other: (Lis	st)	

State of California — The Re	sources Agency		Prima	n, #				
DEPARTMENT OF PARKS A	AND RECREATION		HRI#	y #				
PRIMARY RECOR	ט		Trinon	nial				
	Other Lietin		NRHP	Status Co	de	3D		
	Other Listin Review Cod		Reviewer			D	ate	
Page 12 of 27	Resource N	ame or #: (	Assigned	by recorde	er) Orchard	l Farm		
P1. Other Identifier:	Edward's Ranch residence							
P2. Location:	□ Not for Publication ⊠			a. Coun	ty Ventura			
and (P2b and P2c or b. USGS 7.5' Quad	P2d. Attach a Location Ma Saticoy Da	-	ssary.) T	; R	: 1/4 of	1/4 of Sec		B.M.
	Salicoy <b>Da</b> Edwards Ra		•	-	Santa Paula		, 93060	D.W.
c. Address:	han one for large and/linear		11	. Oity	Jama r aula			
•	rata (Enter Parcel #, legal de	,		, o resource.	elevation, etc.	mE/ . as appropriate)	mN	
	way and Southern Pacific Ra	•		·	•	ds	00 100 00	
	resource and its major elemen	te Include de	seian mata	riale condit	ion alterations s	Parcel No.	90-180-08	
• `	south of the office, is this or		•	•		,	ingles Favor	ara
casings. The house i	indows are found singly, in p is covered with medium horiz chimney punctuates the roo	zontal clapb	oard sidir	g and rest	s on a concrete	or wood pier foul	ndation cover	
P4. Resources Present	s: (List attributes and codes  ⊠ Building □ Structure  g (Photograph required for build	e 🗌 Object	Site		Element of [	HP33 - Farm/rai District □ Other ( cription of Photo: (V e #9, west elevation,	Isolates, etc.)	essioı
ili milita						Constructed/Ag rehistoric ⊠ Histo		es:
					1915-E			
					P7. Own	er and Address		
10 m	Reservation	Wa.		Miles.	Limoneira			
· HI				Ø. 7≡	90000	mings Road la, CA 93060		
					Do Book	rded by: (Name, a	offiliation and a	ddroc
					Judy Trien	n/San Buenaventura ounty Cultural Herita toria Ave.	a Research Ass	
The same of the sa					P9. Date	Recorded:	9/8/1995	
				100		vey Type: (Descr		
			A STATE OF THE PARTY OF THE PAR					
P11. Report Citation: (Cite s	survey report and other sources,	or enter "nor	ne")					
•	Associates, 1996, West Santa		•	eritage Surve	e <i>y, Phase V.</i> Gen	eral Services Admir	nistration	
Attachments ☐ NONE ☐ Location N ☐ Sketch Ma	,	Object Reco	rd 🗌 Line	rict Record ar Feature F ng Station R	Record 🗌 Artifad	Art Record	Other: (List)	

State of Californ DEPARTMENT PRIMARY	OF PARKS AN	ND RECREATION		Primary HRI # Trinomi					
		Oth	ner Listings		tatus Code		3D		
			view Code	_ Reviewer				Date	
Page 13 of	27	Res	source Name or #	: (Assigned b	y recorder)	Orchard	Farm		
P1. Other Id P2. Location	ո։	_	residence #10 ation ⊠ Unrestri cation Map as ne		a. County	Ventura			
•	7.5' Quad	Saticoy	Date 19:		; R ;	1/4 of	1/4 of Sec	;	B.M.
c. Addres	SS:	Ea	wards Ranch Roa	d	City S	anta Paula	Zip	93060	
d. UTM:	(Give more th	an one for large a	nd/linear resource	s) 11			mE/	mN	1
e. Other	Locational Da	ta (Enter Parcel #	, legal description	directions to	resource, ele	evation, etc.,	as appropriate)		
south Ranc		ay and Southern	Pacific Railroad tra	acks on the ea	ist side at en	d of Edward:	s Parcel No.	90-180-08	
P3. Descript	ion (Describe r	esource and its maj	or elements. Include	design, materi	als, condition,	alterations, si	ze, setting, and b		
pane wo door has porch ar	ood window ne s vertical pane nd changes to	ext to the front doc els. Changes to the	I skirt. A brick chin or and an aluminur is folk house with i phind the house is in fair condition.	n slider windo ts gable front	ws with plair and wing pla	n wood casing n are seen ir	gs north of the p n the partial enc	oorch. The sin losure of the	ngle
P4. Resourc	es Present		Structure		District 🔀	Element of D	HP2 - Single Fa istrict □ Other ription of Photo: (	(Isolates, etc	.)
P5a. Photogra	aph or Drawing	(Photograph requir	ed for buildings, stru	ctures, and obje	ects)	Residence	#10, west elevation	on, 5/08/95, #12 ge and Source	201 ces:
				4		☐ Pro	ehistoric 🛚 His	:oric □ Both	
						P7. Owne	r and Address		
				. 3		Limoneira ( 1141 Cumn Santa Paula			
		1000000			R.	Judy Triem		ra Research As	
	Edwards Di				L	P9. Date F	Recorded:	9/8/1995	
							ey Type: (Desc	ribe)	
•	•		er sources, or enter "	,		_			
			est Santa Clara Vall		-				
Attachments	<ul><li>NONE</li><li>Location Ma</li><li>X Sketch Map</li></ul>		cture, and Object Re		t Record Feature Reco Station Reco	ord 🗌 Artifact	Art Record   t Record  graph Record	Other: (List)	

State of Califor	rnia — The Res	ources Agency			Prim	ary #								
<b>DEPARTMEN</b>	T OF PARKS A	ND RECREATION			HRI i	•								
PHIMAK	/ RECORI	,			Trino	omial								
		Other	Listings		NRH	P Stat	us Co	de			3D			
			w Code		Review	er					Da	ate		
Page 14 of	<b>f</b> 27	Resou	urce Name	or #: (	Assigne	d by re	ecorde	er)	Orchard	l Farm				
P1. Other Id	dentifier:	Edward's Ranch - ba	arn											
P2. Locatio		☐ Not for Publication				a.	Coun	ty	Ventura					
•		P2d. Attach a Locat	-			; R			1/4 of	1	/4 of Sec			B.M.
	S 7.5' Quad	Saticoy	Date	1951	Т	, п		, Car	_	14		00000	,	D.IVI.
c. Addre			rds Ranch		4.4		City	Sar	ita Paula		Ζip	93060		
	•	nan one for large and/ ata (Enter Parcel #, le		,	11 rootions	to roo	ouroo	olov	ation ata	mE/	ropriato)		mN	
		vay and Southern Pac	•	•			•			, as app	торпате)			
Souli	TOTIZO FIEEV	vay and Southern Fac	UIIC Halliud	au liack	s at enc	i oi Eu	warus	пан	cii nu.	Par	rcel No.	90-180-0	08	
P3. Descript	tion (Describe	resource and its major e	elements. In	clude de	sign, ma	iterials,	conditi	ion, a	Iterations, s	ize, settii	ng, and b			
South o	of the residenti	al area is a cluster of	large barn	s. One	is Iona.	rectan	aular ii	n pla	n. one-and	d-a-half-	stories in	heiaht w	∕ith a	
The bui	lding rests on	e sliding wood doors of concrete piers at the	corners. Ti	he build	ding is in	fair co	onditio	n.	a ballon a	adition	o locatoa	ar ine w		<i>.</i>
P4. Resource	es Present	s: (List attributes and  ⊠ Building □ Sta  g (Photograph required to	ructure	Object		□ Di	strict	•	P5b. Desc	District (	Farm/ran  Other ( f Photo: (V  vation, 5/00	lsolates, iew, date	, acces	sioı
											u <b>cted/Ag</b> o c ⊠ Histo			<b>S</b> :
									1883-1930	)-E				
									P7. Own	er and A	Address			
									Limoneira	, ,				
				-9					1141 Cum Santa Pau	•				
	1 2 p. J					in the second			DQ Daga	rded b.	ı (Nama a	ffiliation	and an	dros
									Judy Triem	n/San Bud ounty Cul toria Ave.	r: (Name, a enaventura Itural Herita	Researc	h Asso	
		C. Sec. S.	-								1.			
		THE PARTY OF THE P							P9. Date			I		
	and the state of								P10. Surv	иеу Тур	e: (Descri	be)		
						W. 5	1		Intensive					
	Constitution of the		Destruction of the	1000000	A STREET	12 41								
P11. Report C	itation: (Cite s	urvey report and other so	ources, or er	nter "nor	ne")									
San Buenaver	ntura Research	Associates, 1996, West	Santa Clara	Valley	Cultural I	Heritage	e Surve	y, Ph	<i>ase V.</i> Gen	eral Serv	ices Admin	istration		
Attachments	□ NONE	Continuation She		ot Poss		strict Re		locor.	Rock		_	ther: (Lis	st)	
	<ul><li>☐ Location M</li><li>☒ Sketch Ma</li></ul>			oi necoi			ature R ation Re			t Record graph Re				

State of California — The Re			Primary	#							
PRIMARY RECOR			HRI#								
THIMAITT HEOON			Trinomi					20			
	Other Li	istings	NRHP S	tatus Co	ode			3D			
	Review		Reviewer						Date _		
Page 15 of 27		ce Name or #: (	Assigned b	y recorde	er)	Orchard	l Farm				
P1. Other Identifier:	Edwards Ranch - barns	_	. al	o Cour	atu I	/ontura					
P2. Location:	□ Not for Publication r P2d. Attach a Location	<del></del>		a. Cour	nty v	entura/					
b. USGS 7.5' Quad	Saticov	Date 1951		; R	;	1/4 of	1	/4 of Se	С	;	B.M.
c. Address:	,	ls Ranch Road		City	Sant	a Paula		Zip	9306	0	
	han one for large and/lin	near resources)	11 ;	,			mE/			mN	
•	ata (Enter Parcel #, lega	,	,	resource	, eleva	tion, etc.		ropriate)	)		
south of 126 Free	way and Southern Pacifi	ic Railroad track	s at end of	Edwards	s Ranci	h Rd.		. ,			
	•						Pa	rcel No.	90-180	0-08	
P3. Description (Describe	resource and its major ele	ments. Include de	esign, materia	als, condit	tion, alte	erations, s	ize, setti	ing, and b	)(		
corrugated metal an covered by large wo	d the building with board od doors rolling on metal	-and-batten sidi I tracks. The bui	ng. A large ilding is in fa	openings air condit	s on th	e soutne	rn and r	nortnern (	eievatio	ns are	
				<b>.</b>			L/Doo				
P3b. Resource Attribute P4. Resources Present P5a. Photograph or Drawin	Building □ Structure	cture		District	⊠ Ele	P5b. Des	District cription o	- Farm/ra ☐ Other of Photo: ( evation, 5/	(Isolate (View, da	te, acce	ssioı
P4. Resources Present	Building □ Structure	cture	☐ Site ☐	District	Ele	P5b. Deso Barn, north	District cription of nwest ele Constr	☐ Other	(Isolate (View, da /03/95, 00	ite, acce 601 Source	
P4. Resources Present	Building □ Structure	cture	☐ Site ☐	District	⊠ Ele	P5b. Desi Barn, north P6. Date ☐ P	District cription of nwest ele Constr rehistor	☐ Other of Photo: ( evation, 5/ ructed/A ic ⊠ His	(View, da (View, da (03/95, od ge and	ite, acce 601 Source	
P4. Resources Present	Building □ Structure	cture	☐ Site ☐	District	⊠ Ele	P5b. Desi Barn, north P6. Date P1900-E	District cription of the cript	Other of Photo: ( evation, 5/ ructed/A ic M His	(View, da (View, da (03/95, od ge and	ite, acce 601 Source	
P4. Resources Present	Building □ Structure	cture	☐ Site ☐	District	⊠ Ele	P5b. Desi Barn, north P6. Date ☐ P	District cription conwest ele Constr rehistor er and A Compan mings Re	Other of Photo: ( evation, 5/ ructed/A ic Mis  Address	(View, da (View, da (03/95, od ge and	ite, acce 601 Source	
P4. Resources Present	Building □ Structure	cture	☐ Site ☐	District	⊠ Ele	P5b. Desc Barn, north P6. Date P900-E P7. Owned Limoneira	District cription conwest ele Constr rehistor er and A Compan mings Re	Other of Photo: ( evation, 5/ ructed/A ic Mis  Address	(View, da (View, da (03/95, od ge and	ite, acce 601 Source	
P4. Resources Present	Building □ Structure	cture	☐ Site ☐	District	⊠ Elee	P5b. Desc Barn, north  P6. Date  P900-E  P7. Owned  Indian Common Santa Paul  P8. Reco	Constrict Constrict Constrict Constrict Constrict Constrict Constrict Companies Compan	☐ Other of Photo: ( evation, 5/ ructed/A ic ☑ His  Address by oad 3060  y: (Name, uenaventu ultural Herie.	r (Isolate (View, da /03/95, 00 ge and storic	Source Both	s:
P4. Resources Present	Building □ Structure	cture	☐ Site ☐	District	Elec I I I I I I I I I I I I I	P5b. Designar, north P6. Date P6. Date P7. Owner  I 141 Cum  Banta Pau  P8. Reco  Judy Trien  Jentura Co  Jentura Co  Jentura, Co  Jentura, Co	Constrict Constrict Constrict Constrict Constrict Companies Compan	☐ Other of Photo: ( evation, 5/ ructed/A ic ☑ His  Address ay: (Name, lienaventu ultural Hen e)	t (Isolate (View, da (View, da (View, da (View, da (View), da (Vie	Source Both  n, and a	s:
P4. Resources Present	Building □ Structure	cture	☐ Site ☐	District	Elec II	P5b. Desc Barn, north  P6. Date  P900-E  P7. Owner  imoneira  141 Cum  Santa Pau  P8. Reco  ludy Trien  /entura Co  /entura, Co /entura, Co /entura, Co /entura, Co P9. Date	Constrict cription of the construction of the	Other of Photo: ( evation, 5/ ructed/A ric Mis  Address  Address  () () () () () () () () () () () () ()	t (Isolate (View, da (View	Source Both	s:
P4. Resources Present	Building □ Structure	cture	☐ Site ☐	District	Elec I I I I I I I I I I I I I	P5b. Desc Barn, north  P6. Date  P900-E  P7. Owner  imoneira  141 Cum  Santa Pau  P8. Reco  ludy Trien  /entura Co  /entura, Co /entura, Co /entura, Co /entura, Co P9. Date	Constrict cription of the construction of the	☐ Other of Photo: ( evation, 5/ ructed/A ic ☑ His  Address ay: (Name, lienaventu ultural Hen e)	t (Isolate (View, da (View	Source Both  n, and a	s:
P4. Resources Present	Building □ Structure	cture	☐ Site ☐	District	Elec I I I I I I I I I I I I I	P5b. Descipant P5b. Descipant P6. Date P7. Owner P7. Owner P8. Reconventura Conventura Conventura Conventura, Conv	Constrict cription of the construction of the	Other of Photo: ( evation, 5/ ructed/A ric Mis  Address  Address  () () () () () () () () () () () () ()	t (Isolate (View, da (View	Source Both  n, and a	s:
P4. Resources Present  P5a. Photograph or Drawin  P11. Report Citation: (Cite s	■ Building □ Struct  Ing (Photograph required for	cture Object buildings, structure	Site res, and objective.	District ects)	Elec II	P5b. Designaria, north  P6. Date P6. Date P7. Owner  F7. Owner  F7	Constrict cription of the construction of the	Other of Photo: ( evation, 5/ ructed/A ric Mis  Address  Ny oad 3060  y: (Name, venaventu ultural Heri e)  ded: pe: (Desc	r (Isolate (View, da /03/95, 00 ge and storic	source Both  n, and a	s:
P4. Resources Present  P5a. Photograph or Drawin	■ Building □ Struct  Ing (Photograph required for	cture Object buildings, structure buildings, structure crees, or enter "nor anta Clara Valley"	Site res, and objective.	District ects)	Elec II	P5b. Descaration, north P6. Date P6. Date P7. Owner I 1900-E P7. Owner I 141 Cum Banta Pau P8. Reco I 141 Cum P9. Date P10. Surv Intensive  See V. Gen	Constrict cription of the construction of the	Other of Photo: ( evation, 5/ ructed/A ric Miss  Address  Address  Y: (Name, Juneau Herric)  Juneau Herric  Company  Juneau Herric  Juneau He	r (Isolate (View, da /03/95, 00 ge and storic	source Source Both  n, and action Associated	s:

DEPARTMENT	rnia — The Res I OF PARKS AI I RECORL	ND RECREATIO	N		Primary # HRI # Trinomia	_					
			Other Listings		NRHP Sta	atus Coo	de	3D -			
Pogo 16 of	F 07		Review Code		eviewer _	rocordo	·) Oroboro		Date		
Page 16 of P1. Other Ic P2. Locatio and (P2I	lentifier: n:	Edward's Rand  ☐ Not for Pub	Resource Nam ch - implement s olication ⊠ Un Location Map a	shed restricted	•	a. Count	,	rami			
-	3 7.5' Quad	Satico				R	; 1/4 of	1/4 of Sec	•	;	B.M.
c. Addre	ss:		Edwards Ranci	h Road		City	Santa Paula	Zip	93060		
d. UTM:	(Give more th	an one for larg	e and/linear res	ources)	11 ;			mE/		mN	
e. Other	Locational Da	ata (Enter Parce	el #, legal descri	iption, dire	ctions to re	source,	elevation, etc.	, as appropriate)			
	n of 126 Freev ch Rd.	vay and Southe	rn Pacific Railro	oad tracks	on west sid	de at end	l of Edwards	Parcel No.	90-180-0	08	
P3. Descript	tion (Describe	resource and its	major elements. I	nclude desig	gn, material	s, conditio	on, alterations, s	size, setting, and be			
P3b. Resour	rce Attributes	: (List attribute	s and codes)	HP	33 - Farm/ı	ranch		HP4 - Ancillary	Building		
P4. Resourc	es Present	Building	☐ Structure ☐	☐ Object ☐	☐ Site ☐ [	District 🕽	Element of [	District $\square$ Other	(Isolates,	etc.)	
P5a. Photogra	aph or Drawing	g (Photograph red	quired for building	s, structures	s, and objec	ts)		cription of Photo: (ˈ ˈshed, northeast ei		•	
-								Constructed/Agrehistoric ⊠ Hist			<b>;</b> :
				- 20	-		1920-E				
100								er and Address			
200								mings Road la, CA 93060			
			0	***			Judy Trien		a Researc	h Assoc	
							P9. Date	Recorded:	11/16/	/1995	
							P10. Sur Intensive	vey Type: (Desc	ribe)		
-	,		other sources, or e		•	2					
San Buenaver Attachments			•	ra Valley Cu				eral Services Adm		+\	
Auacimients	<ul><li>NONE</li><li>Location Mag</li><li>X Sketch Mag</li></ul>	. — .	on Sneet Structure, and Obj gical Record	ject Record		Record Feature Re Station Re	ecord 🗌 Artifad	Art Record  ct Record graph Record	Other: (List	ı)	

State of California — The Resources Agency DEPARTMENT OF PARKS AND RECREATION PRIMARY RECORD		N	Primary #HRI # Trinomial						
			Oth I !- I!	NRHP	Status Co	de	3D		
			Other Listings Review Code	Reviewe	r			Date	
Page 17 of	27		Resource Name	or #: (Assigned	by recorde	r) Orchard	l Farm		
P1. Other Ide	n: [	Not for Pub	ch- walnut dehydr olication ⊠ Unre	stricted	<i>e #5</i> <b>a. Coun</b> t	ty Ventura			
•	and P2c or P 7.5' Quad	2d. Attach a Santa P	Location Map as aula Date	necessary.) 1951 T	; R	; 1/4 of	1/4 of Sec	;	B.M.
c. Addres		West	Telegraph Road		•	Santa Paula	Zip	93060	
		n one for larg	e and/linear resou	rces) 11	;		mE/	mN	ı
		_	el #, legal descript		o resource,	elevation, etc.			
South	of Telegraph I	Road along e	ast side of Orchard	d Farm Road			,		
							Parcel No.	96-010-01	
•	,		major elements. Incl	•	·		, 0,		
ridge line west end is covere	e. The gable or d is partially op ed with vertical	n the eastern en with corrug wide board s	•	n and forms a s . There are oth	hed roof tha er small ope	at extends low enings on the n	on the corner of t orth side of the b	the building. T building. The b	The puilding
	hipped roof res arport attached		ated west of the ba side.	arn directly alon	g the dirt ro	ad. It is covere	ed with small cond	crete block sid	ling
P4. Resource		■ Building	☐ Structure ☐ C	Object   Site		☑ Element of [	HP33 - Farm/ra District □ Other cription of Photo: (\	(Isolates, etc.	
Poa. Priotogra	pn or Drawing (	Photograph re	quired for buildings,	structures, and o	ojecis)	Barn, north	hwest elevation, 8/2	21/95, #1612 ge and Sourc	
#			- /-				rehistoric X Hist alnut dehydrator)	oric Both	
1 3						P7. Own	er and Address		
							Company mings Road da, CA 93060		
				NA.		Judy Trien	orded by: (Name, n/San Buenaventur	a Research As	
100						800 S. Vic Ventura, C		rage Board	
						P9. Date	Recorded:		
						P10. Sur Intensive	vey Type: (Desc	ribe)	
P11. Report Ci	tation: (Cite surv	vey report and	other sources, or ent	ter "none")					
			6, West Santa Clara						
Attachments	<ul><li>NONE</li><li>Location Map</li><li>X Sketch Map</li></ul>		ion Sheet Structure, and Objec ogical Record	t Record 🗍 Line	rict Record ear Feature R ng Station Re	ecord 🗌 Artifad	Art Record  ct Record graph Record	Other: (List)	

DEPARTMEN <sup>*</sup>	rnia — The Reso ΓΟΓ PARKS ΑΝ Γ <b>RECORD</b>	ND RECREATIO	N		Prima HRI # Trino	· _							
			O41 1 !-	<b>.</b>		P Status	Code			3D			
			Other Lis Review C	•	Reviewe	er				Date	e		
Page 18 of	27		Resource	Name or #	#: (Assigne	d by reco	rder)	Orchard	Farm				
P1. Other lo P2. Locatio and (P2)	n:	Edwards Rand ☐ Not for Pub P2d. Attach a	blication	<del></del>		a. Co	ounty	Ventura					
b. USGS	6 7.5' Quad	Satico	oy .	Date 19	51 <b>T</b>	; R	;	1/4 of	1/4 of	f Sec	;		B.M.
c. Addre	ss:		Edwards	Ranch Roa	ad	С	ity Sa	nta Paula		Zip 9	93060		
d. UTM:	(Give more th	an one for larg	e and/line	ar resource	es) 11	;			mE/		n	ıΝ	
e. Other	Locational Da	ıta (Enter Parc	el #, legal	description	, directions	to resour	ce, ele	vation, etc.,	as appropri	iate)			
south	of 126 Freew	ay and Southe	ern Pacific	Railroad tra	acks at end	of Edwa	rds Raı	nch Rd.	5				
DO December	dan (Danadha)	resource and its									)-180-08		
A large roof tha	open sided bu t projects out d	illding stands a	it the sout sides. The	nern eage c building is	or the cluste covered wit	r of buildi th corruga	ings. It ated me	nas a medii etal siding.	um-pitcnea	gable co	orrugated	a mei	tai
P4. Resource	es Present	: (List attribute  Building  Chotograph rea	☐ Struct	ure 🗌 Obje		☐ Distri	Ū		HP33 - Far histrict □ O ription of Pho west elevatio	ther (Iso oto: (Viev	olates, et w, date, a		sioı
								□ Pr	Constructe ehistoric ⊠	•			:
				17	1			1920-E P7. Owne	er and Addı	ress			
									Company nings Road a, CA 93060				
	er.	2 5-A-3	e le le					Judy Triem		entura R	Research A		
				-					Recorded:	Dogovilo.	11/16/19	995	
					110			Intensive	ey Type: ([	Jeschbe	7)		
-	•	rvey report and		-	•	1				A =1			
San Buenaver  Attachments	Itura Research /  NONE Location Ma Sketch Map	. — 0	ion Sheet	ınd Object Re	☑ Disecord ☐ Lin	leritage Su trict Recor ear Featur ling Station	rd re Recoi	☐ Rock A	eral Services Art Record t Record graph Record	Oth	tration er: (List)		

State of California — The DEPARTMENT OF PARK PRIMARY RECO	S AND RECREATION	Prima HRI # Trinor				
	Other Listin	ngs	Status Code		3D	
Dogo 10 of 07	Review Co		-	Orabard Form Box	Date	
Page 19 of 27 P1. Other Identifier: P2. Location: and (P2b and P2c	Edward's Ranch Employed  ☐ Not for Publication  ☐ or P2d. Attach a Location M	Unrestricted		Orchard Farm - Rog Ventura	дег ноаа	
b. USGS 7.5' Qua	d Saticoy Da	ate 1951 T	;R ;	1/4 of 1/4 o	f Sec ;	B.M.
c. Address:	Roger Road	d	City San	ta Paula	Zip <i>93060</i>	
,	e than one for large and/linear I Data (Enter Parcel #, legal de	,	; o resource, eleva	<b>mE/</b> ation, etc., as appropr	mN iate)	
Located on Rog south of Santa	ger Road, north of Santa Clara Paula Freeway (Hwy 126)	River bed, east of Ed	dwards Ranch Ro		No. <i>90-180-08</i>	
P3. Description (Descr	ibe resource and its major elemer	nts. Include design, mate	erials, condition, al	terations, size, setting, a	and b	
lattice vents under	ard siding and rests on a wood r the gable ends. A brick chimr s with plain wood casings. The	ney is located on the e	east side of the h			
P4. Resources Preser	utes: (List attributes and codes  nt ⊠ Building □ Structure  wing (Photograph required for buil	e   Object  Site	ojects)	•	Other (Isolates, etc.) oto: (View, date, acces	2
				☐ Prehistoric ☒ 1920-E  P7. Owner and Addi Limoneira Company 1141 Cummings Road Santa Paula, CA 93060		
				P8. Recorded by: (N Judy Triem/San Buenav Ventura County Cultura 800 S. Victoria Ave. Ventura, CA 93009	ventura Research Asso	
				P9. Date Recorded: P10. Survey Type: (Intensive	<i>9/12/1995</i> Describe)	
P11. Report Citation: (Cit	te survey report and other sources	, or enter "none")				
•	rch Associates, 1996, <i>West Santa</i> Continuation Sheet n Map Building, Structure, and	Clara Valley Cultural He	eritage Survey, Pha rict Record ear Feature Record ng Station Record	☐ Rock Art Record	Other: (List)	

State of California — The Resources Agency
DEPARTMENT OF PARKS AND RECREATION

#### **CONTINUATION SHEET**

Primary #	
HRI#	
Trinomial	

Page 20 of 27

Recorded by:

Resource Name or #: (Assigned by recorder)

Judy Triem/San Buenaventura Research Assoc.


Orchard Farm - Roger Road **Date** 9/12/1995

★ Continuation □ Update

P3. Description [continued]

Barn

West of the house is a single car flat roofed garage and a large two-story barn. The barn is built against the hillside and has a long saltbox type roof on the east side with a gable roof on the taller west side. The barn is covered with wide vertical board siding.



Description of Photo: (View, date, accessio Barn, east elevation, 5/08/95, #1211

DPR 523L (1/95)

San Buenaventura Research Associates

State of Califor	nia – The Resc	ources Agency ND RECREATIO	NNI		Primary #	·					
	RECORD		VIN.		HRI # Trinomial						
					NRHP Sta	· · · · · · · · · · · · · · · · · · ·	9	31	כ		
			Other Listings Review Code	Re	viewer				Date		
Page 21 of	27		Resource Name	e or #: (As	signed by	recorder)	Orchard	l Farm			
P1. Other Id	n:	☐ Not for Pul	ch - Roger G. Ed blication ⊠ Unr	estricted	a	a. County	Ventura				
	and P2c or i 7.5' Quad	P2d. Attach a Satico	Location Map a		ary.) T       ;   l	R;	1/4 of	1/4 of S	ec	;	B.M.
c. Addres			Roger Road		. ,	City 5	Santa Paula	Z	ip <i>93060</i>	)	
d. UTM:	(Give more th	an one for larg	je and/linear reso	ources) 1	1 ;			mE/		mN	
e. Other	Locational Da	ıta (Enter Parc	el #, legal descri	ption, direc	ctions to re	source, e	levation, etc.	, as appropriate	∍)		
		Road, north of Ila Freeway (H	Santa Clara Rive wy 126)	er bed, eas	st of Edwai	rds Ranch	n Road and	Parcel No	o. 90-180	-08	
P3. Descript	ion (Describe r	esource and its	major elements. Ir	nclude desig	gn, materials	s, condition	n, alterations, s	ize, setting, and	b		
eastern wood do shed roo elevation The hou horizont	elevation, has oor has four pa of, projects fro n, over the sta use features th al beveled sid n with only mi	a small concranes in the upport the center of the center o	o has a French of the stoop and brown out of the house. A very first floor windown a wood and contracted blook. A concrete blook.	ick founda la projects ery large w ws have sl e east, the oncrete pie	tion with a over the prindow, divindow, divinded in the controller of the controller over the controller o	centered orch. A la ided into i ings with p n the cent on covere	door flanked rge rectangu four narrow polain wood cater of the root d with a verti	by casement was lar bay windown anes, is located is located is ings on the second board skirt.	windows. The covered on the econd floco covered verse to the covered verse	The sing with a seastern or windo with wide se is in g	ale short ws. e lood
P3b. Resource		: (List attribute	es and codes)		<i>33 - Farm/r</i> ∃ Site □ □		Element of [	<i>HP2 - Single</i> District ☐ Othe	•		
P5a. Photogra	aph or Drawing	(Photograph re	quired for buildings	s, structures	, and object	is)		cription of Photo	,		sioı
11.00 p.					. ) -	· · · · · · · · · · · · · · · · · · ·	P6. Date	, north elevation, Constructed/A rehistoric ⊠ H	Age and S	Sources	<b>}</b> :
			-			31					
1		DA IN					P7. Own	er and Addres	s		
A.					1			Company mings Road la, CA 93060			
							Judy Trien		tura Reseal	rch Assoc	
	Out of the second			2712			P9. Date	Recorded:	9/12	/1995	
	45-27						P10. Surv	vey Type: (De	scribe)		
P11. Report Ci	itation: (Cite su	rvey report and	other sources, or e	enter "none"	)						
San Buenaven Attachments	NONE		Structure, and Obje	,	□ District F		Rock		ministratior Other: (L		
	X Sketch Map	Archaeolo	ogical Record		☐ Milling S	Station Rec	ord 🗌 Photo	graph Record			

State of California — The Resources Agency	Primary #
BUILDING, STRUCTURE, AND OBJECT RECORD	HRI #
	Status Code 3D
Page 22 of 27  Resource Name or #: (Assigned by recorder)	Orchard Farm
nesource Maine of #. (Assigned by recorder)	Olchaid Failli
B1. Historic Name: Roger G. Edwards Residence	
B2. Common Name:	
B3. Original Use: single family residence B4. Present Use	: same
B5. Architectural Style: Prairie	
<b>B6. Construction History:</b> (Construction date, alterations, and date of alterations)	
1910-E; Carleton Monroe Winslow, remodel, 1929 ( may have been interior, beca	use exterior appears original)
B7. Moved?   No  Yes  Unknown Date: Original Local	tion:
B8. Related Features: garage, shed	
<b>3 3</b>	
B9a. Architect: Albert C. Martin b. Builder: unkn	
3	a: West Santa Clara Valley
Period of Significance: 1860-1946 Property Type: ranch buildings	Applicable Criteria: A, C
(Discuss importance in terms of historical or architectural context as defined by theme, period	
The Roger Edwards residence and grounds are significant architecturally becau Albert C. Martin. Martin designed the Ventura County Courthouse in 1912 in	
Ventura County, both public buildings and private residences for local ranchers.	
Angeles where it continues today under his son and grandsons. The firm attained	d notoriety in Los Angeles, with their joint design
for the Los Angeles City Hall in the 1920s and the Million Dollar Theater in 1918 to	name just a few.
Roger G. Edwards, one of the five children of Samuel Edwards, managed the Ed	dwards Ranch from about 1906 until 1946 when
Eliot Blanchard became manager. Roger Edwards served on the board of se	veral local banks and was elected to the state
assembly from Ventura County in 1916. In 1985 the ranch (Samuel Edwards become the largest agri-business in the Santa Clara Valley today.	s Associates) joined the Limoneira Company to
become the largest agri-business in the Santa Glara valley today.	
B11. Additional Resource Attributes: (List attributes and codes) HP33 - Farm/ranch	HP2 - Single Family Property
B12. References:	
Gebhard, David. A Catalog of the Architectural Drawing Collection,	(Sketch Map with north arrow required.)
UCSB, 1983	
Interview with Brooke Sawyer, 12/5/95; Interview with Elizabeth Blanchard, 3/14/96	
Bianonaid, 6/14/30	
B13. Remarks:	
B14. Evaluator: Judy Triem	
Date of Evaluation: 11/15/1995	
(This space reserved for official comments.)	

State of California — T DEPARTMENT OF PA CONTINUATIO	RKS AND RECREATION	Primary # HRI # Trinomial	
Page 23 of 27	Resource Name or #: (Assigned by recorder)	Orchard Farm	

Date 9/12/1995

★ Continuation □ Update

Roger G. Edwards Residence

Recorded by: Judy Triem/San Buenaventura Research Assoc.

A formal garden surrounds the front and sides of the house and contains numerous ornamental trees and shrubs with vast expanses of lawn. On the west side of the house is a tennis court surrounded by a brick wall.

The house is located in the middle of a lemon orchard accessed down a long private drive from the main road, itself a private road called Roger Road. Behind the main house is a two-car garage with a gable roof and wide horizontal siding. To the east is a small gable roofed shed with horizontal siding.

State of Califor	rnia — The Resou	rces Agency			Prima	arv #							
DEPARTMENT OF PARKS AND RECREATION				HRI #									
PRIMARY RECORD				Trinomial									
		Oth	er Listings		NRH	P Statı	us Code			3D			
			view Code	F	Reviewe	er				Da	te		
Page 24 of	f 27	Res	source Name	or #: (/	Assigne	d by re	corder)	Orchard	d Farm				
P1. Other lo		Charles F. Beckw											
P2. Locatio		Not for Public				a.	County	Ventura					
•	o and P2c or P § 7.5' Quad	2d. Attach a Loc Saticoy	cation Map a Date	s neces 1951	ssary.) T	; R		1/4 of	1/4 of	Sec			B.M.
c. Addre		•	legraph Road		•	,	•	anta Paula	174 01		93060	,	D
	· ·	n one for large a			11		Oity 3	arna r auia	<b>-</b>	Ζip	30000	N1	
	•	a (Enter Parcel #		,		to reso	ource, ele	evation etc.	mE/ as appropri	ate)		mN	
0. 01.101	Localional Bate	(2.1101 1 0.001 #	, logal accomp	7.11011, GII	00110110	10 1000	, c.,	ovanon, oto.	, ao appropri	uio,			
									Parcel I	No. 9	6-010-0	12	
P3. Descript	tion (Describe re	source and its maj	or elements. In	clude de	sign, ma	terials,	condition,	alterations, s	size, setting, a	nd b			
capped are dou top. The rests or	stone balustrad ble-hung and fix e centered front n a concrete per	and beams. The le. A three-part sed with diamond door is flanked bimeter foundations and a split rail	lanted bay wi I shaped pand By two narrow In. The house	ndow is es in the sideligh is set ba	located upper parts. The ack just	l at the portion house slightly	southea of the sa is cover from the	st corner. To ash and woo ed with med e main road	he medium-wod moulding lium horizont and has a si	vide wo s that a tal clap mall ya	ood sas are ang board s ard surro	sh wind led at t siding a	lows the and
P4. Resourc	es Present	(List attributes an   ☑ Building □  Photograph require	Structure	Object		☐ Dis	strict 🔀	P5b. Des Residence	cription of Pho e, northeast ele Constructe	ther (Is oto: (Vie evation,	solates, ew, date, 6/15/95	etc.) , access 5, #1505	5
Ling A.		<b>发</b> 力	100 AT			A	eg i	□ P	rehistoric 🛚	Histor	ic □B	oth	
		1	1				Fa	P7. Own	er and Addr	ess			
J			1						Company				
1140 Cummings Rd. Santa Paula, CA 93060													
9	WW	2 0200	N was N w		172								
							- N	Judy Trien		entura l	Researcl	h Assoc	
The same of the sa	- 12	22		当为				P9. Date	Recorded:		8/10/1	995	
		J. J. W.					V	P10. Sur Intensive	vey Type: ([	)escrib	ie)		
•	•	ey report and othe	=		•			_					
		sociates, 1996, W		a Valley C		Ū	•						
Attachments	<ul><li>NONE</li><li>Location Map</li><li>Sketch Map</li></ul>	<ul><li>X Continuation S</li><li>Building, Struger</li><li>Archaeologica</li></ul>	cture, and Obje	ect Recor	d 🗍 Lin		ecord ature Reco ation Reco	ord 🗌 Artifa	Art Record ct Record ograph Record	_	her: (List	1)	

State of California — The Resources Agency DEPARTMENT OF PARKS AND RECREATION BUILDING, STRUCTURE, AND OBJECT RECORD	Primary # HRI #
Page 25 of 27	NRHP Status Code 3D
Resource Name or #: (Assign	
nesource Name of #. (Assign	nied by recorder) Orchard i aim
B1. Historic Name: Charles F. Beckwith Residence	
B2. Common Name: None	
B3. Original Use: ranch	B4. Present Use: ranch
B5. Architectural Style: Craftsman Bungalow	
<b>B6. Construction History:</b> (Construction date, alterations, and date of 1912-E	of alterations)
B7. Moved? ☑ No ☐ Yes ☐ Unknown Date:	Original Location:
<b>B8. Related Features:</b> garage, employee residences, sheds, w	ater-related buildings and structures
B9a. Architect: unknown	b. Builder: unknown
B10. Significance: Theme: Agriculture	Area: West Santa Clara Valley
Period of Significance: 1860-1946 Property Type:  (Discuss importance in terms of historical or architectural context as de	ranch buildings Applicable Criteria: A, C
acres of adjacent land and several older residences. It refl ancestors first came to the Santa Paula area in 1872 and even and Francis Beckwith families raised cattle and hogs and waln architecture and has maintained its integrity within its original ag	Family and became part of Orchard Farm (Edwards Ranch). The
	IP33 - Farm/ranch HP2 - Single Family Property
B12. References:  Alexander, W. Historical Atlas of Ventura County, 1912.	(Sketch Map with north arrow required.)
Gidney, Brooks & Sheridan. <i>History of Santa Barbara, San Luis Obispo &amp; Ventura Counties</i> . Chicago: Lewis Publishing Co., 191	13611
B13. Remarks:	13860
B14. Evaluator: Judy Triem	13244
Date of Evaluation: 11/15/1995	_ eso
(This space reserved for official comments.)	14 10 12908

State of California — The Resources Agency
DEPARTMENT OF PARKS AND RECREATION

#### **CONTINUATION SHEET**

Primary #	
HRI#	
Trinomial	


Page 26 of 27 Resource Name or #: (Assigned by recorder)

Orchard Farm

P3. Description [continued]

13282 W. Telegraph Road, employee residence

This is a one-story Cottage style residence, built ca 1912, with a rectangular plan and a medium-high pitched, hip roof covered with composition shingles. Exposed rafters are located under the open eaves. Windows are one-over-one wood sash with wood casings found in pairs or singly. A pergola extends from the north elevation. The house is covered with board-and-batten siding and rests on a concrete perimeter foundation.



Description of Photo: (View, date, accessio Residence, east elevation, 9/07/95, #1807

DPR 523L (1/95)

San Buenaventura Research Associates

State of California — The Resources Agency
DEPARTMENT OF PARKS AND RECREATION

#### **CONTINUATION SHEET**

Primary #	
HRI#	
Trinomial	

Page 27 of 27 Resource Name or #: (Assigned by recorder)


Orchard Farm

P3. Description [continued]

13284 W. Telegraph Road, employee residence

This is a one-story ranch style residence, built ca 1940, with a rectangular plan and a medium-pitched, hip roof covered with composition shingles. The house is covered with stucco siding and rests on a concrete perimeter foundation. The eaves are open. The house has medium steel casement windows with wooden shutters.

A dirt drive comes in along the east side of the residences adjacent to Todd Barranca. The houses have small yards with shrubs and chainlink fencing and are surrounded by lemon orchards. South of the houses is a metal implement shed with enclosed attached garage with wood windows and another shed overhanging the barranca housing water pumps and equipment. It appears to be some sort of diversion equipment through which the water is channeled.



Description of Photo: (View, date, accessio Residence, east elevation, 9/07/95, #1808

DPR 523L (1/95)

San Buenaventura Research Associates