# OLD TOWN SATICOY AREA PLAN COMMUNITY WORKSHOP#2 THURSDAY, 23 AUGUST 2012, 6:30 PM

Saticoy Community Center 11168 Violeta Street, Saticoy, CA 93005

OLD TOWN SATICOY AREA PLAN Ventura County, CA | 23 August 2012

### AGENDA

6:30	Introduction
	(County representatives)

- 6:45 Consultant Presentation (David Sargent)
- 7:30 Question and Answer (Consultant team and County representatives)
- 8:20 Concluding remarks (David Sargent, County representatives)
- 8:30 Adjournment

OLD TOWN SATICOY AREA PLAN Ventura County, CA | 23 August 2012



### SATICOY AREA PLAN



OLD TOWN SATICOY AREA PLAN Ventura County, CA | 23 August 2012

# TOWN PATTERN ANALYSIS

- Urban patterns
- Block structure
- Connectivity
- Public realm
- Building pattern
- Frontage types
- Historic patterns
- Mobility
- Health
- Sustainability



OLD TOWN SATICOY AREA PLAN Ventura County, CA | 23 August 2012

### EXISTING STREET NETWORK



#### OLD TOWN SATICOY AREA PLAN Ventura County, CA | 23 August 2012

### MISSING LINKS



OLD TOWN SATICOY AREA PLAN Ventura County, CA | 23 August 2012

### EXISTING AND MISSING SIDEWALKS



#### OLD TOWN SATICOY AREA PLAN Ventura County, CA | 23 August 2012

### PEDESTRIAN CHALLENGES



OLD TOWN SATICOY AREA PLAN Ventura County, CA | 23 August 2012

### STREETSCAPE



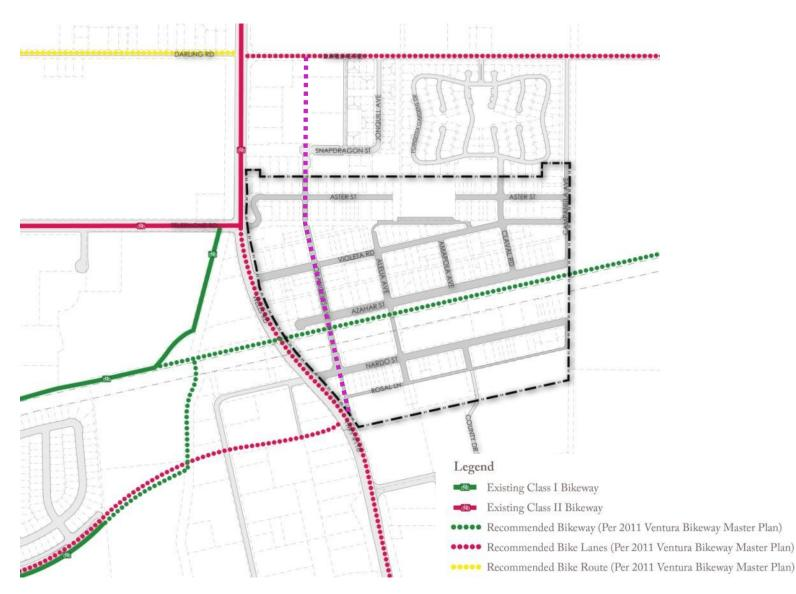
#### OLD TOWN SATICOY AREA PLAN Ventura County, CA | 23 August 2012

### STREETSCAPE CONDITIONS



OLD TOWN SATICOY AREA PLAN Ventura County, CA | 23 August 2012

### EXISTING BIKE ROUTES



OLD TOWN SATICOY AREA PLAN Ventura County, CA | 23 August 2012

### SARGENT TOWN PLANNING

for Southern California Association of Governments

### EXISTING GOLD COAST TRANSIT ROUTES



### OLD TOWN SATICOY AREA PLAN

#### SARGENT TOWN PLANNING for Southern California Association of Governments

Ventura County, CA | 23 August 2012

### ON-STREET PARKING INVENTORY



### OLD TOWN SATICOY AREA PLAN

#### SARGENT TOWN PLANNING for Southern California Association of Governments

Ventura County, CA | 23 August 2012

### CIVIC FACILITIES







OLD TOWN SATICOY AREA PLAN Ventura County, CA | 23 August 2012

### CIVIC FACILITIES



OLD TOWN SATICOY AREA PLAN Ventura County, CA | 23 August 2012

### HISTORIC BUILDINGS



#### OLD TOWN SATICOY AREA PLAN Ventura County, CA | 23 August 2012

### EXISTING TOWN CHARACTER



OLD TOWN SATICOY AREA PLAN Ventura County, CA | 23 August 2012

### TOWN CENTER CHARACTER



OLD TOWN SATICOY AREA PLAN Ventura County, CA | 23 August 2012

### NEIGHBORHOOD CHARACTER



OLD TOWN SATICOY AREA PLAN Ventura County, CA | 23 August 2012

### INDUSTRIAL CHARACTER



OLD TOWN SATICOY AREA PLAN Ventura County, CA | 23 August 2012

### UNRESOLVED CHARACTER





OLD TOWN SATICOY AREA PLAN Ventura County, CA | 23 August 2012

### INFILL DEVELOPMENT POSSIBILITIES



#### OLD TOWN SATICOY AREA PLAN Ventura County, CA | 23 August 2012

## WHAT WE'VE HEARD SO FAR

- Dead end and missing streets make it difficult to get in and out of Saticoy, and to get around town
- Saticoy's streets lack sidewalks and crosswalks, making it uncomfortable and dangerous to walk around town
- Need better bus stops, for Gold Coast and for school busses
- Traffic drives too fast and should be slowed down
- Saticoy Park is hidden and people don't feel safe there
- Want more comfortable, safe public gathering places, including the streets themselves, with some street furniture in the town center and better lighting
- Saticoy's town center should be more visible and attractive from Wells Road
- Would like to have more local serving commercial businesses and more local jobs
- There is currently a jumble of residential and industrial uses that should be better organized over time

# INITIAL SUGGESTIONS FOR ACTION

- 1. Add/improve gateways to Saticoy from Telephone Road, Wells Road and LA Avenue
- 2. Revitalize the Town Center with infill buildings, shared parking lots, new businesses, and streetscape improvements
- 3. Consolidate public gathering spaces and community facilities in the center of town, between Violeta and Azahar and near the Town Center
- 4. Consider reconfiguring the existing park to allocate money to new parks
- 5. Develop new commercial and housing at south gateway to LA Avenue
- 6. Extend Campanula across RR tracks to Nardo and reorganize industrial land in southeast corner of town to gain synergy with proposed new industrial to the south



## TELEPHONE ROAD EXTENSION

- 1. Add/improve gateways to Saticoy from Telephone Road, Wells Road and LA Avenue
- 2. Revitalize the Town Center with infill buildings, shared parking lots, new businesses, and streetscape improvements
- 3. Consolidate public gathering spaces and community facilities in the center of town, between Violeta and Azahar and near the Town Center
- 4. Consider reconfiguring the existing park to allocate money to new parks
- 5. Develop new commercial and housing at south gateway to LA Avenue
- 6. Extend Campanula across RR tracks to Nardo and reorganize industrial land in southeast corner of town to gain synergy with proposed new industrial to the south

### TELEPHONE ROAD/LA AVENUE CONNECTIONS



OLD TOWN SATICOY AREA PLAN Ventura County, CA | 23 August 2012

### TELEPHONE ROAD/LA AVENUE CONNECTIONS



OLD TOWN SATICOY AREA PLAN Ventura County, CA | 23 August 2012

### EXAMPLE OF POTENTIAL INFILL BUILDINGS



OLD TOWN SATICOY AREA PLAN Ventura County, CA | 23 August 2012

## TOWN CENTER INFILL & IMPROVEMENT

- 1. Add/improve gateways to Saticoy from Telephone Road, Wells Road and LA Avenue
- 2. Revitalize the Town Center with infill buildings, shared parking lots, new businesses, and streetscape improvements
- 3. Consolidate public gathering spaces and community facilities in the center of town, between Violeta and Azahar and near the Town Center
- 4. Consider reconfiguring the existing park to allocate money to new parks
- 5. Develop new commercial and housing at south gateway to LA Avenue
- 6. Extend Campanula across RR tracks to Nardo and reorganize industrial land in southeast corner of town to gain synergy with proposed new industrial to the south

### TOWN CENTER INFILL & IMPROVEMENT



OLD TOWN SATICOY AREA PLAN Ventura County, CA | 23 August 2012

### SIMPLE SHOPFRONT BUILDINGS



#### OLD TOWN SATICOY AREA PLAN Ventura County, CA | 23 August 2012

### TOWN CENTER INFILL & IMPROVEMENT



OLD TOWN SATICOY AREA PLAN Ventura County, CA | 23 August 2012

### SIMPLE SHOPFRONT BUILDINGS



#### OLD TOWN SATICOY AREA PLAN Ventura County, CA | 23 August 2012

### GAS STATION ADAPTIVE REUSE



OLD TOWN SATICOY AREA PLAN Ventura County, CA | 23 August 2012

### GAS STATION ADAPTIVE REUSE



OLD TOWN SATICOY AREA PLAN Ventura County, CA | 23 August 2012

### CROSSWALKS AND BULBOUTS



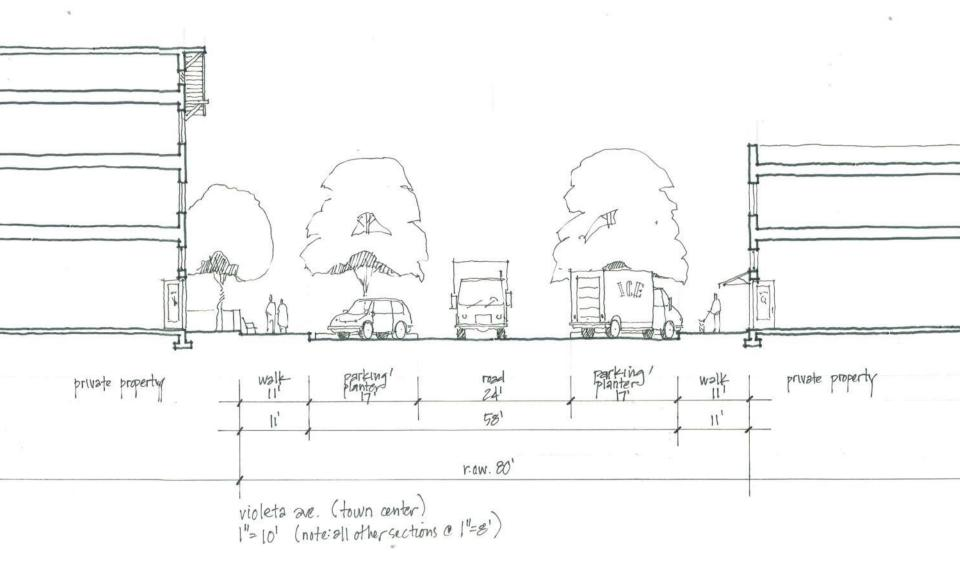
OLD TOWN SATICOY AREA PLAN Ventura County, CA | 23 August 2012

### MIDBLOCK CROSSWALK AND PASEO



#### OLD TOWN SATICOY AREA PLAN Ventura County, CA | 23 August 2012

## CROSS SECTION OF VIOLETA STREET

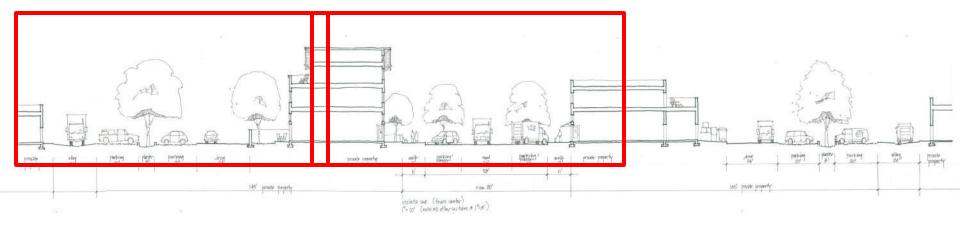


#### OLD TOWN SATICOY AREA PLAN

Ventura County, CA | 23 August 2012

### SARGENT TOWN PLANNING


### CROSS SECTION OF VIOLETA STREET



OLD TOWN SATICOY AREA PLAN Ventura County, CA | 23 August 2012

### SARGENT TOWN PLANNING

### CROSS SECTION OF VIOLETA STREET



OLD TOWN SATICOY AREA PLAN Ventura County, CA | 23 August 2012

### SARGENT TOWN PLANNING

### SHARED PARKING LOTS SIMPLY DETAILED



### OLD TOWN SATICOY AREA PLAN

Ventura County, CA | 23 August 2012

### SARGENT TOWN PLANNING

## SIMPLE LANDSCAPE AND FURNISHINGS






OLD TOWN SATICOY AREA PLAN Ventura County, CA | 23 August 2012

# VIOLETA/AZAHAR IMPROVEMENT & INFILL

- 1. Add/improve gateways to Saticoy from Telephone Road, Wells Road and LA Avenue
- 2. Revitalize the Town Center with infill buildings, shared parking lots, new businesses, and streetscape improvements
- 3. Consolidate public gathering spaces and community facilities in the center of town, between Violeta and Azahar and near the Town Center
- 4. Consider reconfiguring the existing park to allocate money to new parks
- 5. Develop new commercial and housing at south gateway to LA Avenue
- 6. Extend Campanula across RR tracks to Nardo and reorganize industrial land in southeast corner of town to gain synergy with proposed new industrial to the south

## POTENTIAL CIVIC PARK SITE



OLD TOWN SATICOY AREA PLAN Ventura County, CA | 23 August 2012

### VIOLETA/AZAHAR IMPROVEMENT & INFILL



OLD TOWN SATICOY AREA PLAN Ventura County, CA | 23 August 2012

### VIOLETA/AZAHAR IMPROVEMENT & INFILL



OLD TOWN SATICOY AREA PLAN

#### Ventura County, CA | 23 August 2012

### SARGENT TOWN PLANNING

# TOWN SCALE MULTI-FAMILY INFILL



OLD TOWN SATICOY AREA PLAN Ventura County, CA | 23 August 2012

### AZAHAR STREETSCAPE POTENTIAL



OLD TOWN SATICOY AREA PLAN Ventura County, CA | 23 August 2012

### SARGENT TOWN PLANNING

### AZAHAR STREET



### OLD TOWN SATICOY AREA PLAN

Ventura County, CA | 23 August 2012

### SARGENT TOWN PLANNING

### NEW DEPOT PARK

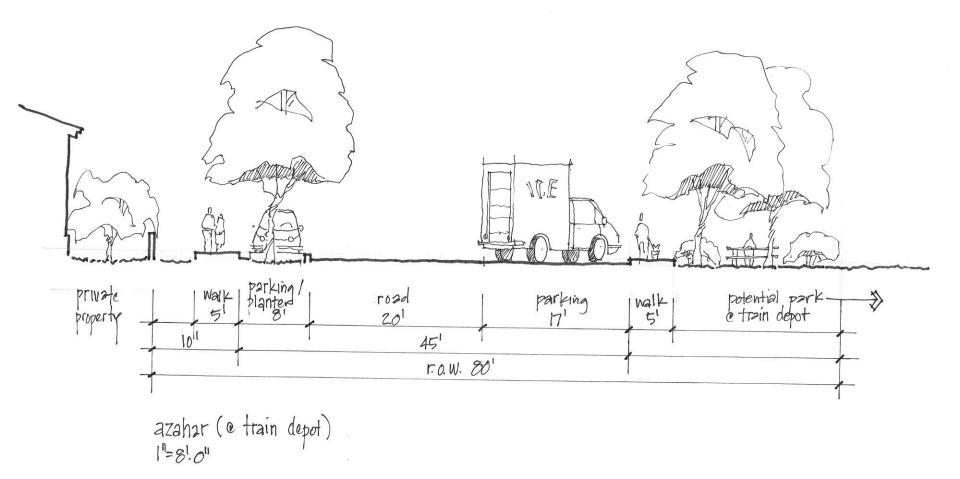


### OLD TOWN SATICOY AREA PLAN

Ventura County, CA | 23 August 2012

### SARGENT TOWN PLANNING

### CROSS SECTION OF AZAHAR STREET



OLD TOWN SATICOY AREA PLAN Ventura County, CA | 23 August 2012

### SARGENT TOWN PLANNING

### DEPOT RESTORATION



OLD TOWN SATICOY AREA PLAN Ventura County, CA | 23 August 2012

# TOWN SCALE MULTI-FAMILY INFILL



OLD TOWN SATICOY AREA PLAN Ventura County, CA | 23 August 2012

# SATICOY PARK AREA

- 1. Add/improve gateways to Saticoy from Telephone Road, Wells Road and LA Avenue
- 2. Revitalize the Town Center with infill buildings, shared parking lots, new businesses, and streetscape improvements
- 3. Consolidate public gathering spaces and community facilities in the center of town, between Violeta and Azahar and near the Town Center
- 4. Consider reconfiguring the existing park to allocate money to new parks
- 5. Develop new commercial and housing at south gateway to LA Avenue
- 6. Extend Campanula across RR tracks to Nardo and reorganize industrial land in southeast corner of town to gain synergy with proposed new industrial to the south



### SATICOY PARK



OLD TOWN SATICOY AREA PLAN Ventura County, CA | 23 August 2012

### SATICOY PARK RECONFIGURATION



OLD TOWN SATICOY AREA PLAN Ventura County, CA | 23 August 2012

### SATICOY PARK ACCESS



OLD TOWN SATICOY AREA PLAN Ventura County, CA | 23 August 2012

### SATICOY PARK







#### OLD TOWN SATICOY AREA PLAN Ventura County, CA | 23 August 2012

### NEW BOYS AND GIRLS CLUB



#### OLD TOWN SATICOY AREA PLAN Ventura County, CA | 23 August 2012

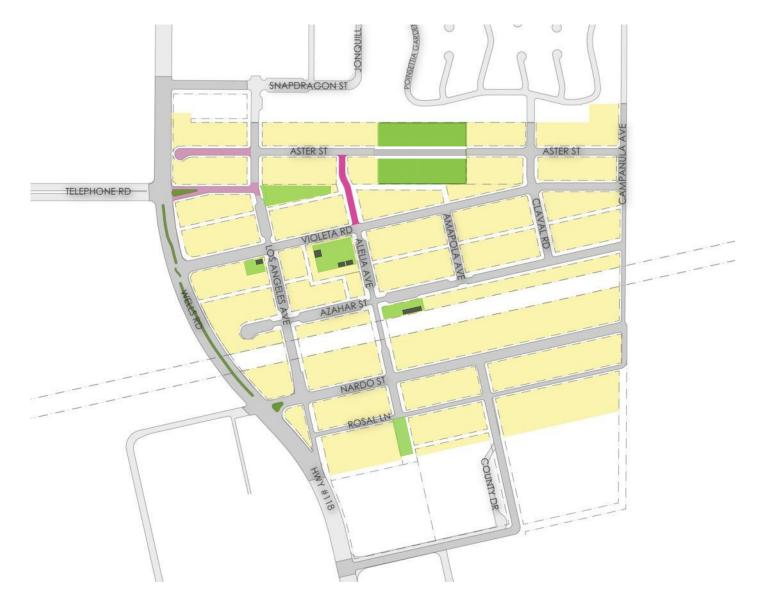
### SARGENT TOWN PLANNING

### OTHER TYPES OF NEIGHBORHOOD PARKS



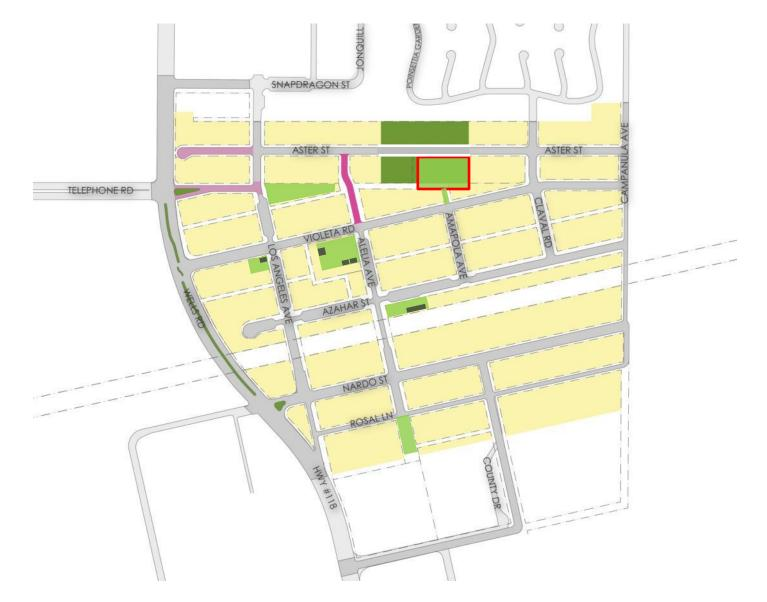
OLD TOWN SATICOY AREA PLAN Ventura County, CA | 23 August 2012

## POTENTIAL PHASED PARK RECONFIGURATION



#### OLD TOWN SATICOY AREA PLAN Ventura County, CA | 23 August 2012

## POTENTIAL PHASED PARK RECONFIGURATION



### OLD TOWN SATICOY AREA PLAN

#### SARGENT TOWN PLANNING for Southern California Association of Governments

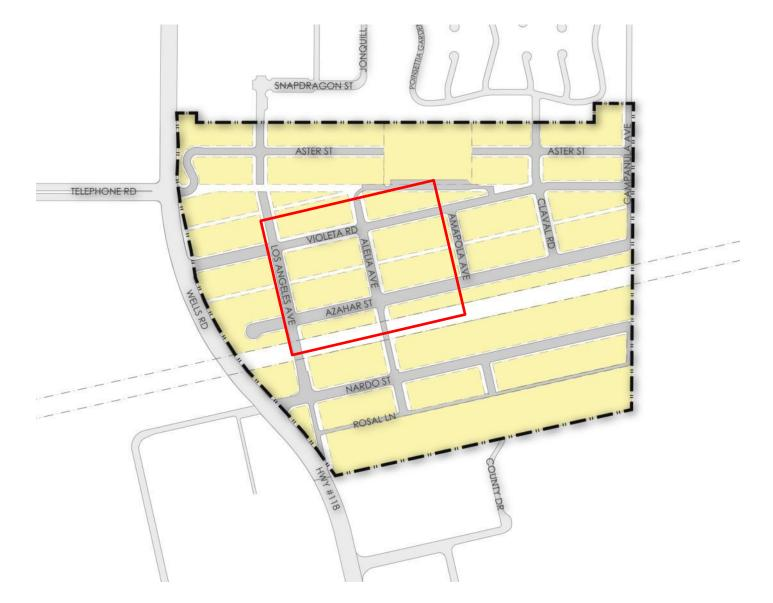
Ventura County, CA | 23 August 2012

# SATICOY PARK RECONFIGURATION



OLD TOWN SATICOY AREA PLAN Ventura County, CA | 23 August 2012

### VIOLETA/AZAHAR IMPROVEMENT & INFILL



#### OLD TOWN SATICOY AREA PLAN Ventura County, CA | 23 August 2012

# ALELIA MIXED-USE EXPANSION

- 1. Add/improve gateways to Saticoy from Telephone Road, Wells Road and LA Avenue
- 2. Revitalize the Town Center with infill buildings, shared parking lots, new businesses, and streetscape improvements
- 3. Consider reducing size of the existing park in favor of new parks elsewhere in town
- 4. Consolidate public gathering spaces and community facilities in the center of town, between Violeta and Azahar and near the Town Center
- 5. Develop new commercial and housing at south gateway to LA Avenue
- 6. Extend Campanula across RR tracks to Nardo and reorganize industrial land in southeast corner of town to gain synergy with proposed new industrial to the south

OLD TOWN SATICOY AREA PLAN Ventura County, CA | 23 August 2012



### ALELIA MIXED-USE EXPANSION



OLD TOWN SATICOY AREA PLAN Ventura County, CA | 23 August 2012

### EXAMPLE OF GARDEN HOUSING

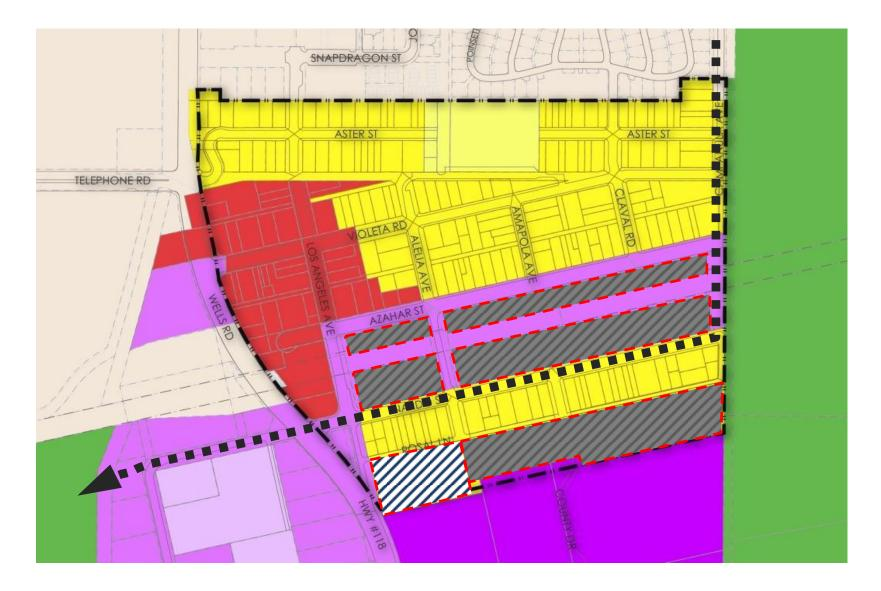


OLD TOWN SATICOY AREA PLAN Ventura County, CA | 23 August 2012

# AMAPOLA INDUSTRIAL EXPANSION

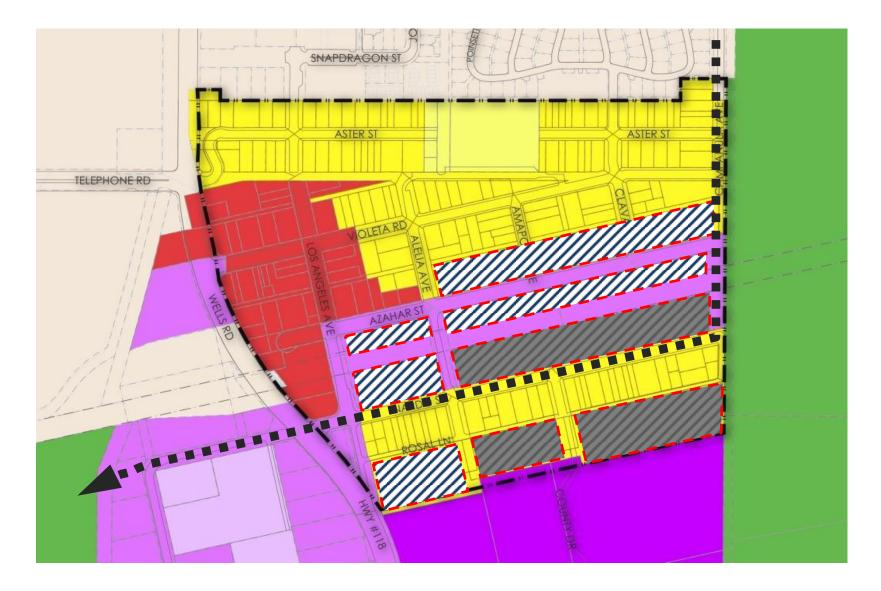
- 1. Add/improve gateways to Saticoy from Telephone Road, Wells Road and LA Avenue
- 2. Revitalize the Town Center with infill buildings, shared parking lots, new businesses, and streetscape improvements
- 3. Consider reducing size of the existing park in favor of new parks elsewhere in town
- 4. Consolidate public gathering spaces and community facilities in the center of town, between Violeta and Azahar and near the Town Center
- 5. Develop new commercial and housing at south gateway to LA Avenue
- 6. Extend Campanula across RR tracks to Nardo and reorganize industrial land in southeast corner of town to gain synergy with proposed new industrial to the south and provide "receiver sites" for industrial businesses that are in the Town Center now and may want to move

### CHARACTER AND USE ALTERNATIVES



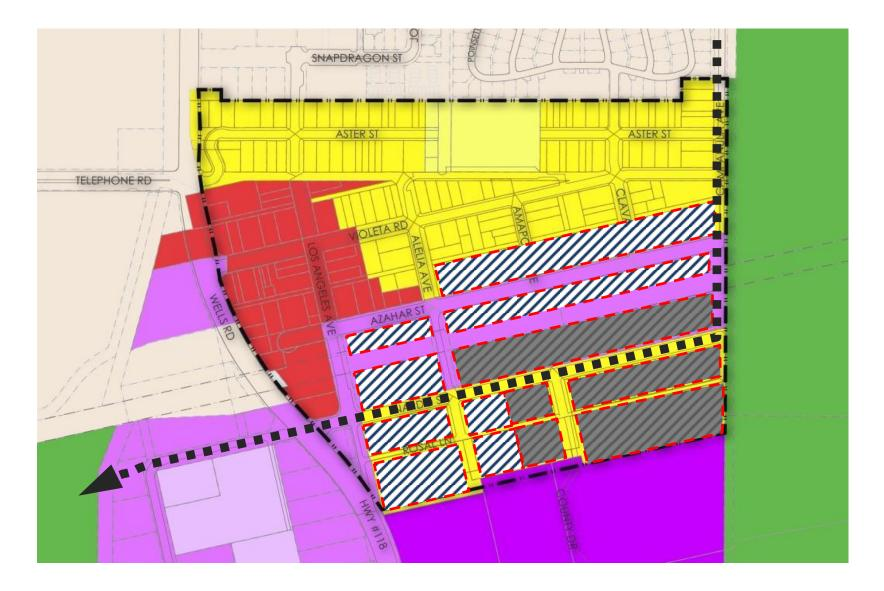
OLD TOWN SATICOY AREA PLAN Ventura County, CA | 23 August 2012

### CHARACTER AND USE ALTERNATIVES



OLD TOWN SATICOY AREA PLAN Ventura County, CA | 23 August 2012

### CHARACTER AND USE ALTERNATIVES



OLD TOWN SATICOY AREA PLAN Ventura County, CA | 23 August 2012

# POTENTIAL FUTURE ZONING



OLD TOWN SATICOY AREA PLAN Ventura County, CA | 23 August 2012

### AMAPOLA INDUSTRIAL EXPANSION



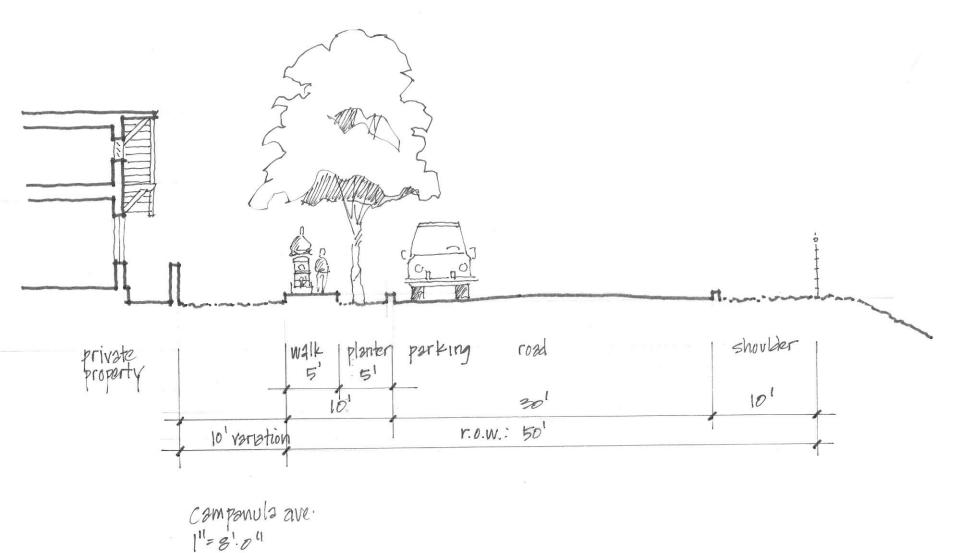
OLD TOWN SATICOY AREA PLAN Ventura County, CA | 23 August 2012

# INDUSTRIAL/OFFICE INFILL



#### OLD TOWN SATICOY AREA PLAN Ventura County, CA | 23 August 2012

### CROSS SECTION OF CAMPANULA STREET



OLD TOWN SATICOY AREA PLAN Ventura County, CA | 23 August 2012

### SARGENT TOWN PLANNING

### THE BASIC CPTED\* PRINCIPLES

(\* Crime Prevention Through Environmental Design)

- 1. Natural Surveillance. "Eyes on the street," unobstructed doors and windows, pedestrian-friendly streets, front porches, gathering and dining in public space.
- 2. Territorial Reinforcement. Clear delineation of public and private space, encourage residents' and businesses' sense of "territorial control."
- 3. Access control. Design treatments (sidewalks, building entrances, landscaping, neighborhood gateways) indicating where public access is encouraged or limited.
- 4. **Maintenance.** Façade improvement, blight reduction, home improvement, landscape maintenance, "broken window" principle.

\* No CPTED strategy can positively ensure a crime-free environment

OLD TOWN SATICOY AREA PLAN Ventura County, CA | 23 August 2012

# DESIGN AND PLANNING STRATEGIES

- Allow for clear sight lines
- Minimize concealed and isolated routes
- Avoid entrapment
- Reduce isolation
- Avoid the "fortress" mentality
- Promote land use mix
- Generate neighborhood activity
- Provide adequate lighting
- Create a sense of ownership through maintenance and management
- Provide signs and information





SARGENT TOWN PLANNING for Southern California Association of Governments

OLD TOWN SATICOY AREA PLAN Ventura County, CA | 23 August 2012

# RESOURCES

- National Crime Prevention Council (www.ncpc.org)
- Ventura County Sherriff's Department (www.vcsd.org)
- National Institute of Crime Prevention (<u>www.nicp.net</u>)
- Crime Prevention through Environmental Design, 2<sup>nd</sup> Edition (Timothy D. Crowe)
- Crime Prevention through Environmental Design Security Handbook, City of Oakland Police Department
- Precedents in other cities and counties, including:
  - Tucson, AZ
  - Oakland, CA
  - Baltimore County, MD
  - Durham County, NC
  - Lowell, MA
  - Tempe, AZ
  - Toronto
  - Virginia Beach, VA



# DISCUSSION QUESTIONS

- 1. Should we consider adding/improving gateways to Saticoy from Telephone Road, Wells Road and LA Avenue?
- 2. Is revitalizing the Town Center with infill buildings, shared parking lots, new businesses, and streetscape improvements a priority?
- 3. Do you want to consider reducing the size of the existing park if that could help fund new smaller parks elsewhere in town?
- 4. Is consolidate public gathering spaces and community facilities in the center of town an idea worth working for?
- 5. Are you in favor of new commercial and housing at south gateway to LA Avenue?
- 6. Should Campanula be extended across RR tracks to Nardo to divert through traffic off Azahar Street?
- 7. Do you favor reorganizing industrial land in southeast corner of town to gain synergy with proposed new industrial to the south and provide "receiver sites" for industrial businesses that may want to move out of the Town Center?

OLD TOWN SATICOY AREA PLAN Ventura County, CA | 23 August 2012

For additional information about the Old Town Saticoy Area Plan or additional opportunities to provide input, please contact:

> Shelley Sussman Ventura County Planning Division Planning Division 800 South Victoria Avenue, Ventura, CA 93009 Phone: 805.654.2493 E-mail: Shelley.Sussman@ventura.org

